00320-02000] Alere F25

A COMPARISON BETWEEN THE AWARDS OF THE COMPENSATION COURT THAT WERE INTENDED TO BE IMPLEMENTED AND THOSE THAT WERE IMPLEMENTED IN

**TARANAKI 1867-1885** 

## A report commissioned by the Waitangi Tribunal

Janine Ford November 1991

### CONTENTS

 $(\bigcap$ 

 $\mathcal{O}$ 

|     |   | Page       |
|-----|---|------------|
| 1.  | Introduction  | 1          |
| 2.  | The Compensation Court Awards Intended to be<br>Implemented   | 2          |
| 3.  | The Crown Grants Issued Under the New Zealand<br>Settlements Act 1863 and its Amendments  | 8          |
| 3.1 | An explanation of the listing of the Crown<br>grants issued under the NZ Settlements Act 1863<br>and its Amendments                     | 8          |
| 3.2 | Listing of Crown grants Issued to Maori Upon<br>Claim to the Compensation Court in Taranaki   | 10         |
| · . |   |            |
| 4.  | Analysis of Information   | 170        |
| 4.1 | Regional Distribution of the Crown grants   | 170        |
| 4.2 | Chronological Distribution of Crown grants  | 172        |
| 4.3 | Implementation of Individual Crown grants -<br>A Comparison between the Fox-Bell Commission<br>Schedule and the Listing of Crown grants | 174        |
| 5.  | Issues Arising  | 177        |
| 6.  | Sources Used and Research Methodology<br>Adopted  | 178        |
| 7.  | Bibliography  | <b>180</b> |
|     |   |            |

### ABBREVIATIONS USED:

•••

DOSLIDepartment of Land and Survey InformationRDBRaupatu Document Bank (Waitangi Tribunal)SDSurvey District

#### 1. <u>Introduction</u>

The New Zealand Settlements Act 1863 empowered the governor to take land from Maori who had rebelled against 'Her Majesty's authority'. The Act provided for the declaration of confiscated land "districts" from which the governor could take any land. Furthermore, the governor was empowered to set apart "eligible sites" within the districts for settlement for colonisation.

The Act also provided for compensation to be granted to all persons with a claim or interest in land taken under the Act except for some defined classes. To determine these claims, the Act allowed for the creation of Compensation Courts.

Accordingly, Compensation Courts sat in Taranaki 1866-1874 to hear and adjudicate claims to compensation by Maori for lands confiscated (see report by J Ford, <u>The Decisions and Awards of</u> <u>the Compensation Court in Taranaki</u>, July 1991 - report commissioned by the Waitangi Tribunal). The Court heard the claims to compensation in terms of the sites set apart for colonisation, that is, Oakura block, Waitara South block, Ngatiawa Coast block and Ngatiruanui Coast block. From its hearings, the Court made awards to successful Maori claimants.

The purpose of this report is to discover if the awards of the Compensation Court for the return of land to "loyal" Maori were in fact implemented through the issue of Crown grants. The search covers the years 1867-1885 (these are the years of the Crown grant registers).

Due to the restricted nature of the research, the report aims also to suggest useful areas for further research.

2. The Compensation Court Awards Intended to be Implemented

Settled out of Court;

From an investigation of the decisions and awards of the Compensation Court in Taranaki 1866-1874<sup>1</sup>, the following information on the awards of the Courts was available:

Block Name

#### Award Granted

Puketapu

reserves

1. Oakura

Settled out of Court; whole of remaining portion of land of Oakura block not already allotted to military settlers, including Government reserves, was offered to and accepted by Maori as full compensation

Awarded 6000 acres seaward of military

settlements of Huirangi and Mataitawa; 1000 acres reserved for returning rebels; awarded 100 acres of Waitara town belt and

2. Waitara South

. . . . . . . . .

 Ngatiawa Coast

Pukerangiora and Ngatirahiri Awarded 2000 acres seaward of above military settlements <u>Waitara Natives</u><sup>2</sup> Awarded 125 Waitara town sections, Huripapa village (3 acres), 500 acres of Waitara townbelt and reserves Settled out of Court, block divided into 7 subdivisions, A to G A: Pukearuhe 3,458 acres B: Titoki to Urenui 6,450 acres C: Urenui to Rau o Te Huia 3,450 acres D: Rau o Te Huia to Titirangi All that land owned by Ngatirahiri not used for military settlements E: Titirangi to Waitara 1,475 acres F: Land Between Waiongana & Manganui

rivers

10,000 acres

G: Land Between Manganui and Waitara

<sup>1</sup> see report J Ford <u>A Report Commissioned by the Waitangi</u> <u>Tribunal on the Decisions and Awards of the Compensation Court</u> <u>in Taranaki 1866-1874</u>, July 1991

<sup>2</sup> it is unclear which hapu/iwi were meant by the "Waitara Natives"

#### <u>rivers</u> 2,000 acres

4. Ngatiruanui coast (between Hangatahua and Kaupokonui rivers) Block divided into 4 subdivisions: <u>A: Hangatahua to Waiweranui</u> 1,625 acres <u>B: Waiweranui to Te Hoe</u> 1,250 acres <u>C: Te Hoe to Omuturangi</u> 8,275 acres <u>D: Omuturangi to Kaupokonui</u> 800 acres

5. Ngatiruanui coast (between Kaupokonui and Waitotara rivers) (a) claimants awarded total of 4,800 acres of open and available land (120 acres each), total of 11,200 acres of bush land (280 acres each)
(b) 79 absentee claimants awarded total of 395 acres of open and available land (5 acres each), total of 869 acres of bush land (11 acres each)

However, the delineation of the acres to be awarded to each claimant were not found in the Compensation Court records.

This information was found in the Reports of the Royal Commission appointed by His Excellency under "The confiscated lands inquiry and Maori prisoners trials act, 1879", together with Minutes of Proceedings and Evidence and Appendices known as the "Fox/Bell Commission" (see RDB Vol 30 pp 11592-11834). Appendix B No 4 to this report outlines the awards of the Compensation Court in terms of awardees and acres to be awarded.

This is ordered in the following way:

Divisions I-VI cover Ngatiawa coast block Division VII covers Oakura block and Waitara South block Divisions VIII-XI cover Ngatiruanui coast block (between Hangatahua and Kaupokonui rivers) Division XII covers Ngatiruanui coast block (between Kaupokonui and Waitotara rivers)

See following pages 5-8 for awards.

These awards, as outlined by the "Fox/Bell Commission", were used in this study to show the awards intended to be made to Maori by the Compensation Court and is used to compare the intended awards with the implemented awards through Crown grants (see part 4 of this report).

#### No. 4.

### AWARDS OF THE COMPENSATION COURT.

SITTINGS at New Plymouth, June to September, 1866, before Senior Judge Fenton, and Judges Rogan and Monro:-Sittings at Wanganui in December, 1866, before Judge Smith.

Sittings at New Plymouth, June, 1866 .- Cortificates signed by Judge Rogan.

Division I .-- Pukcaruhe : Waipingao to Titoki .-- Awards of Judge Rogan, 25th March, 1869.

|        | •                | 1                   |           | 1       | Acres.  |                      |
|--------|------------------|---------------------|-----------|---------|---------|----------------------|
| 1      | M                | Waimapuna           |           | •••     | 250     |                      |
| 2      | M<br>F<br>F<br>F | Mata Whareaupaki    | •••       | •••     | 250     | •                    |
| 2<br>3 | F                | Rabi Waka           |           |         | 250     |                      |
| 4      | F                | Mata Rua Ahuroa     |           | •••     | 250     |                      |
| 4<br>5 | F                | Pirihira Kokoti     | •••       | ;       |         | nd 1 acre, town lot. |
| G      | F                | i Miriama Tarewa    | •••       |         |         | nd 1 acre, town lot. |
| 7      | F                | Mata Rangiwhakawaia | •••       | •••     |         | nd 1 acre, town lot. |
| s      | F                | Hera Hinerae        |           | •       |         | nd 1 acre, town lot. |
| 9      | M                | Wi Weke             | <b></b> . |         |         | nd 1 acre, town lot. |
| 10     | M                | Wi Katipa           | ·         | •       |         | nd 1 acre, town lot. |
| 11     | i M              | Nopera              |           | ··· · · | 500, ar | nd 1 acre, town lot. |
| 12     | M                | · Hakaraia          |           | •••     | 500, ai | id 1 acre, town lot. |
|        | ł                |                     |           |         |         | <del></del> .        |
|        |                  | Total in Divisio    | n I.      | 3       | ,450    | 8 town acres.        |

()

Division II .- Titoki to Urenui.- Awards of Judge Rogan, 25th March, 1869.

|    |   |    | 1                 |         |         | Acres.   | •    | 1   |   | •                   |     | · -    | acres. |
|----|---|----|-------------------|---------|---------|----------|------|-----|---|---------------------|-----|--------|--------|
| 13 |   | F  | Heni Warenui      |         |         | . 50     | 32   |     | F | Ramari Ruatakato    |     |        | 100    |
| 14 | : | M  | . Kepa Whare      | •••     |         | . 100    | 33   | :   | F | Maraea              |     | !      | 100    |
| 15 | 1 | M  | Wi Weke           | ••••    |         | . 100    | 34   |     | F | Iriapeti Peke       |     | •••    | 100    |
| 16 | - | M  | . Rehera Hami     | <b></b> |         | 200      | 35 - | • • | F | Hariata Ngaraka     | ••• | '      | 300    |
| 17 |   | F  | Makareta Retimana |         |         | i 100 '  | 36   |     | F | Pirihiria Tiria     | ••• |        | 100    |
| 18 | - | 31 | Harawira Mokena   | •••     |         | 100      | 37   | :   | м | Raniera Repo        |     | !      | 50     |
| 19 | : | F  | Maraea            | •       | •••     | 100      | 38   | ·   | м | Teieti              | ••• | ··· ·  | 50     |
| 20 |   | М  | Kepa Ngapapa      | •••     |         | 500      | 39   |     | M | Hakaraia Ngatiki    |     | •••    | 200    |
| 21 |   | М  | Pamariki          |         | • • • • | . 500    | 40   |     | м | Henare Punaruku     | ••• | ••• `  | 200    |
| 22 |   | F  | Rahira Kaaro      |         |         | . \$ 500 | 41   | ·   | м | Mokena Huriwhenua   | ••• |        | 500    |
| 23 |   | F  | Mercaina          | •••     |         | 50       | 42   | ·   | M | Arimana Patea       | ••• | ;      | 200    |
| 24 |   | F  | Mereana Taupo     |         |         | . 50     | 43   |     | м | Tamati Kawhia       | ••• | · i    | 200    |
| 25 |   | F  | Harata            | •••     |         | .: 100   | 44   |     | M | Rawiri Pukere       | ••  | ·-• ,  | 500    |
| 26 |   | F  | Hariata Horomooga | •••     |         | . 300    | 45   |     | м | Hemara Waiou        | ••• | i      | 100    |
| 27 |   | M  | Inia Paihia       |         |         | 100      | 46   |     | М | Matiu Whangaroa     | •   | ···· : | 100    |
| 2S |   | м  | Eria Ngamuka      |         |         | 300      | 47   |     | М | Rutera te Whareahua | ••• |        | 200    |
| 29 |   | м  | Hami Puanu 🛛      | •••     |         |          |      |     |   |                     |     |        |        |
| 30 | · | М  | Wirihana Piro     |         |         |          |      |     |   | 1 Total in Division | II. | 16     | 5,450  |
| 31 |   | м  | Metapire          |         |         | . 50     |      |     |   | i                   |     | ۲      |        |

#### Division III .-- Urenui to Rau-o-te-Huia .-- Awards of Judge Rogan, 25th March, 1869.

| Acres. !   | Acres |
|--|-------|
| 4S ! M   Kepa Whare 50 . 75 F Peti Hakihaki          | 50    |
| 49 M Hoponaia 50 76 F Peti Hukinga                   | 50    |
| 50 M Himiona Tioki 50 77 F Rakapa                    | 50    |
| 51 F Ramari Kepa 100 78 F Orivia Maticha             | 100   |
| 52 M Te Rukatau 200 - 79 F Mihi Korama               | 50    |
| 53 F Ruhia Matene 50 80 F Roihi Hakibaki             | 50    |
| 54 M Wi Tamihana te Neke 50 81 M Ibaka te Kauri      | 50    |
| 55 M Honehira Terangihaemate 50, 82 M Paora te Kauri | 50    |
| 56 M Henare Mateur 100   83 M Heta te Kauri          | 50    |
| 57 F Amiria; 50 84 M Ihaka Tapubi                    | 109   |
| 58 F Meri Ri 50 85 M Pirika Rongoaka                 | 1 50  |
| 59 F Ria 50 86 M Pita Hongihongi                     | j 50  |
| 60 M Riwai te Ahu 100 57 M Epiha te Huhenga          | 50    |
| 61 M Kihirini Huriwhake 50 88 M Tipene Kokapu        | 50    |
| 62 M Matenga Rore 50 89 M Teieti Kotuku              | 50    |
| 63 F Mere Inia 100 90 M Teretiu Tamiaka              | 50    |
| 64 M Mangere 50 91 M Heremain                        | 100   |
| 65 M Karipa 50 92 M Karipa te Whetu                  | 50    |
| 66 F Ruruhira 50 93 M Matiaha Hakapu                 | 50    |
| 67 M Whangowhango 50 94 M Hone Pumipi                | 50    |
| 68 F Mina Porahu 50 · 95 M Kereopa te Wahana         | 50    |
| 69 F Hera Ngamoka 50 96 M Hoera                      | 50    |
| 70 F Erina 50 97 M Wite Arei                         | 200   |
| 71 F Mere Ngamoka 50 98 M Piri Kawau                 | 100   |
| 72 M Katene Hotene 50 99 M Te Matina                 | ; 200 |
| 73 F Hariata Ihaia 50                                | i     |
| 74 F Hani Karipu 50 Total in Division III.           | 3,450 |

5-G. 2.

G.— (Appendi:

 $\bigcirc$ 

# 11785

#### ...JRT-continued. •••

#### Division IV .- Rau-o-te-Huia to Titirangi .- Award of Judge Rogan, 25th March, 1869.

934. The Ngatirahiri Tribe. All the land owned by them not taken for the Military Settlement.

Division V.-Titirangi to Waitara.-Awards of Judge Rogau, 25th March, 1869.

|                     | -1        |  | •         | i    | Acres.]  | 1                 | -      | •                                     |           | Acres.    |
|---------------------|-----------|--|-----------|------|----------|-------------------|--------|---------------------------------------|-----------|-----------|
| 300                 | _ M 🔄     | Ihaia                                  |           |      | 75       | 177               | М      | Te Ura Kawa                           |           | 7         |
| 101                 | F         | Roibi                                  |           |      | • 2      | 178               | F      | Neta Ropoama                          |           | 10        |
| 102                 | M         | Himiona te Oke                         | •••       |      | 2        | 179               | F      | Rakera te Ringa                       |           | 5         |
| 103                 | м         | Pera Horopapa                          | ·         |      | 2        | 180               | F      | Mere Hikatu                           |           | 10        |
| 104                 | F         | Pirihera Tipene                        |           | [    | 10       | 181               | F      | Mercana Teira                         | ••• •••   | 5         |
| 105                 | F         | Makareta Retimana                      |           |      | 5        | 182               | F      | Pipi Teira                            | ••• •••   | 10        |
| 106                 | F         | Ramari Romi                            |           |      | 5        | 183               | F      | Hera Pumipi                           | ••• •••   | 5         |
| 107                 | M         | Epiha te Boko                          |           | [    | 5        | 181               | F<br>M | Roka Hoera                            | ••• •••   | 10        |
| 109                 | M<br>M    | Wi Piti te Rawhi<br>Ruihi Matena       | •••       | [    | 5        | 185               | F      | Karo Hotene                           | ••• •••   | 10        |
| 110                 | M         | Terangihaematu Honel                   | ···       |      | 10       | 186<br>187        | F      | Ani Karipa<br>Peti Puhe               |           | 10        |
| 111                 | M         | Heremaia Paora and H                   |           | n j  | 5        | 188               | F      | Maraina Kuratope                      | ••• •••   | 10        |
| 112                 | M         | Paranihi Tukoko                        | Jam Laor  |      | 40       | 189               | F      | Hana Mamae                            |           | 10        |
| 113                 | M         | Rawiri Rauponga                        |           |      | 10 :     | 190               | F      | Rakapa Tomu                           |           | 10        |
| 114                 | M         | Bemi Watene                            |           |      | 5 :      | 191               | F      | Hariata Ihaia                         |           | 10        |
| · 115               | M         | Watene Tanngatara                      |           |      | 5        | 192               | F      | Tarihera te Piki                      |           | 10        |
| 116                 | M         | Wi Kingi te Kaponga                    | •••       |      | 5 :      | 193               | F      | Rakapa Poi                            |           | 10        |
| 117                 | M         | Horima Peopeo                          |           |      | 5        | 194               | F      | Katene Hotene                         |           | 5         |
| 118                 | M         | Riwai te Ahu                           | ••••      |      | 5 :      | 195               | F      | Kataraina Hinerua                     |           | 20        |
| - 119 <sup>-1</sup> | M ~       | Unimona Tapapawai                      |           |      | 2        | 196               | F      | Ani Piti                              |           | 2         |
| 120                 | $M \ge 1$ | Karipa and Karepu te                   | Whetu     |      | 5 :      | 197               | М      | Te Wiera Warihi                       |           | 5         |
| 121                 | M.        | Pita Hongibongi                        |           |      | 5 1      | 195               | м      | Wi Wikitou                            |           | 5         |
| 122                 | M         | Wi te Arei                             |           |      | 5        | 199               | Г      | Rakapa Kaiure                         |           | 5         |
| 123                 | F         | Mata te Whareaupaki                    | •••       |      | 5 -      | 200               | M      | Apenero Kaiure                        |           | 5         |
| 124                 | M         | Piri Kawati                            | •••       |      | 15 1     | 201               | F      | Peti Tarihera                         | ••• •••   | 5         |
| 125                 | M         | Teretin Tamiaka                        |           |      | 5 ;      | 202               | м      | Wi Ari                                | ••• •••   | 5         |
| 126                 | F         | Roka te Uru                            | •••       |      | 20       | 203               | M      | Pene Ngara                            |           | 5         |
| .127                | F_        | Oriwia Matiaha                         |           |      | 2        | 204               | F      | Heni Tipene Warihi                    |           | 5         |
| 125                 | F         | Wikitoria te Wheorang                  | <u>zı</u> |      | 5        | 205               | M      | Kara Mikia                            | •••       | 5         |
| 129                 | F         | Mere Rangikataia                       | •••       |      | 5        | 206               | M      | Tipene Warihi                         | ••• •••   | 10        |
| 130                 | F         | Mata Rangiwakawaia                     |           |      | 5        | 207               | M      | Watarore                              | •••       | 10        |
| 131                 | M<br>M    | Te Kara Amotu                          |           |      | - 11     | 208               | F      | Makarito Teawhanga                    |           | 10<br>20  |
| 132                 | M         | Ngana Pene                             |           |      | 54<br>54 | $\frac{209}{210}$ | F<br>F | Makareto Hinewhona                    |           | 5         |
| 134                 | M         | Waari Tipene<br>Kereopa Tarewa         |           |      | 2        | 210               | M      | Peti Rangikaumatua<br>Wi Ruku te Tupe |           | 5         |
| 134                 |           | Matiaha Kapu                           |           |      | 2        | 212               | M      | Pita Maka te Raenana                  |           | 5         |
| 136                 | M :       | Rupuba                                 | •••       |      | 10       | 213               | F      | Kataraina Topoki                      |           | 5         |
| 137                 | M         | Retimana Taikehu                       | ····      |      | 60       | 214               | F      | Riria Rawiri                          |           | 5         |
| 135                 | M         | Holene Pukekaikaia                     |           |      | 60 1     | 215               | M      | Tersipepe Tikiri                      |           | 10        |
| 139                 | M         | Eruera Rauponga                        |           |      | 10       | 216               | M      | Apiae Wera                            |           | 5         |
| 140                 | M         | Tamati Raru                            | •••       |      | 10       | 217               | M.     | Ruka Weteriki                         |           | 5         |
| 141                 | M         | Herewini                               |           |      | 71       | 215               | M      | Wi Tamihana Katene                    |           | 5         |
| 142 1               | M         | Pumipi                                 |           | j    | 5 🕴      | 219               | F      | Maraea Katene                         |           | 5         |
| 143                 | M         | Hori Pumipi                            |           |      | 2 5      | <u>220</u>        | М      | Rawiri Lepa                           |           | 20        |
| 144                 | M         | Hori Kokako                            | ***       |      | <b>.</b> | 221               | M      | Matiaha Temiti                        |           | 10        |
| 145                 | M         | Hita Msana                             |           | · ]  | 5 🛔      | 292               | м      | Temira Teira                          |           | 10        |
| 146                 | M         | Ropoama Poua                           | •••       | }    | 10       | 223               | F      | Ravinia te Huia                       | ••••      | 10        |
| 147                 | M         | Watene Topu                            | •••       | ]    | 5        | 224               | F      | Renata Kauareia                       |           | 5         |
| 14S                 | F         | Rona Minarapa                          |           |      | 6 1      | 225               | M      | Neta Teira                            | ··· ···   | 5         |
| 149                 | M         | Rewiri Kainre                          | •••       |      | 40       | 226               | F      | Hariata Retimana                      | •••       | 10        |
| 150                 | M         | Ropoama Palukakariki                   | •••       | [    | 20       | 227               | M      | Epiha Tupeki                          | •••       | 10        |
| 151                 | M         | Matiu Ngahina                          |           | •••• | ti i     | 228               | M      | Hori Iaroa                            | ••• •••   | 5         |
| 152                 | M<br>M    | Retimana Anaru                         | •••       | •••  | 5        | 229               | M      | Karena Tewarangi                      | •••       | 5         |
| 153                 | M         | Hemi Pataka                            |           |      | 60       | 230               | M      | Huhana Hotene                         |           | 5         |
| 154<br>155          | M         | Tanisti Tiraurau<br>Wi Piti te Kaponga | •••       |      | 75<br>5  | 231               | M      | Raniera Piripi                        |           | 5<br>. 20 |
| 156                 | M         | Wi te Ahoaho                           |           |      |          | 232<br>233        | M<br>F | Hoera te Ngahuru<br>Sarah Brown       |           | . 20      |
| 157                 | M         | Te Teirz                               | •••       |      | 5<br>60  | 234               | M      | Charles Brown                         | •••       | 5         |
| 158                 | M         | Parete                                 | •••       | ···· | 5        | 235               | F      | Mary Brown                            | ···· ···  | 5         |
| 159                 | M         | Hematini Kirikumara                    |           |      | 10       | 236               | Ñ      | Ksro Teira                            |           | 5         |
| 160                 | M         | Rei Mapaba Wati                        |           |      | 10       | 237               | M      | Charles Wati                          | ···· ···  | 5         |
| 161                 | M         | Rai Apukena                            |           |      | 5        | 233               | M      | Newton Wati                           |           | 5         |
| 162                 | F         | Maraea Chadwick                        | •••       |      | 5        | 239               | F      | Ruruhira Piti                         |           | 2         |
| 163                 | M         | Piripi Tawa                            |           |      | 20       | 240               | Ñ      | Te Kihirini Huriwhenus                |           | 5         |
| 164                 | - 1       | Mata Rus Aburos and                    |           |      | 5        | 241               | м      | Mori Whatu                            |           | 10        |
| 165                 | M         | Riti Porikapa                          |           | -    | 5        | 242               | м      | Patumakariri                          | ••• •••   | 5         |
| 166                 | M         | Roposma te One                         | •••       |      | 20       | 243               | М      | Pene te Puhi                          |           | 10        |
| 197                 | М         | Eruera Rihiani                         | ···;      |      | 5        | 244               | М      | Matapare Pene Puhi                    | ••• : ••• | 5         |
| 16S                 | M         | Patara                                 |           |      | 5        | 245               | М      | Ilematini Rona                        |           | 5         |
| 169                 | M         | Rihiani Tawhonga                       | •••       |      | 5        | 246               | F      | Ramari Rona                           |           | 5         |
| 170                 | F         | Ria Matiu                              | •••       |      | 5        | 247               | F      | Mere Pohe                             |           | 10        |
| 171                 | M         | Kora Hiuewhona                         | •••       |      | 10       | 248               | M      | Paranihi Tiwhona                      | ••• •••   | 5         |
| 172                 | F         | Keita Taretu                           |           | •••  | 10       | 249               | M      | Havewira                              | ••• •••   | 5         |
| 173                 | M         | Romi Tipene                            | •••       |      | 5        |                   | M      | Reta te Uru                           | ••• •••   | 10        |
| 174                 | F         | Mere Hare                              | •••       |      | 5        | 251               | м      | Hone Pumipi                           |           | 10        |
| 175<br>176          | F<br>F    | Makaretu Pene                          | •••       |      |          |                   |        | Tratal in Dialita                     | τ         | 1 455     |
| 101                 | * 1       | Mere Tawa                              | •••       |      | 10 .     |                   |        | 1 Total in Division                   |           | 1,485     |

4

TAKCHA

.



# G.-2. (Appendix 13.)

1178

#### AWARDS OF COMPENSATION COURT-continued.

19

(

()

Ę

Division VI .- Waitara to Manganui.- Award of Judge Rogan, 25th March, 1869.

252 .- Pukerangiora Tribe, 2,000 acres.

Manganui to Waiongons .- Award of Judge Rogan, 25th March, 1869.

253 .- Puketapu Tribe, 10,000 acres.

Division VII .- Omata to Stoney River.

254 .-- To Robert Ngurongounte, Porika, and Komene. All the unappropriated land inland of the Military Settlement.

Division VIII .- Stoney River to Waiweranui. - Awards of Judge Rogan, 25th March, 1869.

|       | •            |  | •        |               |                 |         |            | · · · · · · · · · · · · · · · · · · ·  |                |
|-------|--------------|--|----------|---------------|-----------------|---------|------------|--|----------------|
| 1     |              |  |          | 1             | Acres.          |         |            | D. D. A. W.  | Acres.         |
| 255   | М            | Wi Matatoru                              | ····     |               | 25              | 268     | M          | Porikapa te Wareware   | 200            |
| 256   | F            | Riria te Rangoipuhia                     |          | [             | 50              | 269     | М          | Mohi Rahui   | 50             |
| 257   | м            | i Matena Tupoki                          | •••      | }             | 50 j            | 270     | М          | 'Komene Tupoki   |                |
| 258   | М            | Te Tuiti                                 |          |               | 25              | 271     | М          | . Ropata Ngarongomate  | 100            |
| 259   | M            | Hamuera te Punga                         |          |               | 25              | 272     | М          | Ware Kokoti  | 50             |
|       |              |  |          | •             | 25              | 273     | M          | Duling Takata  | 1 50           |
| 260 ; |              | , Tamati Kaweora                         | •••      |               |                 |         |            |  |                |
| 261   |              | Te Paea Kaweka                           | •••      |               | 25              | 274     | M          | Teira Pakeiti  | 100            |
| 262   | М            | 'Riti                                    |          |               | 50 i            | 275     | М          | Akanihi  | 50             |
| 263   | F            | Mere Repo                                |          | }             | 25              | 276     | M          | Tipene te Kokoti   | 100            |
| 264   | Ñ            | Hoera Patene                             |          |               | 200             | 277     | F          | , Hera Waikauri  | 25             |
|       |              |  |          |               | 50              | 278     | F          | The second se  |                |
| 265   | M            | · Tonia Tuawhenua                        | •••      |               |                 | -10     | *          | Kararaina rikia  | ···· · ····    |
| 266   | м            | Tamsti Ohua                              | •••      | · · · · · · ] | 25              |         |            |  |                |
| 267   | м            | <ul> <li>Neha te Rangikapuoho</li> </ul> | •••      | 1             | 50 1            | :       |            | Total in Division VIII.  | <u>;</u> 1,675 |
|       |              |  |          |               |                 |         |            |  |                |
|       |              |  |          | ~ ~           |                 | -       |            |  | -              |
|       |              | Division IXWaiwer                        | ranui to | Te H          | loe.—A          | merds o | f Judg     | e Rogan, 25th March, 1869.   |                |
| • .   |              | 1 2                                      |          |               | Acres.          | 1       |            | ;  | Acres.         |
|       | ~ ~          |  |          | 1             |                 | 259     | М          | Timone Wenibi  |                |
| 279   | $\mathbf{M}$ | Porikapa Tamaiti                         | •••      |               | 50 ·            |         |            | Tipene Warihi  | : 50           |
| 280   | F            | Rihia Petuba                             | •••      |               | 50 <sub>:</sub> | 290     | м          | Hori Wawaro  | 100            |
| 281   | F            | Oriwia Rua                               |          |               | 160 ·           | 291     | M          | Pera Paora   | 50             |
| 282   | м            | Rapana Tuirikawa                         | •••      | [             | 100 ;           | 232     | М          | Arakira Whakarau   | ! 50           |
| 283   | M            |  |          |               | 50              | 293     | М          | Tonia Tuawhenua  | 50             |
|       |              |  | •••      |               |                 | 291     | M          | Deathana Warmana   | 100            |
| 284   | M            | Tamati Peka                              | •••      |               | 100             |         |            |  |                |
| 285   | M            | Petuha Ruakuo                            | · • • •  | (             | 50              | 205     | M          | Mohi Rahui   | 50             |
| 286 ; | м            | Ilocia te Whakaruru                      |          |               | 100             | 296     | M          | Teira Pukeiti  | i 100          |
| 287 İ |              | Roka te Wawaro                           |          |               | 50              |         |            |  |                |
| 255 ! |              | Riria te Rongoipuhia                     |          | 1             | 50 ;            | i       |            | Total in Division IX.  | 1,250          |
| 205   | -            |  | •        |               | 4               |         |            | •  |                |
|       |              |  |          |               |                 |         |            |  |                |
|       |              | Division N Te Hoe                        | to Omi   | iturat        | ri-Av           | vards o | f Judge    | e Rogan, 25th March, 1869.   |                |
|       |              | D1.12102 22 20 200                       |          |               |                 |         |            |  |                |
| 1     |              |  |          | i             | Acres.          |         |            |  | Acres.         |
| 297   | F            | Maraca Tipuna                            |          |               | 200 '           | 345     | M          | Harahone   | 1 50           |
| 295   |              | Mercama Matuarei                         |          | 1             | 200             | 346     | M          | Ihaka te Kauri   | 50             |
| 293   |              | : Neta te Rangiwawai                     |          |               | 200             | 347     | 31         | Paratene Huriwhare   | 50             |
|       |              |  | •••      |               |                 |         | M          | 1 ** . ** 1  | 50             |
| 300   | М            | Unkarain Tangaika                        | •••      | !             |                 |         |            |  |                |
| 301   | M            | Himiona te Toko                          | •••      |               | 100             | 349     | M          | Kepa Huti  | 50             |
| 302   | M            | ; Wi kamokamo                            |          | {             | 50 <sup>i</sup> | 350     | F          | Riria Rangoipuhia  | 50             |
| 303   | M            | Hare Purumera                            |          |               | 50 i            | 351     | M          | Hamuera te Punga   | 200            |
| 304   | M            | Te Waka Hautipu                          |          |               | 50              | 352     | F          | Pera Paora   | 50             |
|       |              |  |          | i             | 50              | 353     | Ē.         | inc m  | 50             |
| 305   | м            | Ihakara Tangi te Hau                     | •-•      |               |                 |         |            |  |                |
| 306   | м            | Ihaka te Rou                             | •••      | ]             | 50              | 354     | M          | Hoera Patene   | 100            |
| 307 1 | M            | Roia Kaweora                             | •••      |               | 50              | 355     | м          | Tonia Tuawhenua  | 100            |
| 305   | м            | Ngaboro Teku                             | •••      |               | 50              | 356     | <b>M</b> . | Tamati Ohua  | 200            |
| 309   | M            | Pene Tunuwara                            |          |               | 50              | 357     | м          | Neba te Rangikapuoho   | 200            |
|       | M            |  |          | 1             | 50              | 358     | M          | Porikapa Temaiti   | 100            |
| 310   |              | Poharama Rukuwhai                        |          |               |                 | 359     | M          |  | 200            |
| 311   | М            | Heteraka Ria                             | •••      | (             | 50              |         |            | Porikapa te Wareware   |                |
| 312   | м            | Niko te Wehi                             | •••      | {             | 50              | 360     | M          | W. H. W. Carrington  | 1 100          |
| 313   | M            | Wite Arei                                |          |               | 50              | 361     | M          | Mohi Rahui   | 300            |
| 314   | м            | Hori Tamati Pipi                         | •••      |               | 100             | 362     | M          | Komene Tupoki  | 300            |
| 315   | M            | Wekepiri Ariari                          | •••      |               | 50              | 363     | M          | Ropata Ngarongomate  | 300            |
|       |              |  |          | ,             | 100             | 364     | F          |  | 1 50           |
| 316   | M            | Tubaugai                                 | •••      |               |                 | 365     | F          |  | 50             |
| 317   | M            | Kereuene                                 | ••••     | {             | 100             |         |            | Rona Matiu   |                |
| 315   | 31           | Herewine te Lauakaua                     | •••      | ···· j        | 100             | 366     | F          | Hamuera Tahana   | 50.            |
| 319   | M            | Paora Patarakini                         | •••      | }             | 100             | 367     | F          | Mata Tuhawaiki   | 50             |
| 320   | м            | Hemi Pataka                              |          | }             | 5G              | 368     | F          | Heni Inipounamu  | 25             |
| 321   | 31           | Kerepa Kamareira                         |          |               | 50              | 369     | F          | Ruhira Tuhoto  | 25             |
| 322   | ñ            | Uemi Puhatu                              |          |               | 50              | 370     | F          | Arakira Whakarau   | 25             |
| 323   | M            |  | •••      |               | 50              | 371     | F          | 10.1.11.11.1   |                |
|       |              | Wi Tuniwha                               |          |               | 50              | 372     | F          | 7717 - 7 - 1 1   | 1 0-           |
| 324   | M            | Kewetone Hakirahi                        | •••      |               |                 |         |            | 1.90   | 1 0-           |
| 325   | Л            | Ihaka te Manu                            | ••••     |               | 100             | 373     | F          | Maraea Kamareira   | 0-             |
| 326   | м            | Te Teira Manuka                          | •••      | ]             | 100             | 374     | F          | Makere Kerenene  | 25             |
| 327   | М            | Mohi Tara                                | •••      | ]             | 100             | 375     |            | Pipi Teira and Mere Teira  | 50             |
| 32S   | м            | Erai Neta Henere                         |          |               | 50              | 376     | F          | Mcre Kuhu  | 50             |
| 329   | M            | Meretini Ngawai                          |          |               | 50              | 377     | F          | Kataraina Kahuke   |                |
|       | M            |  | •••      |               | 50              | 378     | F          |  |                |
| 330   |              | Matena Pikiwata                          | •••      | •••           |                 |         |            | Ripeka Tapulii   | 50             |
| 331   | M            | Akanihi                                  | •••      |               | 50              | 379     | F          | Peti Temaipi   | 50             |
| 332   | м            | Huriwhare te Uruhaha                     | •••      | [             | 50              | 380     | F          | Mere Pataka  | 100            |
| 333   | м            | Matiu Wharematengi                       |          | ]             | 200             | 381     | F          | Riti Porikapa  | 100            |
| 334   | ñ            | Nga Pei Ngatata                          |          |               | 50              | 382     | F          | Hara Paolio  | 100            |
| 335   | 31           | Matiu te Wawai                           |          | 1             | 50              | 363     | F          | D 1 m 1  | 109            |
|       |              |  | •••      |               |                 |         |            |  | 800            |
| 336   | м            | Himiona te Maunga                        | •••      |               | 50              | 384     | F          | Rehara Apakura   | 000            |
| 337   | F            | Hana Haki                                |          |               | 100             | 3S5     | F          | Hera Kataka  | 200            |
| 335   | м            | Paora Ihimera                            |          | ]             | 50              | 386     | F          | Makareta Haroto  | 50             |
| 339   | M            | Te Poihi Mango                           |          |               | 200             | 357     | F          | Mere Taukirangi  | 1 100          |
| 340   | F            |  |          |               | 50              | 359     | F          | Makareta te Ahuroa   | 100            |
|       |              | Orivia Rua                               | •••      |               |                 |         | F          |  | 1 000          |
| 94- 7 | M            | Cru Takiora                              | •••      |               | 50              | 359     |            | Maraen Pohe  |                |
| 341   |              |  |          |               | 50              | 390     | F          | Peti Ngehe   | : 100          |
| 342   | м            | Wiremu Putu                              |          |               |                 |         |            | La construction de la constructi | •              |
|       |              | Wiremu Putu<br>Tamati Peka               | <br>     |               | 50              |         |            |  |                |
| 342   | м            |  |          |               |                 |         |            | Total in Division X.   | 5,275          |

G.-2. (Appendix B.)

# 11787

「「「「「「「」」」」、「「」」、「」」、「」、「」、「」、「」、「」、「」、」、「」、」、」、」、」、」、」、」、」、

AWARDS OF COMPENSATION COURT-continued.

20

Division XI .- Omuturangi to Kaupukunui .- Awards of Judge Rogan, 25th March, 1869.

#### Sittings at Wanganui, June, 1866 .- Certificates signed by Judge Smith.

Division XII.—Kaupukunui to Waitotara.—Awards of Judge Smith, 12th December, 1866, and following days; and Final Order, 18th March, 1874.

| 339       Hata Rio  |             |                       | FIDE    | Oruer, 10 | our pran | u, 10/4.                 |         |        |
|---|-------------|-----------------------|---------|-----------|----------|--------------------------|---------|--------|
| 400       Maka Taiapil  |             | i                     |         | Acres     | - [      | ł                        |         | Acres. |
| ioi       Paranean furmaluki  | 399         | Hata Rio              |         | . 400     | 460      | Ibikeira te Waikapoariki |         | 16     |
| 401       Paramena Turmahuki  | 400         | Maka Taiapiti         |         | . 400     | 461      | Hemi Kara                |         | 16     |
| 402       Reihens Terckuku       400       463       Tangipupu  | 401         |                       |         | . 400     | 462      | Harata Rimutahi          |         | 16     |
| 403       Treuti te Pewa  | 402         |                       |         | 1 400     | 463      | Rangipupu                |         | 16     |
| 405       Mohinghui   |             |                       |         | 1 400     | 464      |                          |         | 16     |
| 405       Mohi Rahui  |             | 777 1                 |         | 1 400     | 465      |                          |         | 16     |
| 400       Heteraka Ria  |             |                       |         |           |          |                          |         |        |
| 400       Enrin Tutere       400       470       Revi Horomona       16         410       Lemira Ronginga       400       471       Floremanni Haunui       16         411       Anairi te Auripo       400       472       Hinta te Poti       16         411       Hormara Rangawhenna       400       474       Kait Herniotata       16         413       Hermara Rangawhenna       400       474       Katera te Hini       16         414       Horomona Tutewhiwhia       400       476       Wiripo Ngatoa       16         416       Children of Rio       400       476       Wiripo Ngatoa       16         417       Inain te Hokoiti       400       476       Waita te Mata       16         416       Children of Rio       400       476       Kaita te Atata       16         418       Rawera Perangi       400       450       Rora Hawea       16         420       Koroneho te Ikaanaui       400       451       Ruiha te Pare       16         421       Hariata te Rapa       400       452       Naita te Pare       16         423       Matsi Hihina       400       452       Karara Fawhikera       16   |             |                       |         | 1 400     | 467      |                          |         |        |
| 400       Enrin Tutere       400       470       Revi Horomona       16         410       Lemira Ronginga       400       471       Floremanni Haunui       16         411       Anairi te Auripo       400       472       Hinta te Poti       16         411       Hormara Rangawhenna       400       474       Kait Herniotata       16         413       Hermara Rangawhenna       400       474       Katera te Hini       16         414       Horomona Tutewhiwhia       400       476       Wiripo Ngatoa       16         416       Children of Rio       400       476       Wiripo Ngatoa       16         417       Inain te Hokoiti       400       476       Waita te Mata       16         416       Children of Rio       400       476       Kaita te Atata       16         418       Rawera Perangi       400       450       Rora Hawea       16         420       Koroneho te Ikaanaui       400       451       Ruiha te Pare       16         421       Hariata te Rapa       400       452       Naita te Pare       16         423       Matsi Hihina       400       452       Karara Fawhikera       16   |             |                       |         | 100       | 468      |                          |         | 1 .    |
| 400       Enrin Tutere       400       470       Revi Horomona       16         410       Lemira Ronginga       400       471       Floremanni Haunui       16         411       Anairi te Auripo       400       472       Hinta te Poti       16         411       Hormara Rangawhenna       400       474       Kait Herniotata       16         413       Hermara Rangawhenna       400       474       Katera te Hini       16         414       Horomona Tutewhiwhia       400       476       Wiripo Ngatoa       16         416       Children of Rio       400       476       Wiripo Ngatoa       16         417       Inain te Hokoiti       400       476       Waita te Mata       16         416       Children of Rio       400       476       Kaita te Atata       16         418       Rawera Perangi       400       450       Rora Hawea       16         420       Koroneho te Ikaanaui       400       451       Ruiha te Pare       16         421       Hariata te Rapa       400       452       Naita te Pare       16         423       Matsi Hihina       400       452       Karara Fawhikera       16   |             |                       |         | 1 400     | 001      |                          |         | 1      |
| 410       Emira Ronginga       400       471       Powsparie Haunui       16         411       Anairite Auripo       400       472       Hirnia te Poti       16         411       Anairite Auripo       400       473       Hirnia te Horio       16         413       Hermare Rangewilcoux       400       474       Kinti Lemioata       16         413       Hermare Rangewilcoux       400       474       Katers te Hiri       16         414       Horomona Tutewhirwhin       400       475       Kuihi       16         416       Children of Kio       400       476       Katers at Haunui       16         416       Children of Kio       400       476       Kora Hawea       16         417       Promebo te Haamaui       400       480       Kora Hawea       16         418       Rwera Perangi       400       481       Kararaina Pukeroa       16         421       Hariata te Rapu       400       483       Erina Finhira       16         422       Raimspha Kapui       400       485       Kararaina Pukeroa       16         423       Mata Hihina       400       485       Harista Moribita       16   |             |                       |         | 1 100     |          |                          |         | 1      |
| 411       Ausiri te Aurijo       400       472       Himit te Poti       16         412       Wi Turoki       400       473       Rini Hemioata       16         413       Hemara Rangawhenua       400       474       Katera te Hiri       16         414       Horomona Tutewhiwhia       400       474       Katera te Hiri       16         415       Nakora te Manukarioi       400       476       Wiripo Ngatoa       16         416       Children of Rio       400       476       Kora Hawca       16         416       Rawera Perangi       400       478       Ruhis te Pare       16         419       Tin Tin Sahera       400       450       Kora Hawca       16         420       Koronebo te Ikaamaui       400       451       Children of Peina       16         421       Hariata te Rapu.       400       453       Kararaina Pukeroa       16         422       Raimapaha Kapui       400       454       Kingawai       16         423       Mata Hhina       400       454       Kararaina Pukeroa       16         423       Hari Makisterru       400       456       Ani Kagawai       16         425 </td <td></td> <td></td> <td></td> <td>1 460</td> <td>2</td> <td></td> <td></td> <td></td> |             |                       |         | 1 460     | 2        |                          |         |        |
| 412       Wi Turshi       400       473       Rim Hermioata       16         413       Hermara Rangawilenan       400       474       Katera te Hiri       16         414       Horomona Tutewhiwhi       400       475       Ruhi       16         415       Nakora te Manukarioi       400       476       Ruhara       16         415       Nakora te Manukarioi       400       477       Matin te Mata       16         416       Children of Rio       400       477       Matin te Mata       16         417       Ihini te Mata       16       477       Matin te Mata       16         417       Thini Pabewa       400       437       Ruhara te Ranga       16         418       Rawea       400       437       Kararaina Pukeroa       16         420       Koronelo te Ihaamaui       400       437       Kararaina Pukeroa       16         421       Hariata te Rapu       400       435       Kararaina Pukeroa       16         422       Raimapha Kapui       400       435       Hori Marei Pukeroa       16         422       Raimapha Kapui       400       435       Hori Marei Pukeroa       16         423<  |             |                       |         | - 1       | E        |                          |         | I      |
| 215       Nakora te Manukarioi  |             |                       | ••• •   | 1         | 412      |                          |         | (      |
| 215       Nakora te Manukarioi  |             |                       | ••• •   |           | 4/3      |                          | ••• ••• |        |
| 215       Nakora te Manukarioi  |             |                       | ••• •   |           | 474      |                          | ••• ••• |        |
| 111       1111       111       111  | 414         |                       |         |           | 475      |                          | ••• ••• |        |
| 111       1111       111       111  | 415         | Nakora te Manukarioi  | •••     |           | 476      |                          | ••• ••• | 16     |
| 419       Tini Pahewa       400       479       Rohia te Pare       16         419       Tini Pahewa       400       430       Rora Hawea       16         420       Koroneho te Ikaamaui       400       481       Children of Peina       16         421       Hariata te Rapu.       400       482       Watikini Mowhitu       16         422       Raimapaha Kapui       400       484       Erina Pichiras Pukeroa       16         423       Mata Hihina       400       484       Erina Pichira       16         423       Mata Hihina       400       485       Ani Hoha       16         424       Te Omaoma       400       485       Ani Hoha       16         424       Te Omaoma       400       486       Ripeka       16         427       Rahera ta Kou       400       487       Hori Ngawai       16         428       Horopapera Pakeke       400       449       Hori Kingi Paetahi       16         429       Herona Hirohara       400       491       Meti Kingi Paetahi       16         431       Marieta Mariao       400       493       Ropina Haungerge       16         433       Harieta Ma   | 416         | Children of Rio       |         | . 400     |          | Mstiu te Mata            |         | 16     |
| 418       Rawera Perangi  | 417         | Ihaia te Hokoiti      |         | . 400     | 478      | Rora Pona                |         | 16     |
| 410       Tini Pahera   | 418         |                       | **      | 1 100     | 479      | Ruhia te Pare            |         | 16     |
| 420       Koronebo te Iknamaui  |             |                       |         | 1 400     |          |                          |         |        |
| 421       Hariats te Rapu.  |             |                       |         | 1 400     |          |                          |         | • .    |
| 422       Raimspaha Kapui        400       453       Kararains Pukeroa        16         423       Mata Hihina         400       454       Erina Pirkinira        16         424       Te Omaoma         400       485       Ani Hoka        16         425       Rihari Mokaikereru         400       485       Ani Ngawai        16         426       Hera Tuawhenua         400       485       Mori Karei Paipai        16         427       Rahera te Kou         400       489       Hori Karana Tawhitorangi        16         428       Herona Hineillaar         400       491       Matei Karana Tawhitorangi        16         430       Karatea         400       492       Ripeka Kerei        16         433       Abi Teatea         400       493       Ropiha Haungenge        16         434       Harieta Marino         400       495       Hami  |             |                       |         |           |          |                          |         | 1 .    |
| 423       Mata Hihina   |             |                       |         | 1 400     |          |                          |         |        |
| 424       Te Omaoma         400       485       Ani Hoka        16         425       Rihari Mokaikereru        400       485       Ani Kayani        16         426       Hera Tuawhenua        400       487       Ani Ngawai        16         427       Rahera te Kou         400       489       Hori Kerel Papiai        16         423       Horopapera Pukeke        400       489       Reupena Tauvia        16         423       Horona Hineihar         400       491       Meti Kingi Patatahi        16         433       Mare Avataa         400       492       Ripeka Kerei        16         434       Harieta Mariao         400       493       Ropiha Haungenge        16         435       Harieta Mariao         400       492       Ripeka Kerei        16         436       Rahera Tiwai         400       493       Hori Ngapuka        16   |             |                       |         | 1 400     |          | 1 m + m + m +            |         |        |
| 425       Rihari Moksikereru        400       486       Ripeka         16         426       Hera Tuawhenua        400       485       Hori Kerei Paipai        16         427       Rahera te Kou        400       485       Hori Kerei Paipai        16         423       Horopapera Pakeke        400       489       Reupena Tawhitorangi        16         420       Herona Hineilaara        400       491       Meti Kingi Paetahi        16         430       Karo Hinebau        400       492       Ripeka Kerei        16         433       Ani Teatea        400       493       Ropiha Haungenge        16         433       Harieta Mariao        400       495       Hariata Tangihiaroa        16         433       Harieta Mariao        400       495       Hariata Tangihiaroa        16         434       Harieta Mariao        400       499       Meora Matau        16         435       Hoin Rauma   |             | m 0                   |         | 400       |          |                          |         | 1 .    |
| 426       Hera Tuawhenua        400       457       Ani Ngawai         16         427       Rahera te Kou         400       458       Hori Kerei Paipai        16         428       Horopapera Pakeke        400       459       Reupena Tauria        16         429       Herona Hineihara         400       459       Kawana Tawhitorangi        16         430       Karo Hinehau         400       491       Meti Kingi Patshi        16         431       Mere Awatea         400       492       Ropiba Haungenge        16         433       Ani Teatea         400       493       Ropiba Haungenge        16         433       Harieta Mariao         400       495       Hamiona te Rangiteki        16         433       Hori Kautana         400       498       Mere te Matau        16         434       Hariata Satene         16       500       A   |             |                       |         | 1 400     | 12       |                          |         |        |
| 420       Herona Hinelaar        400       490       Meti Kingi Paetahi        16         430       Karo Hinehau        400       492       Ripeka Kerei        16         431       Mere Hotene Terawaitu        400       492       Ripeka Kerei        16         432       Mari Teatea         400       493       Ropiba Haungenge        16         433       Mari Teatea         400       493       Hori Ngapuka        16         433       Harieta Mariao         400       493       Hamiona te Rangiteki        16         433       Harieta Mariao         400       493       Mere te Matau        16         434       Harieta Mariao         400       493       Mere te Matau        16         435       Hori Ruatuna          16       501       Eruana Tomoaka        16         439       Horima ta angitata         16       504       Pango      <   |             |                       |         |           | 400      |                          |         | 1 .    |
| 420       Herona Hinelaar        400       490       Meti Kingi Paetahi        16         430       Karo Hinehau        400       492       Ripeka Kerei        16         431       Mere Hotene Terawaitu        400       492       Ripeka Kerei        16         432       Mari Teatea         400       493       Ropiba Haungenge        16         433       Mari Teatea         400       493       Hori Ngapuka        16         433       Harieta Mariao         400       493       Hamiona te Rangiteki        16         433       Harieta Mariao         400       493       Mere te Matau        16         434       Harieta Mariao         400       493       Mere te Matau        16         435       Hori Ruatuna          16       501       Eruana Tomoaka        16         439       Horima ta angitata         16       504       Pango      <   |             |                       |         | 400       | 407      | Hani Lani Painai         |         | -      |
| 420       Herona Hinelaar        400       490       Meti Kingi Paetahi        16         430       Karo Hinehau        400       492       Ripeka Kerei        16         431       Mere Hotene Terawaitu        400       492       Ripeka Kerei        16         432       Mari Teatea         400       493       Ropiba Haungenge        16         433       Mari Teatea         400       493       Hori Ngapuka        16         433       Harieta Mariao         400       493       Hamiona te Rangiteki        16         433       Harieta Mariao         400       493       Mere te Matau        16         434       Harieta Mariao         400       493       Mere te Matau        16         435       Hori Ruatuna          16       501       Eruana Tomoaka        16         439       Horima ta angitata         16       504       Pango      <   |             |                       |         |           | 450      |                          |         |        |
| 420       Herona Hinelaar        400       490       Meti Kingi Paetahi        16         430       Karo Hinehau        400       492       Ripeka Kerei        16         431       Mere Hotene Terawaitu        400       492       Ripeka Kerei        16         432       Mari Teatea         400       493       Ropiba Haungenge        16         433       Mari Teatea         400       493       Hori Ngapuka        16         433       Harieta Mariao         400       493       Hamiona te Rangiteki        16         433       Harieta Mariao         400       493       Mere te Matau        16         434       Harieta Mariao         400       493       Mere te Matau        16         435       Hori Ruatuna          16       501       Eruana Tomoaka        16         430       Horima ta angitata         16       504       Pango      <   |             |                       | ••• •   |           | 459      |                          | ••• ••• |        |
| 431       Mere Awatea        400       492       Ripeka Kerei         16         432       Mere Hotene Terswaitu        400       493       Ropiba Haungenge        16         433       Aui Teatea         400       494       Hori Ngapuka        16         433       Harieta Mariao         400       495       Harinona te Rangiteki        16         435       Ihaia te Horopitau         400       496       Hariata Tangihiaroa        16         436       Rahera Tiwai         400       497       Reihana Kavekairangi        16         437       Ruia Reckaipuke         400       498       Mere te Matau        16         438       Horima Katene         16       500       Auita Pikia        16         440       Harisota         16       503       Rahera Paori        16         440       Moin Nuimatua         16       504       Pango <td></td> <td></td> <td></td> <td></td> <td>490</td> <td></td> <td>••• •••</td> <td></td>   |             |                       |         |           | 490      |                          | ••• ••• |        |
| 432       Mere Hotene Terswaitu        400       433       Ropiha Haungenge         16         433       Aui Teatea         400       494       Hori Ngapuka         16         434       Harieta Mariao         400       495       Hamiona te Rangiteki         16         435       Ibaia te Horopitau         400       495       Hariata Tangihiaroa        16         436       Rahera Tiwai         400       497       Reihana Kawekairangi        16         437       Ruia Rerekaipuke         400       498       Mere te Matau        16         439       Horima Katene         16       500       Auita Pikia        16         443       Hariota Hiroti         16       502       Mihipera Rukuha        16         441       Harieta Saparangi         16       503       Rahera Paori        16         442       Mohi Nuimatua   |             |                       | ••• •   | -         |          |                          | ••••    |        |
| 433       Aui Teatea        400       f       494       Hori Ngapuka         16         434       Harieta Mariao         400       495       Hamiona te Rangiteki        16         435       Ihaia te Horopitau         400       496       Hariata Tangihiaroa        16         436       Rahera Tivai         400       497       Reihana Kawekairangi        16         437       Ruia Rerekaipuke         400       498       Mere te Matau        16         438       Hori Rustuna         16       500       Auita Pikia        16         440       Hariota Hiroti         16       501       Fruna Tomoaka        16         440       Holi Nuimatua         16       503       Rahera Paori        16         441       Hare te Opa         16       503       Rahera Paori        16         441       Hare te Marangiatua         16  |             |                       |         | · •       |          |                          |         |        |
| 434       Harieta Mariao         400       495       Hamiona te Rangiteki         16         435       Ibaia te Horopitau         400       496       Hariata Tangihiaroa        16         436       Rahera Tiwai         400       497       Reihana Kawekairangi        16         437       Ruia Rerekaipuke         400       498       Mere te Matau        16         439       Horima Katene         16       500       Auita Pikia        16         440       Hamiona Hiroti         16       501       Erunas Tomoaka        16         441       Hare te Opa         16       502       Mihipera Rukuha        16         443       Wirape Takarangiatua         16       504       Pango        16         444       Iahia Apaparangi         16       505       Rahera Paori        16         443       Wirape Takarangiata <td< td=""><td></td><td>Mere Hotene Terswaitu</td><td></td><td></td><td></td><td></td><td>••• •••</td><td>1 .</td></td<>   |             | Mere Hotene Terswaitu |         |           |          |                          | ••• ••• | 1 .    |
| 434       Harieta Mariao         400       495       Hamiona te Rangiteki         16         435       Ibaia te Horopitau         400       495       Hamiona te Rangiteki        16         436       Rahera Tiwai         400       497       Reihana Kawekairangi        16         437       Ruia Rerekaipuke         400       498       Mere te Matau        16         438       Hori Ruatuna         400       499       Paora Mete        16         439       Horima Katene         16       500       Auita Pikia        16         440       Hamiona Hiroti         16       501       Eruna Tomoaka        16         441       Harie ta Opa         16       503       Rahera Paori        16         442       Mohi Nuimatua         16       503       Rahera Paori        16         443       Wirape Takarangiataa         1  | 433         | Ani Teatea            |         | . 400     |          | Hori Ngapuka             |         | 16 ·   |
| 436       Rahera Tiwai         400       497       Reihana Kawekairangi        16         437       Ruia Rerckaipuke         400       498       Mere te Matau        16         438       Horima Katene         400       499       Paora Mete         16         439       Horima Katene          16       500       Auita Pikia         16         440       Hare te Opa         16       501       Errana Tomoaka        16         441       Hare te Opa         16       502       Mibipera Rukuba        16         442       Mohi Nuimatua         16       503       Rahera Paori        16         443       Wirape Takarangiatua         16       503       Haira Rukau        16         444       Ibipera Rangitatai         16       505       Hari Waea        16         445       Pere Tamati  | 434         | Harieta Mariao        |         | . 400     | 495      |                          |         | 16     |
| 437       Ruia Rerekaipuke        400       498       Mere te Matau         16         438       Hori Ruatuna         400       499       Paora Mete         16         439       Horima Katene          16       500       Auita Pikia         16         440       Hamiona Hiroti         16       500       Auita Pikia         16         441       Hare te Opa         16       502       Mibipera Rukuha        16         443       Wirare Takarangiatua         16       503       Rahera Paori        16         443       Wirare Takarangiatua         16       505       Hiria Rukau         16         444       Iabia Apaparangi         16       505       Haron         16         443       Wiriwiki te Whakaoru         16       507       Rora Mete Kingi          16 <td>435</td> <td>Ihaia te Horopitau</td> <td>• •</td> <td>. 400</td> <td>496</td> <td>Hariata Tangihiaroa</td> <td></td> <td>16</td>  | 435         | Ihaia te Horopitau    | • •     | . 400     | 496      | Hariata Tangihiaroa      |         | 16     |
| 437       Ruia Rerckaipuke        400       498       Mere te Matau         16         438       Hori Ruatuna         400       499       Paora Mete         16         439       Horima Katene          16       500       Auita Pikia         16         440       Hamiona Hiroti          16       501       Eruana Tomoaka        16         441       Hare te Opa         16       503       Rahera Paori        16         442       Mohi Nuimatua         16       503       Rahera Paori        16         443       Wirape Takarangiatua         16       505       Hiria Rukau        16         444       Iabia Apaparangi         16       505       Ani Waea        16         443       Wikiriwbi te Whakaoru        16       507       Rora Mete Kingi         16         4444       Henerete Uruhina </td <td>436</td> <td>Rahera Tiwai</td> <td></td> <td>. 400</td> <td>497</td> <td>Reihana Kawekairangi</td> <td></td> <td>16</td>  | 436         | Rahera Tiwai          |         | . 400     | 497      | Reihana Kawekairangi     |         | 16     |
| 438       Hori Ruatuna         400       499       Paora Mete         16         439       Horima Katene         16       500       Auita Pikia        16         440       Hamiona Hiroti         16       500       Auita Pikia        16         441       Hare te Opa         16       502       Mihipera Rukuha        16         442       Mohi Nuimatua         16       503       Rahera Paori        16         443       Wirape Takarangiatua         16       503       Rahera Paori        16         443       Wiriwiki te Whakaoru        16       505       Hiria Rukau         16         445       Wikiriwib te Whakaoru        16       506       Ani Waea        16         446       Ibipera Rangitatai         16       509       Poni te Rangitupacanui        16         447       Henerete Uruhina         16       509   | 437         |                       |         | . 400     | 498      | Mere te Matau            | ••• ••• | 16     |
| 439       Horima Katene        16       500       Auita Pikia        16         440       Hamiona Hiroti         16       501       Erunna Tomoaka        16         441       Hare te Opa         16       501       Erunna Tomoaka        16         442       Mohi Nuimatua         16       502       Rahera Paori        16         443       Wirape Takarangiatua        16       504       Pango        16         443       Wikiriwbi te Whakaoru        16       505       Hiria Rukau        16         444       Ishis Apaparangi        16       505       Harago        16         444       Ishis Apaparangi        16       505       Harago        16         444       Ishis Apaparangi        16       506       Ani Waea         16         445       Wikiriwbi te Whakaoru        16       509       Poni te Rangitupacanui        16 </td <td></td> <td></td> <td></td> <td>1 400</td> <td>493</td> <td>Paora Mete</td> <td></td> <td>16</td>  |             |                       |         | 1 400     | 493      | Paora Mete               |         | 16     |
| 440       Hamiona Hiroti        16       501       Eruana Tomoaka        16         441       Hare te Opa         16       502       Mihipera Rukuba        16         442       Mohi Nuimatua         16       502       Mihipera Rukuba        16         443       Wirape Takarangiatua         16       504       Pango        16         444       Iahis Apaparangi         16       505       Hiria Rukau        16         445       Wikiriwhi te Whakaoru        16       505       Ani Waea        16         446       Ihipera Rangitatai         16       507       Rora Mete Kingi        16         447       Henerete Uruhina         16       509       Harioni te Makawe        16         448       Pere Tamati         16       509       Harioni te Makawe        16         449       Ahipane Marangai         16       510       Wi Arei   |             |                       |         |           |          | Auita Pikia              |         | 16     |
| 441       Hare te Opa         16       502       Mibipera Rukuba        16         442       Mohi Nuimatua         16       503       Rahera Paori        16         443       Wirape Takarangiatua         16       503       Rahera Paori        16         444       Iahia Apaparangi         16       505       Hiria Rukau        16         445       Wikiriwbi te Whakaoru        16       506       Ani Waea        16         446       Ibipera Rangitatai         16       507       Rora Mete Kingi        16         447       Henerete Uruhina         16       509       Poni te Rangitupacanui        16         443       Pere Tamati         16       509       Poni te Rangitupacanui        16         443       Pere Tamati         16       510       Wi Arei        16         443       Abipane Marangai         16       511       Hariata T  |             |                       |         | 1 76      | 11       |                          |         |        |
| 442       Mohi Nuimatua        16       503       Rahera Paori        16         443       Wirape Takarangiatua        16       504       Pango        16         444       Iahia Apaparangi        16       505       Hiria Rukau        16         444       Iahia Apaparangi        16       505       Hiria Rukau        16         444       Iahia Apaparangi        16       505       Hiria Rukau        16         445       Wikiriwhi te Whakaoru        16       506       Ani Waea        16         446       Ibipera Rangitatai        16       507       Rora Mete Kingi        16         447       Henerete Uruhina        16       509       Poni te Rangitupacanui       16         443       Pere Tamati         16       509       Poni te Rangitupacanui       16         443       Herat te Manurua        16       510       Wi Arei        16         450       Heta te Manurua   |             |                       |         | 1 10      | C        |                          |         |        |
| 443       Wirape Takarangiatua        16       504       Pango         16         444       Iahis Apaparangi         16       505       Hiria Rukau         16         445       Wikirwbi te Whakaoru        16       506       Ani Waea         16         446       Ibipera Rangitatai         16       507       Rora Mete Kingi         16         447       Henerete Uruhina         16       508       Haromi te Makawe        16         443       Pere Tamati         16       509       Poni te Rangitupacanui        16         443       Heta te Manurus         16       510       Wi Arei        16         449       Abipane Marangai         16       510       Wi Arei        16         450       Heta te Manurus         16       511       Hariata Taukawe         16         451       Hakarais te Poho        <  |             |                       |         | 10        |          |                          |         |        |
| 444       Ishia Apaparangi        16       505       Hiria Rukau        16         445       Wikiriwhi te Whakaoru        16       505       Ani Waea        16         445       Wikiriwhi te Whakaoru        16       506       Ani Waea        16         446       Ihipera Rangitatai        16       507       Rora Mete Kingi        16         447       Henerete Uruhina         16       509       Poni te Rangitupacanui        16         449       Ahipane Marangai         16       509       Poni te Rangitupacanui        16         449       Ahipane Marangai         16       510       Wi Arei        16         450       Heta te Manurua         16       511       Hariata Taukawe        16         451       Hakarais te Poho         16       513       Maraea Hira        16         453       Te Keene         16       514       Ripeka Hone  |             |                       |         | 1 16      |          |                          |         |        |
| 445       Wikiriwbi te Whakaoru       16       506       Ani Waea       16       16         446       Ibipera Rangitatai       16       507       Rora Mete Kingi       16       16         447       Henerete Uruhina       16       507       Rora Mete Kingi       16       16         447       Henerete Uruhina       16       509       Poni te Makawe       16       16         448       Pere Tamati        16       509       Poni te Rangitupacanui       16         449       Abipane Marangai        16       509       Poni te Rangitupacanui       16         450       Heta te Manurua        16       510       Wi Arei       16         451       Hakarais te Poho        16       512       Ramaribi Taukawe       16         452       Arapera        16       512       Ramaribi Taukari       16         453       Te Keene        16       514       Ripeka Hone       16         454       Henrie Teretiu        16       515       Raima Rae        16         455       Huri   |             |                       |         | 1 10      | 11       | (                        |         |        |
| 450       Heta te Manurua        16       511       Hariata Taukawe        16         451       Hakarais te Poho         16       512       Ramarihi Taukari        16         452       Arapera         16       513       Maraea Hira        16         453       Te Keene         16       514       Ripeka Hone        16         454       Henare Pumipi        16       515       Raima Rae        16         455       Hurita Kewahoro        16       516       Riheta Paihi        16         456       Tare Teretiu         16       517       Wikitora Raurewa        16         457       Harinota         16       518       Teretiu (afterwards added)        16         458       Arona Poutini         16       518       Teretiu (afterwards added)        16  |             |                       |         | 1 30      |          |                          |         |        |
| 450       Heta te Manurua        16       511       Hariata Taukawe        16         451       Hakarais te Poho         16       512       Ramarihi Taukari        16         452       Arapera         16       513       Maraea Hira        16         453       Te Keene         16       514       Ripeka Hone        16         454       Henare Pumipi        16       515       Raima Rae        16         455       Hurita Kewahoro        16       516       Riheta Paihi        16         456       Tare Teretiu         16       517       Wikitora Raurewa        16         457       Harinota         16       518       Teretiu (afterwards added)        16         458       Arona Poutini         16       518       Teretiu (afterwards added)        16  |             |                       | ••••    |           | 1: 000   |                          |         | I .    |
| 450       Heta te Manurua        16       511       Hariata Taukawe        16         451       Hakarais te Poho         16       512       Ramarihi Taukari        16         452       Arapera         16       513       Maraea Hira        16         453       Te Keene         16       514       Ripeka Hone        16         454       Henare Pumipi        16       515       Raima Rae        16         455       Hurita Kewahoro        16       516       Riheta Paihi        16         456       Tare Teretiu         16       517       Wikitora Raurewa        16         457       Harinota         16       518       Teretiu (afterwards added)        16         458       Arona Poutini         16       518       Teretiu (afterwards added)        16  |             |                       | ••• •   |           | 507      |                          |         | 2      |
| 450       Heta te Manurua        16       511       Hariata Taukawe        16         451       Hakarais te Poho         16       512       Ramarihi Taukari        16         452       Arapera         16       513       Maraea Hira        16         453       Te Keene         16       514       Ripeka Hone        16         454       Henare Pumipi        16       515       Raima Rae        16         455       Hurita Kewahoro        16       516       Riheta Paihi        16         456       Tare Teretiu         16       517       Wikitora Raurewa        16         457       Harinota         16       518       Teretiu (afterwards added)        16         458       Arona Poutini         16       518       Teretiu (afterwards added)        16  |             |                       | ••• •   |           | 508      |                          |         |        |
| 450       Heta te Manurua        16       511       Hariata Taukawe        16         451       Hakarais te Poho         16       512       Ramarihi Taukari        16         452       Arapera         16       513       Maraea Hira        16         453       Te Keene         16       514       Ripeka Hone        16         454       Henare Pumipi        16       515       Raima Rae        16         455       Hurita Kewahoro        16       516       Riheta Paihi        16         456       Tare Teretiu         16       517       Wikitora Raurewa        16         457       Harinota         16       518       Teretiu (afterwards added)        16         458       Arona Poutini         16       518       Teretiu (afterwards added)        16  |             |                       |         | 1         | 509      |                          |         |        |
| 451       Hakarais te Poho         16       512       Ramarihi Taukari        16         452       Arapera         16       513       Maraea Hira        16         453       Te Keene         16       513       Maraea Hira        16         453       Te Keene         16       514       Ripeka Hone        16         454       Ilcuare Pumipi         16       515       Raima Rae        16         455       Hurita Kewaboro        16       515       Riheta Paihi        16         456       Tare Teretiu         16       517       Wikitora Raurewa        16         457       Harirota         16       518       Teretiu (afterwards added)        16         458       Arona Poutini         16         16  | <b>4</b> 49 | Abipane Marangai      |         |           | 510      |                          | ••• ••• |        |
| 452       Arapera         16       513       Maraea Hira        16         453       Te Keene         16       514       Ripeka Hone        16         454       Heure Pumipi         16       515       Raina Rae        16         454       Hurita Kewaboro         16       515       Raina Rae        16         455       Hurita Kewaboro         16       517       Riheta Paihi        16         456       Tare Teretiu         16       517       Wikitora Raurewa        16         457       Harirota         16       518       Teretiu (afterwards added)        16         458       Arona Poutini         16         16   | 450         | Heta te Manurua       |         | .   16    |          |                          | ••• ••• | 16     |
| 453       Te Keene         16       514       Ripeka Hone         16         454       Ilcuare Pumipi         16       515       Raina Rae         16         455       Hurita Kewaboro         16       515       Raina Rae         16         456       Tare Teretiu         16       517       Wikitora Raurewa        16         457       Harirota         16       518       Teretiu (afterwards added)        16         458       Arona Poutini         16       518       Teretiu (afterwards added)        16   | 451         | Hakaraia te Poho      |         | . 16      | 512      | Ramarihi Taukari         |         | 16     |
| 453       Te Keene         16       514       Ripeka Hone         16         454       Ilenare Pumipi         16       515       Raima Rae        16         455       Hurita Kewaboro         16       515       Raima Rae        16         456       Tare Teretiu         16       517       Wikitora Raurewa        16         457       Harirota         16       518       Teretiu (afterwards added)        16         458       Arona Poutini         16       518       Teretiu (afterwards added)        16   | 452         | Arapera               | ••• . • | . 16      | 513      | Maraea Hira              |         | 16     |
| 454       IIcuare Pumipi        16       515       Raima Rae        16         455       Hurita Kewahoro        16       516       Riheta Paihi        16         455       Tare Teretiu        16       516       Riheta Paihi        16         456       Tare Teretiu        16       517       Wikitora Raurewa        16         457       Harirota        16       518       Teretiu (afterwards added)        16         458       Arona Poutini         16       16        16   | 453         | ·                     |         | 1 10      | 514      | Ripeka Hone              |         | 16     |
| 455       Hurita Kewaboro        16       516       Riheta Paihi        16         456       Tare Teretiu        16       517       Wikitora Raurewa        16         457       Harirota        1       16       518       Teretiu (afterwards added)        16         458       Arona Poutini        16       16       16        16  |             |                       |         | 1 16      |          | In' n                    |         | f      |
| 456       Tare Teretiu        16       517       Wikitora Raurewa        16         457       Harirota        16       518       Teretiu (afterwards added)        16         458       Arona Poutini        16       16        16  |             |                       |         | 10        |          |                          |         |        |
| 457       Harirota        1       16       518       Teretiu (afterwards added)        16         458       Arona Poutini        16       518       Teretiu (afterwards added)        16  |             |                       |         | 1 20      | 517      |                          |         |        |
| 458 Arona Poutini 16  |             |                       |         | 1 30      | 6        |                          |         |        |
|   |             |                       |         | 1 10      | 1        |                          | ~,      |        |
|   |             |                       |         | · · ·     |          | Total in Division        | XII     | 17 280 |
|   |             | I T CHALL THEOLORY    |         |           | a        | ,                        |         | 1      |

#### 3. <u>The Crown Grants Issued to Maori Under the New Zealand</u> <u>Settlements Act 1863 and its Amendments</u>

The following is a listing of all the known Crown grants that were issued to Maori under the New Zealand Settlements Act 1863 and its amendments. They were found in the Registers of Crown Grants, Taranaki. These registers are held at DOSLI, Wellington (Heaphy House) and are copies of the original registers held at Land and Deeds, New Plymouth.

The listing has been sorted by all the regions appearing on the grants. The regional descriptions on the grants were often inconsistent, eg sometimes the survey district and the district were noted while other times only the district was noted.

The following listing shows all regional descriptions that appear on the Crown grants:

#### A. DISTRICT

Page

| 1.   | Okato district                      | • | 10   |
|------|-------------------------------------|---|------|
| 2.   | Patea district                      | • | 16   |
| . 3. | Waitara district, Raleigh-East town | • | 17   |
| 4.   | Waitara district, Raleigh-West town | • | . 31 |
| 5.   | Waitara-East district               | • | 63   |
| 6.   | Waitara-West district               | • | 77   |

#### B. <u>SURVEY DISTRICT</u>

| 7.  | Cape SD                            | •    | •    | 103 |
|-----|------------------------------------|------|------|-----|
| 8.  | Cape SD, Oakura district           | •    | •    | 105 |
| 9.  | Carlyle SD, Patea district .       | •    | •    | 115 |
| 10. | Hawera SD                          | •    | •    | 118 |
| 11. |                                    | •    |      |     |
| 12. | Huiroa SD                          |      |      |     |
| 13. | Opaku SD, Patea district           | •    | •    | 122 |
| 14. | Opunake SD                         | •    | •    | 124 |
| 15. | Paritutu SD, Huirangi district     | •    | •    | 125 |
| 16. | Paritutu SD, Huirangi town-belt    | •    | •    | 126 |
| 17. | Paritutu SD, Waitara-West district | •    | •    | 127 |
| 18. | Waitara SD, Huirangi district .    | •    | 128  |     |
| 19. | Waitara SD, Tikorangi district     | •    | • .  | 130 |
| 20. | Waitara SD, Waitara-West district  | •    | •    | 131 |
| 21. | Paritutu-Waitara SDs, Waitara-West | dist | cict | 137 |
|     |                                    |      |      |     |
| C.  | TOWN                               |      |      |     |
|     |                                    |      |      |     |

| 22. | Ahuahu town | • | • | • | • | • | • | 138 |
|-----|-------------|---|---|---|---|---|---|-----|
| 23. | Koru town . | • | • | • | • | • | • | 146 |
| 24. | Oakura town | • | • | • | • | • | • | 149 |
| 25. | Okato town  | • | • | • | • | • | • | 156 |

D. TOWN-BELT

| 26. |  |
|-----|--|
|     | Ahuahu town-belt   |
|     | lphabetical listing of the grantees is also available but<br>included in this report.  |
|     | Crown grant provided the same type of information. This uded:  |
| 1.  | <u>dosli ref</u><br>the source of the grant was noted (register, volume,   |
| 2.  | page)<br><u>grant no</u><br>the number allocated to the Crown grant  |
| 3.  | <u>block name</u><br>the name/description given to the block of land that was<br>Crown granted   |
| 4.  | region<br>the region in which the land was granted - this could be<br>district, survey district, town or town-belt or a<br>combination of any of these   |
| 5.  | <u>authorising act</u><br>the act which authorised the issuance of the Crown grant   |
| 6.  | <u>grantee/s</u><br>the Maori person/s to whom the land was being Crown<br>granted   |
|     | in some cases, the grant was issued to a number of grantees, who were granted the land as "tenants in common" - this is noted  |
| 7.  | <u>acres granted</u><br>the number of acres/roods/perches of land granted  |
| 8.  | <pre>date<br/>The date of the issuance of the grant<br/>in some cases, the Crown grant was ante-vested - for<br/>these Crown grants, both the date of issuance (identifie<br/>by "issued") and the date that the grant was to take<br/>effect (identified by "effective) were noted</pre>  |
| 9.  | <u>index no</u><br>The numbering system given to the registers of grants by<br>the Lands Dept who dealt with the Crown grants at the<br>time of their issuance   |
| 10. | <u>remarks</u><br>This includes a comment on where the granted land was<br>situated, usually noting street names, rivers, streams of<br>the sea coast  |
|     | also includes inalienable provisions written on the Crow<br>grant - in some cases this inalienable restriction has<br>been removed by an Order in Council. These orders are<br>noted and the place where they may be found. This<br>usually refers to a Lands Department file or a Justice<br>Department file, depending on the year the inalienable<br>restriction was removed. |

 $\bigcirc$ 

ଜନ୍ମ

 $\bigcirc$ 

#### 1. OKATO DISTRICT

2

3

dosli ref: Crown grant register Taranaki T 10 p 65 grant no: 1651 rural allotment 111 block name: Okato District region: authorising act: New Zealand Settlements Act 1863 & New Zealand Settlement Amendment and Continuance Act 1865 grantee/s: Porikapa Tamaiti 51:0:0, excepting and reserving the acres granted: Southern road of the clear width of 100 links through the said allotment - 1:0:0 acre date: 29 June 1866 (effective) and 30 May 1872 (issued) native plan no: index no: 2027 situated on Kaihihi Rd remarks: Crown grant register Taranaki T 10 p 78 dosli ref: grant no: 1664 block name: rural allotment 126 Okato District region: authorising act: New Zealand Settlements Act 1863 & New Zealand Settlement Amendment and Continuance Act 1865 grantee/s: Hone Wharekaura 103:0:0, excepting and reserving the acres granted: Southern road of the clear width of 100 links through the said allotment - 3:0:0 acres 29 June 1866 (effective) and 30 May 1872 date: (issued) native plan no: index no: 2039 remarks: situated on the Katikara River dosli ref: Crown grant register Taranaki T 10 p 73 grant no: 1659 block name: rural allotment 122 region: Okato District authorising act: New Zealand Settlements Act 1863 & New Zealand Settlement Amendment and Continuance Act 1865 grantee/s: Maraea acres granted: 50:3:10, excepting and reserving the Southern road of the clear width of 100 links through the said allotment - 0:3:10 acre date: 29 June 1866 (effective) and 30 May 1872 (issued) native plan no: index no: 2034

situated on Perth Rd remarks: Crown grant register Taranaki T 10 p 74 dosli ref: grant no: 1660 block name: rural allotment 123 Okato District region: New Zealand Settlements Act 1863 & New authorising act: Zealand Settlement Amendment and Continuance Act 1865 grantee/s: Kerenene acres granted: 51:3:20, excepting and reserving the Southern road of the clear width of 100 links through the said allotment - 1:3:20 acre 29 June 1866 (effective) and 30 May 1872 date: (issued) native plan no: index no: 2035 remarks: situated on Leith Rd dosli ref: Crown grant register Taranaki T 10 p 67 grant no: 1653 block name: rural allotment 114 Okato District region: New Zealand Settlements Act 1863 & New authorising act: Zealand Settlement Amendment and Continuance Act 1865 grantee/s: Tipene Unuku acres granted: 102:0:0, excepting and reserving the Southern road of the clear width of 100 links through the said allotment - 2:0:0 acres 29 June 1866 (effective) and 30 May 1872 date: (issued) native plan no: index no: 2029 remarks: situated on Hampton Rd Crown grant register Taranaki T 10 p 66 dosli ref: grant no: 1652 rural allotment 112, rural allotment 113 block name: region: Okato District New Zealand Settlements Act 1863 & New authorising act: Zealand Settlement Amendment and Continuance Act 1865 grantee/s: Porikapa acres granted: 371:0:0, excepting and reserving the Southern road of the clear width of 100 links through the same allotment - 8:0:0 and 136:0:0 29 June 1866 (effective) and 30 May 1872 date:

(issued)

native plan no:

4

5

6

| index no:<br>remarks: | 2028<br>both allotments situated on Hampton Rd   |
|-----------------------|--|
| dosli ref:            | Crown grant register Taranaki T 10 p 64  |
| grant no:             | 1650   |
| block name:           | rural allotment 110  |
| region:               | Okato District   |
| authorising act:      | New Zealand Settlements Act 1863 & New<br>Zealand Settlement Amendment and<br>Continuance Act 1865                                   |
| grantee/s:            | Komene   |
| acres granted:        | 305:2:0, excepting and reserving the<br>Southern road of the clear width of 100<br>links through the said allotment - 5:2:0<br>acres |
| date:                 | 29 June 1866 (effective) and 30 May 1872<br>(issued)   |
| native plan no:       |  |
| index no:             | 2026   |
| remarks:              | situated on Kaihihi Rd   |
| dosli ref:            | Crown grant register Taranaki T 10 p 63  |
| grant no:             | 1649   |
| block name:           | rural allotment 109  |
| region:               | Okato District   |
| authorising act:      | New Zealand Settlements Act 1863 & New   |
| <b></b>               | Zealand Settlement Amendment and<br>Continuance Act 1865   |
| grantee/s:            | Wiremu te Aowhakahuru (of Waitara,<br>Taranaki)  |
| acres granted:        | 101:1:8, excepting and reserving the<br>Southern road of the clear width of 100<br>links through the allotment - 1:1:8 acre          |
| date:                 | 29 June 1866 (effective) 30 May 1872<br>(issued)   |
| native plan no:       |  |
| index no:             | 2025   |
| remarks:              | situated on Hangatahua River   |
| dosli ref:            | Crown grant register Taranaki T 10 p 77  |
| grant no:             | 1663   |
| block name:           | rural allotment 127  |
| region:               | Okato District   |
| authorising act:      | New Zealand Settlements Act 1863 & New<br>Zealand Settlement Amendment and<br>Continuance Act 1865                                   |
| grantee/s:            | Hoera Patene   |
| acres granted:        | 104:0:0, excepting and reserving the   |
|                       | Southern road of the clear width of 100  |
|                       | links through the said allotment - 4:0:0   |
|                       | acres  |
| date:                 | 29 June 1866 (effective) and 30 May 1872 (issued)  |
|                       |  |

12

 $\bigcirc$ 

09990

 $\langle \rangle$ 

native plan no: 2038 index no: remarks: situated on Hangatahua River . 10 dosli ref: Crown grant register Taranaki T 10 p 76 grant no: 1662 rural allotment 125 block name: Okato District region: New Zealand Settlements Act 1863 & New authorising act: Zealand Settlement Amendment and Continuance Act 1865 grantee/s: Ropata Ngarongomate acres granted: 100:0:0 date: 29 June 1866 (effective) and 30 May 1872 (issued) native plan no: 1 index no: 2037 remarks: situated on Leith Rd and Katikara River Crown grant register Taranaki T 10 p 71 11 dosli ref: grant no: 1657 block name: rural allotment 118 Okato District region: New Zealand Settlements Act 1863 & New authorising act: Zealand Settlement Amendment and Continuance Act 1865 Matiu Puka grantee/s: acres granted: 50:0:0 date: 29 June 1866 (effective) and 30 May 1872 (issued) native plan no: index no: 2032 situated on Perth Rd remarks: 12 Crown grant register Taranaki T 10 p 69 dosli ref: grant no: 1655 rural allotment 116 block name: Okato District region: New Zealand Settlements Act 1863 & New authorising act: Zealand Settlement Amendment and Continuance Act 1865 Hira Tamaiti grantee/s: 100:3:20, excepting and reserving the acres granted: Southern road of the clear width of 100 links through the said allotment - 0:3:20 acre date: 29 June 1866 (effective) and 30 May 1872 (issued) native plan no: index no: 2031 remarks: situated on Perth Rd

13 dosli ref: Crown grant register Taranaki T 10 p 75 grant no: 1661 block name: rural allotment 124 Okato District region: ..... authorising act: New Zealand Settlements Act 1863 & New Zealand Settlement Amendment and Continuance Act 1865 grantee/s: Tamati Peka 52:2:0, excepting and reserving the acres granted: Southern road of the clear width of 100 links through the said allotment - 2:2:0 acres 29 June 1866 (effective) and 30 May 1872 date: (issued) native plan no: index no: 2036 remarks: situated on Leith Rd Crown grant register Taranaki T 10 p 70 14 dosli ref: grant no: 1656 rural allotment 117 block name: Okato District region: New Zealand Settlements Act 1863 & New authorising act: Zealand Settlement Amendment and Continuance Act 1865 Ruhira Tuhoto grantee/s: acres granted: 100:0:0 29 June 1866 (effective) and 30 May 1872 date: (issued) native plan no: 2031A index no: remarks: situated on Perth Rd 15 dosli ref: Crown grant register Taranaki T 10 p 72 grant no: 1658 rural allotment 121 block name: Okato District region: New Zealand Settlements Act 1863 & New authorising act: Zealand Settlement Amendment and Continuance Act 1865 Tonia grantee/s: acres granted: 100:0:0 date: 29 June 1866 (effective) and 30 May 1872 (issued) native plan no: 2033 index no: situated between Perth Rd and Leith Rd remarks: 16 Crown grant register Taranaki T 10 p 68 dosli ref: grant no: 1654 rural allotment 115 block name: Okato District region: New Zealand Settlements Act 1863 & New authorising act:

grantee/s: acres granted:

date:

( )

Zealand Settlement Amendment and Continuance Act 1865 Harita Watino 102:2:0, excepting and reserving the Southern road of the clear width of 100 links through the said allotment - 2:2:0 acres 29 June 1866 (effective) and 30 May 1872 (issued)

native plan no: index no: remarks:

2 -

# 2030

·. .

#### 2. PATEA DISTRICT

, i.

17

18

dosli ref: Crown grant register Taranaki T 12 p 9 grant no: 2095 block name: section 572 Patea District region: New Zealand Settlements Act 1863 New authorising act: Zealand Settlement Amendment and Continuance Act 1865 Nikorima Te Wehi (of Waikonaiti, Otago) grantee/s: acres granted: 280:1:28 date: 12 December 1866 (effective) and 11 November 1874 (issued) native plan no: 2480 index no: remarks: · ... Crown grant register Taranaki T 12 p 74 dosli ref: grant no: 2160 block name: section 562 Patea District region: authorising act: New Zealand Settlements Act 1863 & New Zealand Settlement Amendment and Continuance Act 1865 grantee/s: Kahera Tihama 98:3:28 acres granted: 2 September 1873 (effective) and 2 March date: 1876 (issued) native plan no: index no: 2538 remarks:

#### WAITARA DISTRICT RALEIGH-EAST TOWN

19

Crown grant register Taranaki T 10 p 193 dosli ref: grant no: 1779 block name: town allotment 11, block 8 Raleigh-East town, Waitara District region: authorising act: New Zealand Settlements Act 1863 & New Zealand Settlement Amendment and Continuance Act 1865 grantee/s: Hematini Ihaia acres granted: 0:1:0 date: 16 September 1867 (effective) and 15 July 1872 (issued) native plan no: index no: 2152 remarks: situated on corner of Jackson and Leslie Sts 5 dosli ref: Crown grant register Taranaki T 10 p 209 grant no: 1795 block name: town allotment 3, block 27 Raleigh-East town, Waitara District region: authorising act: New Zealand Settlements Act 1863 & New Zealand Settlement Amendment and Continuance Act 1865 grantee/s: Te Retiu acres granted: 0:1:1 date: 16 September 1867 (effective) and 24 July 1872 (issued) native plan no: index no: 2168 remarks: situated on East Quay dosli ref: Crown grant register Taranaki T 10 p 195 grant no: 1781 block name: town allotment 1, block 9 region: Raleigh-East town, Waitara District authorising act: New Zealand Settlements Act 1863 & New Zealand Settlement Amendment and Continuance Act 1865 grantee/s: Kataraina 0:1:0 acres granted: 16 September 1876 (effective) and 15 July date: 1872 (issued) native plan no: index no: 2154 remarks: situated on corner of Atkinson and Seymour Sts

22

dosli ref:Crown grant register Taranaki T 10 p 196grant no:1782block name:town allotment 4, block 9

20

region: Raleigh-East town, Waitara District authorising act: New Zealand Settlements Act 1863 & New Zealand Settlement Amendment and Continuance Act 1865 grantee/s: Wi Piti Kaponga acres granted: 0:1:0 date: 16 September 1867 (effective) and 15 July 1872 (issued) native plan no: index no: 2155 remarks: situated on Mouatt St 23 dosli ref: Crown grant register Taranaki T 10 p 181 grant no: 1767 block name: town allotment 3, block 3 Raleigh-East town, Waitara District region: authorising act: New Zealand Settlements Act 1863 & New Zealand Settlement Amendment and Continuance Act 1865 Hori Kokako grantee/s: 0:1:0 acres granted: 16 September 1867 (effective) and 15 July date: 1872 (issued) native plan no: index no: 2140 situated on Seymour St remarks: Crown grant register Taranaki T 10 p 204 24 dosli ref: grant no: 1790 block name: town allotment 2, block 20 Raleigh-East town, Waitara District region: New Zealand Settlements Act 1863 & New authorising act: Zealand Settlement Amendment and Continuance Act 1865 grantee/s: Maraina acres granted: 0:1:0 date: 16 September 1867 (effective) and 24 July 1872 (issued) native plan no: index no: 2163 remarks: situated on corner of Gold and Seymour Sts 25 Crown grant register Taranaki T 10 p 185 dosli\_ref: grant no: 1771 block name: town allotment 7, block 3 region: Raleigh-East town, Waitara District New Zealand Settlements Act 1863 & New authorising act: Zealand Settlement Amendment and Continuance Act 1865 grantee/s: Rawiri Rauponga acres granted: 0:1:0 16 September 1867 (effective) and 15 July date: 1872 (issued)

native plan no: 2144 index no: remarks: situated on corner of Seymour and Atkinson Sts 26 dosli ref: Crown grant register Taranaki T 10 p 186 grant no: 1772 block name: town allotment 8, block 3 region: Raleigh-East town, Waitara District authorising act: New Zealand Settlements Act 1863 & New Zealand Settlement Amendment and Continuance Act 1865 grantee/s: Tamati Tiraurau acres granted: 0:1:0 16 September 1867 (effective) and 15 July date: 1872 (issued) native plan no: index no: 2145 situated on corner of Atkinson and Mouatt remarks: Sts 27 Crown grant register Taranaki T 10 p 175 dosli ref: grant no: 1761 block name: town allotment 5, block 2 region: Raleigh-East town, Waitara District New Zealand Settlements Act 1863 & New authorising act: Zealand Settlement Amendment and Continuance Act 1865 grantee/s: Rupuha 0:1:0 acres granted: date: 16 September 1867 (effective) and 15 July 1872 (issued) native plan no: 2134 index no: situated on Leslie St remarks: 28 dosli ref: Crown grant register Taranaki T 10 p 176 grant no: 1762 town allotment 6, block 2 block name: Raleigh-East town, Waitara District region: authorising act: New Zealand Settlements Act 1863 & New Zealand Settlement Amendment and Continuance Act 1865 Mata Rangiwhakawaia grantee/s: acres granted: 0:1:0 date: 16 September 1867 (effective) and 15 July 1872 (issued) native plan no: index no: 2135 remarks: situated on Seymour St

29 dosli ref:

Crown grant register Taranaki T 10 p 192

| )                      | grant no:<br>block name:<br>region:<br>authorising act:<br>grantee/s: | 1778<br>town allotment 10, block 8<br>Raleigh-East town, Waitara District<br>New Zealand Settlements Act 1863 & New<br>Zealand Settlement Amendment and<br>Continuance Act 1865<br>Taraipene                               |
|------------------------|---|--|
|                        | acres granted:<br>date:   | 0:1:0<br>16 September 1867 (effective) and 15 July<br>1872 (issued)  |
|                        | <pre>native plan no:<br/>index no:<br/>remarks:</pre>                 | 2151<br>situated on Seymour St   |
| <b>30</b> <sup>·</sup> | <pre>dosli ref: grant no: block name: region: authorising act:</pre>  | Crown grant register Taranaki T 10 p 203<br>1789<br>town allotment 1, block 20<br>Raleigh-East town, Waitara District<br>New Zealand Settlements Act 1863 & New<br>Zealand Settlement Amendment and                        |
|                        | grantee/s:<br>acres granted:<br>date:                                 | Continuance Act 1865<br>Honehira<br>0:1:0<br>16 September 1867 (effective) and 24 July<br>1872 (issued)  |
| )                      | native plan no:<br>index no:<br>remarks:                              | 2162<br>situated on corner of Gold and Leslie Sts  |
| 31                     | dosli ref:<br>grant no:<br>block name:<br>region:<br>authorising act: | Crown grant register Taranaki T 10 p 180<br>1766<br>town allotment 2, block 3<br>Raleigh-East town, Waitara District<br>New Zealand Settlements Act 1863 & New<br>Zealand Settlement Amendment and<br>Continuance Act 1865 |
|                        | grantee/s:<br>acres granted:<br>date:                                 | Hana Mamae<br>0:1:0<br>16 September 1867 (effective) and 15 July<br>1872 (issued)  |
|                        | <pre>native plan no:<br/>index no:<br/>remarks:</pre>                 | 2139<br>situated on corner of Waihi Rd and Mouatt<br>St  |
| 32                     | dosli ref:<br>grant no:<br>block name:                                | Crown grant register Taranaki T 10 p 202<br>1788<br>town allotment 12, block 15  |
| )                      | region:<br>authorising act:   | Raleigh-East town, Waitara District<br>New Zealand Settlements Act 1863 & New<br>Zealand Settlement Amendment and<br>Continuance Act 1865  |
|                        | grantee/s:  | Ropoama  |

 $\bigcirc$ 

acres granted: 0:1:0 16 September 1867 (effective) and 24 July date: 1872 (issued) native plan no: index no: 2161 remarks: situated on corner of Gold and Mouatt Sts 33 dosli ref: Crown grant register Taranaki T 10 p 179 1765 grant no: town allotment 1, block 3 block name: Raleigh-East town, Waitara District region: authorising act: New Zealand Settlements Act 1863 & New Zealand Settlement Amendment and Continuance Act 1865 Harawira grantee/s: 0:1:0 acres granted: date: 16 September 1867 (effective) and 15 July ..... 1872 (issued) native plan no: 2138 index no: remarks: situated on corner of Waihi Rd and Seymour St 34 dosli ref: Crown grant register Taranaki T 10 p 191 grant no: 1777 town allotment 9, block 8 block name: Raleigh-East town, Waitara District region: New Zealand Settlements Act 1863 & New authorising act: Zealand Settlement Amendment and Continuance Act 1865 grantee/s: Kihirini 0:1:0 acres granted: 16 September 1867 (effective) and 15 July date: 1872 (issued) native plan no: index no: 2150 remarks: situated on Leslie St 35 Crown grant register Taranaki T 10 p 189 dosli ref: grant no: 1775 town allotment 3, block 7 block name: Raleigh-East town, Waitara District region: New Zealand Settlements Act 1863 & New authorising act: Zealand Settlement Amendment and Continuance Act 1865 Paranihi Tukoko grantee/s: 0:0:39 acres granted: 16 September 1867 (effective) and 15 July date: 1872 (issued) native plan no: 2148 index no: remarks: situated on East Quay

36 dosli ref: Crown grant register Taranaki T 10 p 198 grant no: 1784 block name: town allotment 8, block 15 region: Raleigh-East town, Waitara District authorising act: New Zealand Settlements Act 1863 & New Zealand Settlement Amendment and Continuance Act 1865 grantee/s: Keita 0:1:0 acres granted: date: 16 September 1867 (effective) and 15 July 1872 (issued) native plan no: index no: 2157 situated on Mouatt St remarks: dosli ref: Crown grant register Taranaki T 10 p 190 grant no: 1776 block name: town allotment 4, block 7 Raleigh-East town, Waitara District region: authorising act: New Zealand Settlements Act 1863 & New Zealand Settlement Amendment and Continuance Act 1865 Katene grantee/s: acres granted: 0:1:0 date: 16 September 1867 (effective) and 15 July 1872 (issued) native plan no: index no: 2149 remarks: situated on Leslie St 38 Crown grant register Taranaki T 10 p 208 dosli ref: grant no: 1794 block name: town allotment 2, block 27 Raleigh-East town, Waitara District region: New Zealand Settlements Act 1863 & New authorising act: Zealand Settlement Amendment and Continuance Act 1865 Tipene Warihi grantee/s: acres granted: 0:1:0 16 September 1867 (effective) and 24 July date: 1872 (issued) native plan no: index no: 2167 remarks: situated on corner of High St East and Leslie St 39 Crown grant register Taranaki T 10 p 194 dosli ref: grant no: 1780 block name: town allotment 12, block 8 Raleigh-East town, Waitara District region: authorising act: New Zealand Settlements Act 1863 & New Zealand Settlement Amendment and Continuance Act 1865

grantee/s: Hariata acres granted: 0:1:0 date: 16 September 1867 (effective) and 15 July 1872 (issued) native plan no: index no: 2153 remarks: situated on corner of Jackson and Seymour Sts 40 dosli ref: Crown grant register Taranaki T 10 p 188 grant no: 1774 block name: town allotment 2, block 7 region: Raleigh-East town, Waitara District authorising act: New Zealand Settlements Act 1863 & New Zealand Settlement Amendment and Continuance Act 1865 grantee/s: Wi te Arei acres granted: 0:1:0 16 September 1867 (effective) and 15 July date: 1 1872 (issued) native plan no: 2147 index no: remarks: situated on corner of Atkinson and Leslie Sts dosli ref: Crown grant register Taranaki T 10 p 206 grant no: 1792 town allotment 4, block 20 block name: Raleigh-East town, Waitara District region: authorising act: New Zealand Settlements Act 1863 & New Zealand Settlement Amendment and Continuance Act 1865 grantee/s: Waari Tipene acres granted: 0:1:0 date: 16 September 1867 (effective) and 24 July 1872 (issued) native plan no: index no: 2165 remarks: situated on Seymour St 42 dosli ref: Crown grant register Taranaki T 10 p 177 grant no: 1763 block name: town allotment 7, block 2 Raleigh-East town, Waitara District region: New Zealand Settlements Act 1863 & New authorising act: Zealand Settlement Amendment and Continuance Act 1865 grantee/s: Teira acres granted: 0:1:0 date: 16 September 1867 (effective) and 15 July 1872 (issued) native plan no: index no: 2136

remarks:

region:

situated on corner of Atkinson and Leslie Sts

43 Crown grant register Taranaki T 10 p 213 dosli ref: grant no: 1799 block name: town allotment 9, block 46 region: Raleigh-East town, Waitara District New Zealand Settlements Act 1863 & New authorising act: Zealand Settlement Amendment and Continuance Act 1865 grantee/s: Pirihira Tipene acres granted: 0:1:0 date: 16 September 1867 (effective) and 24 July 1872 (issued) native plan no: index no: 2172 situated on Leslie St remarks: ٠. 44 Crown grant register Taranaki T 10 p 212 dosli ref: grant no: 1798 block name: town allotment 6, block 27 Raleigh-East town, Waitara District region: authorising act: New Zealand Settlements Act 1863 & New Zealand Settlement Amendment and Continuance Act 1865 grantee/s: Peti acres granted: 0:1:0 date: 16 September 1867 (effective) and 24 July 1872 (issued) native plan no: index no: 2171 remarks: situated on Leslie St 45 Crown grant register Taranaki T 10 p 211 dosli ref: grant no: 1797 town allotment 5, block 27 block name: region: Raleigh-East town, Waitara District authorising act: New Zealand Settlements Act 1863 & New Zealand Settlement Amendment and Continuance Act 1865 grantee/s: Roka Ngahuru acres granted: 0:1:1 date: 16 September 1867 (effective) and 24 July 1872 (issued) native plan no: 2170 index no: remarks: situated on East Quay Crown grant register Taranaki T 10 p 96 dosli ref: grant no: 1682 town allotment 1, 2, 3 and 4, block 13 block name:

Raleigh-East town, Waitara District

authorising act: New Zealand Settlements Act 1863 & New Zealand Settlement Amendment and Continuance Act 1865 grantee/s: Ihaia and Tamati, as tenants in common and not as joint tenants acres granted: 1:0:3 date: 16 September 1867 (effective) and 25 June 1872 (issued) native plan no: index no: 2117 remarks: situated on corners of Jackson St, Leslie St and East Quay 47 Crown grant register Taranaki T 10 p 205 dosli ref: grant no: 1791 block name: town allotment 3, block 20 -) Raleigh-East town, Waitara District region: .... authorising act: New Zealand Settlements Act 1863 & New Zealand Settlement Amendment and ٠. Continuance Act 1865 grantee/s: Pani Tipene 0:1:0 acres granted: 16 September 1867 (effective) and 24 July date: 1872 (issued) native plan no: index no: 2164 remarks: situated on Leslie St 48 dosli ref: Crown grant register Taranaki T 10 p 173 grant no: 1759 block name: town allotment 3, block 2 Raleigh-East town, Waitara District region: authorising act: New Zealand Settlements Act 1863 & New Zealand Settlement Amendment and Continuance Act 1865 Te Ura grantee/s: acres granted: 0:1:0 date: 16 September 1867 (effective) and 15 July 1872 (issued) native plan no: index no: 2132 remarks: situated on Leslie St 49 Crown grant register Taranaki T 10 p 200 dosli ref: grant no: 1786 block name: town allotment 10, block 15 Raleigh-East town, Waitara District region: ..... authorising act: New Zealand Settlements Act 1863 & New Zealand Settlement Amendment and Continuance Act 1865 grantee/s: Mere Tawa 0:1:0 acres granted: date: 16 September 1867 (effective) and 24 July

1872 (issued) native plan no: index no: 2159 remarks: situated on Mouatt St 50 dosli ref: Crown grant register Taranaki T 10 p 183 grant no: 1769 block name: town allotment 5, block 3 region: Raleigh-East town, Waitara District New Zealand Settlements Act 1863 & New authorising act: Zealand Settlement Amendment and Continuance Act 1865 grantee/s: Eruera Rauponga 0:1:0 acres granted: date: 16 September 1867 (effective) and 15 July 1872 (issued) native plan no: index no: 2142 remarks: situated on Seymour St 51 dosli ref: Crown grant register Taranaki T 10 p 207 grant no: 1793 block name: town allotment 1, block 27 Raleigh-East town, Waitara District region: New Zealand Settlements Act 1863 & New authorising act: Zealand Settlement Amendment and Continuance Act 1865 grantee/s: Hoera Ngahuru acres granted: 0:1:0 date: 16 September 1867 (effective) and 24 July 1872 (issued) native plan no: index no: 2166 remarks: situated on corner if East Quay and High St East 52 dosli ref: Crown grant register Taranaki T 10 p 174 grant no: 1760 block name: town allotment 4, block 2 Raleigh-East town, Waitara District region: New Zealand Settlements Act 1863 & New authorising act: Zealand Settlement Amendment and Continuance Act 1865 grantee/s: Mere Pataka acres granted: 0:1:0 date: 16 September 1867 (effective) and 15 July 1872 (issued) native plan no: index no: 2133 remarks: situated on Seymour St



53

dosli ref:

Crown grant register Taranaki T 10 p 172

grant no: 1758 block name: town allotment 2, block 2 Raleigh-East town, Waitara District region: New Zealand Settlements Act 1863 & New authorising act: Zealand Settlement Amendment and Continuance Act 1865 grantee/s: Retimana acres granted: 0:1:0 date: 16 September 1867 (effective) and 15 July 1872 (issued) native plan no: index no: 2131 remarks: situated on corner of Waihi Rd and Seymour St 54 dosli ref: Crown grant register Taranaki T 10 p 184 grant no: 1770 block name: town allotment 6, block 3 Raleigh-East town, Waitara District region: New Zealand Settlements Act 1863 & New authorising act: Zealand Settlement Amendment and Continuance Act 1865 grantee/s: Tarihera 0:1:0 acres granted: date: 16 September 1867 (effective) and 15 July 1872 (issued) native plan no: index no: 2143 remarks: situated on Mouatt St 55 Crown grant register Taranaki T 10 p 215 dosli ref: grant no: 1801 block name: town allotment 11, block 46 Raleigh-East town, Waitara District region: New Zealand Settlements Act 1863 & New authorising act: Zealand Settlement Amendment and Continuance Act 1865 grantee/s: Thaia acres granted: 0:1:0 16 September 1867 (effective) and 24 July date: 1872 (issued) native plan no: 2174 index no: remarks: situated on Leslie St 56 dosli ref: Crown grant register Taranaki T 10 p 178 grant no: 1764 block name: town allotment 8, block 2 region: Raleigh-East town, Waitara District New Zealand Settlements Act 1863 & New authorising act: Zealand Settlement Amendment and Continuance Act 1865 grantee/s: Ropata Rangikapuoho

acres granted: 0:1:0 date: 16 September 1867 (effective) and 15 July 1872 (effective) native plan no: index no: 2137 remarks: situated on the corner of Atkinson and Seymour Sts 57 dosli ref: Crown grant register Taranaki T 10 p 182 grant no: 1768 block name: town allotment 4, block 3 Raleigh-East town, Waitara District region: New Zealand Settlements Act 1863 & New authorising act: Zealand Settlement Amendment and Continuance Act 1865 grantee/s: Rakapa acres granted: 0:1:0 16 September 1867 (effective) and 15 July date: . .... 1872 (issued) native plan no: index no: 2141 remarks: situated on Mouatt St 58 dosli ref: Crown grant register Taranaki T 10 p 199 grant no: 1785 block name: town allotment 9, block 15 Raleigh-East town, Waitara District region: New Zealand Settlements Act 1863 & New authorising act: Zealand Settlement Amendment and Continuance Act 1865 grantee/s: Mere Teira 1785 acres granted: date: 16 September 1867 (effective) and 24 July 1872 (issued) ) native plan no: index no: 2158 remarks: situated on Seymour St 59 dosli ref: Crown grant register Taranaki T 10 p 197 grant no: 1783 block name: town allotment 7, block 15 Raleigh-East town, Waitara District region: authorising act: New Zealand Settlements Act 1863 & New Zealand Settlement Amendment and Continuance Act 1865 Amiria Tahana grantee/s: acres granted: 0:1:016 September 1867 (effective) and 15 July date: 1872 (issued) native plan no: index no: 2156 remarks: situated on Seymour St

60 Crown grant register Taranaki T 10 p 201 dosli ref: grant no: 1787 block name: town allotment 11, block 15 region: Raleigh-East town, Waitara District authorising act: New Zealand Settlements Act 1863 & New Zealand Settlement Amendment and Continuance Act 1865 grantee/s: Herewini acres granted: 0:1:016 September 1867 (effective) and 24 July date: 1872 (issued) native plan no: index no: 2160 remarks: situated on corner of Gold and Seymour Sts dosli ref: Crown grant register Taranaki T 10 p 210 61 grant no: 1796 block name: town allotment 4, block 27 Raleigh-East town, Waitara District region: New Zealand Settlements Act 1863 & New authorising act: Zealand Settlement Amendment and Continuance Act 1865 Apiae grantee/s: 0:1:0 acres granted: date: 16 September 1867 (effective) and 24 July 1872 (issued) native plan no: index no: 2169 remarks: situated on Leslie St 62 Crown grant register Taranaki T 10 p 214 dosli ref: grant no: 1800 town allotment 10, block 46 block name: region: Raleigh-East town, Waitara District authorising act: New Zealand Settlements Act 1863 & New Zealand Settlement Amendment and Continuance Act 1865 grantee/s: Ropoama 0:1:7 acres granted: 16 September 1867 (effective) and 24 July date: 1872 (issued) native plan no: index no: 2173 remarks: situated on Manukorihi Rd 63 dosli ref: Crown grant register Taranaki T 10 p 187 grant no: 1773 block name: town allotment 1, block 7 region: Raleigh-East town, Waitara District New Zealand Settlements Act 1863 & New authorising act: Zealand Settlement Amendment and Continuance Act 1865 grantee/s: Roua Minarapa

| acres granted:<br>date: | 0:0:39<br>16 September 1867 (effective) and 15 July<br>1872 (issued) |
|-------------------------|--|
| native plan no:         | 2146   |
| index no:               | situated on corner of Atkinson St and East                           |
| remarks:                | Quay   |

()

 $\bigcirc$ 

۰.

#### WAITARA DISTRICT RALEIGH-WEST TOWN

64

65

66

dosli ref: Crown grant register Taranaki T 10 p 130 grant no: 1716 block name: town allotment 1, block 92 Raleigh-West town, Waitara District region: New Zealand Settlements Act 1863 & New authorising act: Zealand Settlement Amendment and Continuance Act 1865 grantee/s: Pumipi Patukai acres granted: 0:1:0 date: 16 September 1867 (effective) and 25 June 1872 (issued) native plan no: index no: 2063 remarks: situated on corner of McLean and Strange Sts Crown grant register Taranaki T 10 p 131 dosli ref: 1717 grant no: block name: town allotment 2, block 92 region: Raleigh-West town, Waitara District New Zealand Settlements Act 1863 & New authorising act: Zealand Settlement Amendment and Continuance Act 1865 Herewini Paraone grantee/s: acres granted: 0:1:0 date: 16 September 1867 (effective) and 25 June 1872 (issued) native plan no: index no: 2064 situated on corner of McLean and Blake Sts remarks: Crown grant register Taranaki T 10 p 148 dosli ref: grant no: 1734 block name: town allotment 7, block 93 Raleigh-West town, Waitara District region: New Zealand Settlements Act 1863 & New authorising act: Zealand Settlement Amendment and Continuance Act 1865 Mere Keu grantee/s: 0:1:0 acres granted: date: 16 September 1867 (effective) and 25 June 1872 (issued) native plan no: index no: 2081 remarks: situated on Blake St dosli ref: Crown grant register Taranaki T 10 p 129 grant no: 1715



block name: town allotment 10, block 90 region: Raleigh-West town, Waitara District New Zealand Settlements Act 1863 & New authorising act: Zealand Settlement Amendment and Continuance Act 1865 grantee/s: Ani Hotene 0:1:5acres granted: 16 September 1867 (effective) and 25 June date: 1872 (issued) native plan no: 2062 index no: remarks: situated on West Quay 68 Crown grant register Taranaki T 10 p 138 dosli ref: grant no: 1724 town allotment 9, block 92 block name: Raleigh-West town, Waitara District region: authorising act: New Zealand Settlements Act 1863 & New Zealand Settlement Amendment and Continuance Act 1865 grantee/s: Pera Hone Pumipi acres granted: 0:1:0 date: 16 September 1867 (effective) and 25 June 1872 (issued) native plan no: index no: 2071 remarks: situated on Strange St 69 Crown grant register Taranaki T 10 p 132 dosli ref: grant no: 1718 block name: town allotment 3, block 92 Raleigh-West town, Waitara District region: New Zealand Settlements Act 1863 & New authorising act: Zealand Settlement Amendment and Continuance Act 1865 grantee/s: Rawinia Pumipi 0:1:0 acres granted: 16 September 1867 (effective) and 25 June date: 1872 (issued) native plan no: 2065 index no: remarks: situated on Strange St 70 dosli ref: Crown grant register Taranaki T 10 p 127 grant no: 1713 block name: town allotment 1, block 89 Raleigh-West town, Waitara District region: NZ Settlements Act 1863 & NZ Settlement authorising act: Amendment and Continuance Act 1865 grantee/s: Tipene Kokoti acres granted: 0:1:0 16 September 1867 (effective) and 25 June date: 1872 (issued)

native plan no: index no:

71

)

72

73

2060 remarks: situated on corner of Whitaker and Domett Sts Crown grant register Taranaki T 10 p 99 dosli ref: grant no: 1685 block name: town allotment 1, block 60 and town allotments 2, 4 and 6, block 100 Raleigh-West town, Waitara District region: authorising act: New Zealand Settlements Act 1863 & New Zealand Settlement Amendment and Continuance Act 1865 Rawiri Rauponga grantee/s: 0:1:0 and 0:3:0 acres granted: date: 16 September 1867 (effective) and 25 June 1872 (issued) native plan no: index no: 2120 remarks: situated on corner of Blake St and High St West situated on corner of Parris and Blake Sts Crown grant register Taranaki T 10 p 98 dosli ref: grant no: 1684 town allotment 5, block 52 block name: Raleigh-West town, Waitara District region: New Zealand Settlements Act 1863 & New authorising act: Zealand Settlement Amendment and Continuance Act 1865 Hemi Pataka grantee/s: 0:1:2 acres granted: 16 September 1867 (effective) and 25 June date: 1872 (issued) native plan no: index no: 2119 remarks: situated on Broadway dosli ref: Crown grant register Taranaki T 10 p 145 grant no: 1731 town allotment 3, block 93 block name: Raleigh-West town, Waitara District region: authorising act: New Zealand Settlements Act 1863 & New Zealand Settlement Amendment and Continuance Act 1865 grantee/s: Rakapa Rewiri acres granted: 0:1:0 16 September 1867 (effective) and 25 June date: 1872 (issued) native plan no: index no: 2078 situated on Blake St remarks:

74 dosli ref: Crown grant register Taranaki T 10 p 133 grant no: 1719 block name: town allotment 4, block 92 Raleigh-West town, Waitara District region: New Zealand Settlements Act 1863 authorising act: New Zealand Settlement Amendment and Continuance Act 1865 grantee/s: Kara Herewini acres granted: 0:1:0 date: 16 September 1867 (effective) and 25 June 1872 (issued) native plan no: index no: 2066 situated on Blake St remarks: dosli ref: Crown grant register Taranaki T 10 p 144 75 grant no: 1730 block name: town allotment 1, block 93 region: Raleigh-West town, Waitara District New Zealand Settlements Act 1863 & New authorising act: Zealand Settlement Amendment and Continuance Act 1865 grantee/s: Paranihi Tiwhanga acres granted: 0:1:0 date: 16 September 1867 (effective) and 25 June 1872 (issued) native plan no: index no: 2077 remarks: situated on corner of McLean and Blake Sts 76 Crown grant register Taranaki T 10 p 128 dosli ref: grant no: 1714 block name: town allotment 2, block 89 Raleigh-West town, Waitara District region: New Zealand Settlements Act 1863 & New authorising act: Zealand Settlement Amendment and Continuance Act 1865 grantee/s: Keita 0:1:0 acres granted: date: 16 September 1867 (effective) and 25 June 1872 (issued) native plan no: index no: 2061 remarks: situated on corner of Whitaker St and Queen St 77 dosli ref: Crown grant register Taranaki T 10 p 101 grant no: 1687 block name: town allotments 3 and 4, block 52 region: Raleigh-West town, Waitara District New Zealand Settlements Act 1863 & New authorising act: Zealand Settlement Amendment and Continuance Act 1865

Harawira grantee/s: acres granted: 0:2:4 16 September 1867 (effective) and 25 June date: 1872 (issued) native plan no: index no: 2122 remarks: situated between Broadway and Browne St 78 Crown grant register Taranaki T 10 p 166 dosli ref: 1752 grant no: block name: town allotment 12, block 95 region: Raleigh-West town, Waitara District authorising act: New Zealand Settlements Act 1863 & New Zealand Settlement Amendment and Continuance Act 1865 Hariata Retimana grantee/s: acres granted: 0:1:0 date: 🔍 🖉 16 September 1867 (effective) and 25 June 1872 (issued) - 2 native plan no: index no: 2099 remarks: situated on Domett St 79 Crown grant register Taranaki T 10 p 163 dosli ref: grant no: 1749 town allotment 8, block 95 block name: Raleigh-West town, Waitara District region: New Zealand Settlements Act 1863 & New authorising act: Zealand Settlement Amendment and Continuance Act 1865 Mira Teira grantee/s: acres granted: 0:1:0 16 September 1867 (effective) and 25 June date: 1872 (issued) native plan no: 2096 index no: remarks: situated on Domett St 80 dosli ref: Crown grant register Taranaki T 10 p 164 grant no: 1750 town allotment 9, block 95 block name: Raleigh-West town, Waitara District region: New Zealand Settlements Act 1863 & New authorising act: Zealand Settlement Amendment and Continuance Act 1865 Matiu Ngahina grantee/s: acres granted: 0:1:0 date: 16 September 1867 (effective) and 25 June 1872 (issued) native plan no: index no: 2097 situated on Grey St remarks:

81 dosli ref: Crown grant register Taranaki T 10 p 170 grant no: 1756 block name: town allotments 3 and 5, block 100 region: Raleigh-West town, Waitara District New Zealand Settlements Act 1863 & New authorising act: Zealand Settlement Amendment and Continuance Act 1865 grantee/s: Ropoama Poua 0:2:0 acres granted: date: 16 September 1867 (effective) and 15 May 1872 (issued) native plan no: index no: 2129 situated on Strange St remarks: dosli ref: Crown grant register Taranaki T 10 p 154 1740 grant no: block name: town allotment 13, block 93 Raleigh-West town, Waitara District region: authorising act: New Zealand Settlements Act 1863 & New Zealand Settlement Amendment and Continuance Act 1865 Hona Tioki grantee/s: acres granted: 0:1:0 date: 16 September 1867 (effective) and 25 June 1872 (issued) native plan no: index no: 2087 remarks: situated on corner of Parris and Blake Sts Crown grant register Taranaki T 10 p 165 83 dosli ref: grant no: 1751 block name: town allotment 11, block 95 Raleigh-West town, Waitara District region: New Zealand Settlements Act 1863 & New authorising act: Zealand Settlement Amendment and Continuance Act 1865 grantee/s: Neta Teira acres granted: 0:1:0 16 September 1867 (effective) and 25 June date: 1872 (issued) native plan no: index no: 2098 remarks: situated on Grey St 84 Crown grant register Taranaki T 10 p 160 dosli ref: grant no: 1746 town allotment 5, block 95 block name: Raleigh-West town, Waitara District region: authorising act: New Zealand Settlements Act 1863 & New Zealand Settlement Amendment and Continuance Act 1865 grantee/s: Karo

| acres granted:<br>date:     | 0:1:0<br>16 September 1867 (effective) and 25 June<br>1872 (issued)                                |
|-----------------------------|--|
| native plan no:             |  |
| index no:                   | 2093   |
| remarks:                    | situated on Grey St  |
| dosli ref:                  | Crown grant register Taranaki T 10 p 137   |
| grant no:                   | 1723   |
| block name:                 | town allotment 8, block 92<br>Raleigh-West town, Waitara District                                  |
| region:<br>authorising act: | New Zealand Settlements Act 1863 & New   |
| author round about          | Zealand Settlement Amendment and   |
|                             | Continuance Act 1865   |
| grantee/s:                  | Hematini Rona  |
| acres granted:              | 0:1:0  |
| date:                       | 16 September 1867 (effective) and 25 June 1872 (issued)  |
| native plan no:             | TOLS (TODAGA)  |
| index no:                   | 2070   |
| remarks:                    | situated on Blake St   |
|                             |  |
| dosli ref:                  | Crown grant register Taranaki T 10 p 136   |
| grant no:<br>block name:    | 1722<br>town allotment 7, block 92   |
| region:                     | Raleigh-West town, Waitara District  |
| authorising act:            | New Zealand Settlements Act 1863 & New<br>Zealand Settlement Amendment and<br>Continuance Act 1865 |
| grantee/s:                  | Haimona Poto   |
| acres granted:              | 0:1:0  |
| date:                       | 16 September 1867 (effective) and 25 June 1872 (issued)  |
| native plan no:             | 2060   |
| index no:<br>remarks:       | 2069<br>situated on Strange St   |
| T CIIIUT VD .               |  |
| dosli ref:                  | Crown grant register Taranaki T 10 p 134   |
| grant no:                   | 1720   |
| block name:<br>region:      | town allotment 5, block 92<br>Raleigh-West town, Waitara District                                  |
| authorising act:            | New Zealand Settlements Act 1863 & New   |
| www                         | Zealand Settlement Amendment and   |
|                             | Continuance Act 1865   |
| grantee/s:                  | Hera Patukai   |
|                             | 0:1:0  |
| acres granted:              | 16 Companyhow 1007 (affanting) and 00 m  |
| acres granted:<br>date:     | 16 September 1867 (effective) and 25 June 1872 (issued)  |
| date: * native plan no:     | 1872 (issued)  |
| date:                       |  |

 $\bigcirc$ 

 $\bigcirc$ 

88 Crown grant register Taranaki T 10 p 139 dosli ref: grant no: 1725 town allotment 10, block 92 block name: region: Raleigh-West town, Waitara District authorising act: New Zealand Settlements Act 1863 & New Zealand Settlement Amendment and Continuance Act 1865 Watene Roua grantee/s: acres granted: 0:1:0 16 September 1867 (effective) and 25 June date: 1872 (issued) native plan no: 2072 index no: remarks: situated on Blake St Crown grant register Taranaki T 10 p 104 dosli ref: grant no: 1690 block name: town allotments 13 and 15, block 90 Raleigh-West town, Waitara District region: New Zealand Settlements Act 1863 & New authorising act: Zealand Settlement Amendment and Continuance Act 1865 Ropoana Patukakariki grantee/s: acres granted: 0:2:0 date: 16 September 1867 (effective) and 25 June 1872 (issued) native plan no: index no: 2125remarks: situated on corner of Queen and McLean Sts 90 Crown grant register Taranaki T 10 p 171 dosli ref: grant no: 1757 town allotments 9 and 10, block 6 block name: region: Raleigh-West town, Waitara District authorising act: New Zealand Settlements Act 1863 & New Zealand Settlement Amendment and Continuance Act 1865 grantee/s: Teira Manuka 0:2:0 acres granted: 16 September 1867 (effective) and 15 July date: 1872 (issued) native plan no: index no: 2130 remarks: situated between Blake and Cracroft Sts 91 dosli ref: Crown grant register Taranaki T 10 p 87 grant no: 1673 town allotment 5, block 101 block name: Raleigh-West town, Waitara District region: authorising act: New Zealand Settlements Act 1863 & New Zealand Settlement Amendment and Continuance Act 1865 grantee/s: Rakapa

|                | acres granted:<br>date:<br>native plan no:<br>index no:<br>remarks:  | 0:1:0<br>16 September 1867 (effective) and 25 June<br>1872 (issued)<br>2108<br>situated on Blake St   |
|----------------|--|---|
| 92             | dosli ref:<br>grant no:<br>block name:<br>region:<br>authorising act:  | Crown grant register Taranaki T 10 p 143<br>1729<br>town allotment 14, block 92<br>Raleigh-West town, Waitara District<br>New Zealand Settlements Act 1863 & New<br>Zealand Settlement Amendment and<br>Continuance Act 1865  |
| $\bigcirc$     | <pre>grantee/s:<br/>acres granted:<br/>date:<br/>native plan no:<br/>index no:<br/>remarks:</pre>                                | Karena Warangi<br>0:1:0<br>16 September 1867 (effective) and 25 June<br>1872 (issued)<br>2076<br>situated on corner of Parris and Blake Sts   |
| 93             | <pre>dosli ref:<br/>grant no:<br/>block name:<br/>region:<br/>authorising act:<br/>grantee/s:<br/>acres granted:<br/>date:</pre> | Crown grant register Taranaki T 10 p 152<br>1738<br>town allotment 11, block 93<br>Raleigh-West town, Waitara District<br>New Zealand Settlements Act 1863 & New<br>Zealand Settlement Amendment and<br>Continuance Act 1865<br>Natanahira<br>0:1:0<br>16 September 1867 (effective) and 25 June<br>1872 (issued) |
| $\overline{)}$ | native plan no:<br>index no:<br>remarks:   | 2085<br>situated on Blake St  |
| 94             | <pre>dosli ref:<br/>grant no:<br/>block name:<br/>region:<br/>authorising act:<br/>grantee/s:</pre>                              | Crown grant register Taranaki T 10 p 141<br>1727<br>town allotment 12, block 92<br>Raleigh-West town, Waitara District<br>New Zealand Settlements Act 1863 & New<br>Zealand Settlement Amendment and<br>Continuance Act 1865<br>Maraina Roua  |
|                | acres granted:<br>date:<br>native plan no:<br>index no:<br>remarks:  | 0:1:0<br>16 September 1867 (effective) and 25 June<br>1872 (issued)<br>2074<br>situated on Blake St   |
| •              |  |   |

-ARE

95 dosli ref: Crown grant register Taranaki T 10 p 116 grant no: 1702 block name: town allotment 8, block 58 Raleigh-West town, Waitara District region: authorising act: New Zealand Settlements Act 1863 & New Zealand Settlement Amendment and Continuance Act 1865 grantee/s: Wiera acres granted: 0:1:0 16 September 1867 (effective) and 25 June date: 1872 (issued) native plan no: index no: 2049 remarks: situated on Strange St 96 Crown grant register Taranaki T 10 p 117 dosli ref: grant no: 1703 town allotment 9, block 58 block name: Raleigh-West town, Waitara District region:: New Zealand Settlements Act 1863 & New authorising act: Zealand Settlement Amendment and Continuance Act 1865 Wi Arei grantee/s: acres granted: 0:1:0 date: 16 September 1867 (effective) and 25 June 1872 (issued) native plan no: index no: 2050 remarks: situated on Mould St 97 Crown grant register Taranaki T 10 p 142 dosli ref: grant no: 1728 block name: town allotment 13, block 92 Raleigh-West town, Waitara District region: authorising act: New Zealand Settlements Act 1863 & New Zealand Settlement Amendment and Continuance Act 1865 grantee/s: Hone Pumipi Kawau acres granted: 0:1:0 16 September 1867 (effective) and 25 June date: (issued) native plan no: index no: 2075 remarks: situated on corner of Strange and Parris Sts 98 Crown grant register Taranaki T 10 p 153 dosli ref: grant no: 1739 block name: town allotment 12, block 93 Raleigh-West town, Waitara District region: authorising act: New Zealand Settlements Act 1863 & New Zealand Settlement Amendment and Continuance Act 1865

grantee/s: Rora Nunumi acres granted: 0:1:0 date: 16 September 1867 (effective) and 25 June 1872 (issued) native plan no: index no: 2086 situated on Cracroft St remarks: 99 dosli ref: Crown grant register Taranaki T 10 p 126 grant no: 1712 block name: town allotment 10, block 81 Raleigh-West town, Waitara District region: New Zealand Settlements Act 1863 & New authorising act: Zealand Settlement Amendment and Continuance Act 1865 grantee/s: Rawiri te Pake acres granted: 0:1:8 date: 16 September 1867 (effective) and 25 June 1872 (issued) native plan no: index no: 2059 remarks: situated on corner of Whitaker St and West Quay 100 dosli ref: Crown grant register Taranaki T 10 p 112 grant no: 1698 town allotment 4, block 58 block name: Raleigh-West town, Waitara District region: New Zealand Settlements Act 1863 & New authorising act: Zealand Settlement Amendment and Continuance Act 1865 Epiha te Hoko grantee/s: acres granted: 0:1:0 16 September 1867 (effective) and 25 June date: 1872 (issued) native plan no: index no: 2045 remarks: situated on Strange St 101 Crown grant register Taranaki T 10 p 150 dosli ref: grant no: 1736 block name: town allotment 9, block 93 Raleigh-West town, Waitara District region: authorising act: New Zealand Settlements Act 1863 & New Zealand Settlement Amendment and Continuance Act 1865 grantee/s: Metapere 0:1:0 acres granted: date: 16 September 1867 (effective) and 25 June 1872 (issued) native plan no: 2083 index no: remarks: situated on Blake St

*\_*102 dosli ref: Crown grant register Taranaki T 10 p 149 grant no: 1735 block name: town allotment 8, block 93 Raleigh-West town, Waitara District region: New Zealand Settlements Act 1863 & New authorising act: Zealand Settlement Amendment and Continuance Act 1865 Rihiana Patara grantee/s: acres granted: 0:1:0 16 September 1867 (effective) and 25 June date: 1872 (issued) native plan no: index no: 2082 situated on Cracroft St remarks: ...... 103 dosli ref: Crown grant register Taranaki T 10 p 140 1726 grant no: town allotment 11, block 92 block name: Raleigh-West town, Waitara District region: New Zealand Settlements Act 1863 & New authorising act: Zealand Settlement Amendment and Continuance Act 1865 Eriwata Hone grantee/s: acres granted: 0:1:016 September 1867 (effective) and 25 June date: 1872 (issued) native plan no: index no: 2073 remarks: situated on Strange St 104 dosli ref: Crown grant register Taranaki T 10 p 147 grant no: 1733 block name: town allotment 6, block 93 Raleigh-West town, Waitara District region: authorising act: New Zealand Settlements Act 1863 & New Zealand Settlement Amendment and Continuance Act 1865 grantee/s: Eruera Patara acres granted: 0:1:0 16 September 1867 (effective) and 25 June date: 1872 (issued) native plan no: index no: 2080 remarks: situated on Cracroft St 105 dosli ref: Crown grant register Taranaki T 10 p 114 grant no: 1700 block name: town allotment 6, block 58 Raleigh-West town, Waitara District region: New Zealand Settlements Act 1863 & New authorising act: Zealand Settlement Amendment and

Continuance Act 1865 grantee/s: Peti Huia 0:1:0 acres granted: 16 September 1867 (effective) and 25 June date: 1872 (issued) native plan no: index no: 2047 remarks: situated on Strange St 106 dosli ref: Crown grant register Taranaki T 10 p 102 grant no: 1688 town allotments 9 and 11 block name: Raleigh-West town, Waitara District region: authorising act: New Zealand Settlements Act 1863 & New Zealand Settlement Amendment and Continuance Act 1865 grantee/s: Peti 0:2:0 acres granted: date: 16 September 1867 (effective) and 25 June 1872 (issued) native plan no: 2123 index no: remarks: situated on corner of Blake and High Sts 107 dosli ref: Crown grant register Taranaki T 10 p 146 grant no: 1732 block name: town allotment 5, block 93 Raleigh-West town, Waitara District region: New Zealand Settlements Act 1863 & New authorising act: Zealand Settlement Amendment and Continuance Act 1865 grantee/s: Hopaia Rewiri 0:1:0 acres granted: 16 September 1867 (effective) and 25 June date: 1872 (issued) native plan no: index no: 2079 remarks: situated on Blake St 108 Crown grant register Taranaki T 10 p 113 dosli ref: grant no: 1699 town allotment 5, block 58 block name: Raleigh-West town, Waitara District region: New Zealand Settlements Act 1863 & New authorising act: Zealand Settlement Amendment and Continuance Act 1865 grantee/s: Teieti Kotuku 0:1:0 acres granted: 16 September 1867 (effective) and 25 June date: 1872 (issued) native plan no: 2046 index no: situated on Mould St remarks:

dosli ref: Crown grant register Taranaki T 10 p 100 grant no: 1686 block name: town allotments 1 and 3, block 58 region: Raleigh-West town, Waitara District New Zealand Settlements Act 1863 & New authorising act: Zealand Settlement Amendment and Continuance Act 1865 Eruera Rauponga grantee/s: 0:2:0 acres granted: 16 September 1867 (effective) and 25 June date: 1872 (issued) native plan no: 2121 index no: situated on corner of High and Mould Sts remarks: dosli ref: 110 Crown grant register Taranaki T 10 p 118 grant no: 1704 block name: town allotment 10, block 58 Raleigh-West town, Waitara District region: authorising act: New Zealand Settlements Act 1863 & New Zealand Settlement Amendment and Continuance Act 1865 grantee/s: Matiaha Rangihapiki acres granted: 0:1:0 date: 16 September 1867 (effective) and 25 June 1872 (issued) native plan no: index no: 2051 remarks: situated on Strange St Crown grant register Taranaki T 10 p 105 111 dosli ref: grant no: 1691 block name: town allotments 2 and 4, block 93 Raleigh-West town, Waitara District region: New Zealand Settlements Act 1863 & New authorising act: Zealand Settlement Amendment and Continuance Act 1865 Piri Kawau grantee/s: acres granted: 0:2:0 16 September 1867 (effective) and 25 June date: 1872 (issued) native plan no: index no: 2126 remarks: situated on corner of McLean and Cracroft Sts 112 dosli ref: Crown grant register Taranaki T 10 p 115 grant no: 1701 block name: town allotment 7, block 58 Raleigh-West town, Waitara District region:

authorising act:

New Zealand Settlements Act 1863 & New

Zealand Settlement Amendment and Continuance Act 1865 grantee/s: Matiu Whangaroa acres granted: 0:1:0 date: 16 September 1867 (effective) and 25 June 1872 (issued) native plan no: index no: 2048 remarks: situated on Mould St 113 dosli ref: Crown grant register Taranaki T 10 p 125 grant no: 1711 block name: town allotment 1, block 72 Raleigh-West town, Waitara District region: New Zealand Settlements Act 1863 & New authorising act: Zealand Settlement Amendment and Continuance Act 1865 grantee/s: Pipi Teira acres granted: 0:1:0 date: 16 September 1867 (effective) and 25 June 1872 (issued) native plan no: index no: 2058 remarks: situated on corner of Cameron and Browne Sts 114 dosli ref: Crown grant register Taranaki T 10 p 103 1689 grant no: block name: town allotments 10 and 12, block 50 Raleigh-West town, Waitara District region: New Zealand Settlements Act 1863 & New authorising act: Zealand Settlement Amendment and Continuance Act 1865 grantee/s: Hana acres granted: 0:2:0 date: 16 September 1867 (effective) and 25 June 1872 (issued) native plan no: index no: 2124 situated on corner of High and Cracroft remarks: Sts 115 Crown grant register Taranaki T 10 p 106 dosli ref: grant no: 1692 block name: town allotments 8, 9, 10, 11 and 12, block 100 Raleigh-West town, Waitara District region: New Zealand Settlements Act 1863 & New authorising act: Zealand Settlement Amendment and Continuance Act 1865 Hori Kokako grantee/s: 1:1:0 acres granted: date: 16 September 1867 (effective) and 25 June

1872 (issued) native plan no: index no: 2127 situated on corner of Brookes Terrace, remarks: Strange St and Blake St 116 dosli ref: Crown grant register Taranaki T 10 p 107 grant no: 1693 town allotment 10, block 43 block name: Raleigh-West town, Waitara District region: New Zealand Settlements Act 1863 & New authorising act: Zealand Settlement Amendment and Continuance Act 1865 grantee/s: Hoera 0:1:0 acres granted: date: 16 September 1867 (effective) and 25 June ) 1872 (issued) native plan no: index no: 2040 remarks: situated on Domett St 117 Crown grant register Taranaki T 10 p 135 dosli ref: grant no: 1721 block name: town allotment 6, block 92 region: Raleigh-West town, Waitara District authorising act: New Zealand Settlements Act 1863 & New Zealand Settlement Amendment and Continuance Act 1865 grantee/s: Ramari Roua 0:1:0 acres granted: date: 16 September 1867 (effective) and 25 June 1872 (issued) native plan no: index no: 2068 situated on Blake St remarks: 118 dosli ref: Crown grant register Taranaki T 10 p 86 grant no: 1672 block name: town allotment 4, block 101 Raleigh-West town, Waitara District region: New Zealand Settlements Act 1863 & New authorising act: Zealand Settlement Amendment and Continuance Act 1865 Wi Wikitoa grantee/s: acres granted: 0:1:0 date: 16 September 1867 (effective) and 25 June 1872 (issued) native plan no: index no: 2107 remarks: situated on Cracroft St

46

. .

119 dosli ref:

Crown grant register Taranaki T 10 p 218

grant no: 1804 block name: town allotment 3, block 6 Raleigh-West town, Waitara District region: authorising act: New Zealand Settlements Act 1863 & New Zealand Settlement Amendment and Continuance Act 1865 grantee/s: Romi Tipene acres granted: 0:1:0 16 September 1867 (effective) and 24 July date: 1872 (issued) native plan no: index no: 2177 remarks: situated on Blake St 120 Crown grant register Taranaki T 10 p 155 dosli ref: grant no: 1741 block name: town allotment 14, block 93 Raleigh-West town, Waitara District region: New Zealand Settlements Act 1863 & New authorising act: Zealand Settlement Amendment and Continuance Act 1865 grantee/s: Ruiha Matina 0:1:0 acres granted: 16 September 1867 (effective) and 25 June date: 1872 (issued) native plan no: index no: 2088 situated on corner of Parris and Cracroft remarks: Sts 121 dosli ref: Crown grant register Taranaki T 10 p 217 grant no: 1803 town allotment 2, block 6 block name: region: Raleigh-West town, Waitara District authorising act: New Zealand Settlements Act 1863 & New Zealand Settlement Amendment and Continuance Act 1865 grantee/s: Pene te Puhi acres granted: 0:0:33 and three-quarter perches 16 September 1867 (effective) and 24 July date: 1872 (issued) native plan no: index no: 2176 remarks: situated on corner of Cracroft St and Battiscombe Terrace 122 Crown grant register Taranaki T 10 p 81 dosli ref: grant no: 1667 town allotment 1, block 100 block name: region: Raleigh-West town, Waitara District New Zealand Settlements Act 1863 & New authorising act: Zealand Settlement Amendment and Continuance Act 1865

grantee/s: Mere Pataka acres granted: 0:1:0 date: 16 September 1867 (effective) and 25 June 1872 (issued) native plan no: 2102 index no: situated on corner of Parris and Strange remarks: Sts 123 Crown grant register Taranaki T 10 p 90 dosli ref: grant no: 1676 block name: town allotment 8, block 101 Raleigh-West town, Waitara District region: New Zealand Settlements Act 1863 & New authorising act: Zealand Settlement Amendment and Continuance Act 1865 grantee/s: Hori Wawaro 0:1:0 acres granted: 16 September 1867 (effective) and 25 June date: :\_\_\_\_ 1872 (issued) native plan no: index no: 2111 remarks: situated on Cracroft St Crown grant register Taranaki T 10 p 224 124 dosli ref: 1810 grant no: town allotment 11, block 6 block name: Raleigh-West town, Waitara District region: authorising act: New Zealand Settlements Act 1863 & New Zealand Settlement Amendment and Continuance Act 1865 Karo Teira grantee/s: acres granted: 0:1:0 date: 16 September 1867 (effective) and 24 July 1872 (issued) native plan no: index no: 2183 situated on corner of Blake and Hume Sts remarks: 125 Crown grant register Taranaki T 10 p 226 dosli ref: grant no: 1812 town allotment 1, block 8 block name: Raleigh-West town, Waitara District region: authorising act: New Zealand Settlements Act 1863 & New Zealand Settlement Amendment and Continuance Act 1865 grantee/s: Tipene acres granted: 0:1:1 date: 16 September 1867 (effective) and 24 July 1872 (issued) native plan no: 2185 index no: remarks: situated on corner of Broadway and

## Battiscombe Terrace

126 dosli ref: Crown grant register Taranaki T 10 p 91 1677 grant no: block name: town allotment 9, block 101 Raleigh-West town, Waitara District region: New Zealand Settlements Act 1863 & New authorising act: Zealand Settlement Amendment and Continuance Act 1865 grantee/s: Hariata Ihaia 0:1:0 acres granted: 16 September 1867 (effective) and 25 June date: 1872 (issued) native plan no: index no: 2112 situated on corner of Brookes Terrace and remarks: Blake St . . . . . . 127 Crown grant register Taranaki T 10 p 169 dosli ref: grant no: 1755 block name: town allotment 10, block 95 Raleigh-West town, Waitara District region: New Zealand Settlements Act 1863 & New authorising act: Zealand Settlement Amendment and Continuance Act 1865 grantee/s: Ria Ngahina acres granted: 0:1:0date: 16 September 1876 (effective) and 15 July 1872 (issued) native plan no: index no: 2128 remarks: situated on Domett St 128 dosli ref: Crown grant register Taranaki T 10 p 85 grant no: 1671 block name: town allotment 3, block 101 Raleigh-West town, Waitara District region: New Zealand Settlements Act 1863 & New authorising act: Zealand Settlement Amendment and Continuance Act 1865 grantee/s: Apiae Hoera 0:1:0 acres granted: 16 September 1867 (effective) and 25 June date: 1872 (issued) native plan no: index no: 2106 remarks: situated on Blake St Crown grant register Taranaki T 10 p 225 dosli ref: grant no: 1811 town allotment 12, block 6 block name: Raleigh-West town, Waitara District region:

| )          | authorising act:                      | New Zealand Settlements Act 1863 & New<br>Zealand Settlement Amendment and<br>Continuance Act 1865 |
|------------|---------------------------------------|--|
|            | grantee/s:                            | Parete Teira   |
|            | acres granted:                        | 0:1:0  |
|            | date:                                 | 16 September 1867 (effective) and 24 July  |
|            | alaco.                                | 1872 (issued)  |
|            | nativo plan no.                       | 1072 (155464)  |
|            | native plan no:                       | 2104   |
|            | index no:                             | 2184   |
|            | remarks:                              | situated on corner of Hume and Cracroft  |
|            |                                       | Sts  |
|            |                                       |  |
|            |                                       |  |
| 130        | dosli ref:                            | Crown grant register Taranaki T 10 p 151   |
|            | grant no:                             | 1737   |
|            | block name:                           | town allotment 10, block 93  |
| ~~~        | region:                               | Raleigh-West town, Waitara District  |
| ( )        | authorising act:                      | New Zealand Settlements Act 1863 & New   |
| New C      | accientizing acc.                     | Zealand Settlement Amendment and   |
|            | · · · · · · · · · · · · · · · · · · · | Continuance Act 1865   |
|            | Ĩ.                                    |  |
|            | grantee/s:                            | Hamiria  |
|            | acres granted:                        | 0:1:0  |
|            | date:                                 | 16 September 1867 (effective) and 25 June  |
|            |                                       | 1872 (issued)  |
|            | native plan no:                       |  |
|            | index no:                             | 2084   |
| -000       | remarks:                              | situated on Cracroft St  |
| H20-72     | •                                     |  |
| - news     |                                       |  |
| 131        | dosli ref:                            | Crown grant register Taranaki T 10 p 120   |
| 101        | grant no:                             | 1706   |
|            | block name:                           | town allotment 12, block 58  |
|            |                                       |  |
|            | region:                               | Raleigh-West town, Waitara District  |
|            | authorising act:                      | New Zealand Settlements Act 1863 & New   |
|            |                                       | Zealand Settlement Amendment and   |
| C .        |                                       | Continuance Act 1865   |
| $\bigcirc$ | grantee/s:                            | Kereopa  |
|            | acres granted:                        | 0:1:0  |
| •          | date:                                 | 16 September 1867 (effective) and 25 June  |
|            |                                       | 1872 (issued)  |
|            | native plan no:                       |  |
|            | index no:                             | 2053   |
|            | remarks:                              | situated on corner of Cameron and Strange  |
|            | remarks.                              | Sts  |
|            | .'                                    | 616  |
|            |                                       |  |
| 1 2 0      |                                       |  |
| 132        | dosli ref:                            | Crown grant register Taranaki T 10 p 111   |
|            | grant no:                             | 1697   |
|            | block name:                           | town allotment 2, block 58   |
|            | region:                               | Raleigh-West town, Waitara District  |
|            | authorising act:                      | New Zealand Settlements Act 1863 & New   |
| •          | · · · · · · · · · · · · · · · · · · · | Zealand Settlement Amendment and   |
|            |                                       | Continuance Act 1865   |
|            | grantee/s:                            | Ngana  |
| v          | acres granted:                        | 0:1:0  |
|            |                                       | 16 September 1867 (effective) and 25 June  |
|            | date:                                 | TO DEPRETIMET TOOL (ETTECTIVE) AND TO DUNE   |
|            |                                       |  |

|     | •                            |   |
|-----|------------------------------|---|
|     | native plan no:              | 1872 (issued)   |
|     | index no:                    | 2044  |
|     | remarks:                     | situated on corner of High St West and  |
|     | همر ب                        | Strange St  |
|     | ÷.                           |   |
| 133 | dosli ref:                   | Crown grant register Taranaki T 10 p 109                                      |
| 100 | grant no:                    | 1695  |
|     | block name:                  | town allotment 12, block 54   |
|     | region:                      | Raleigh-West town, Waitara District   |
|     | authorising act:             | New Zealand Settlements Act 1863 & New Zealand Settlement Amendment and       |
|     |                              | Continuance Act 1865  |
|     | grantee/s:                   | Ihaia   |
|     | acres granted:               | 0:1:0   |
| )   | date:                        | 16 September 1867 (effective) and 25 June<br>1872 (issued)                    |
|     | native plan no:<br>index no: | 2042  |
|     | remarks:                     | situated on corner of High St West and  |
|     | Iemaiks:                     | Domett St   |
|     | -<br>-                       |   |
| 104 | ). )· C                      |   |
| 134 |                              | Crown grant register Taranaki T 10 p 80                                       |
|     | grant no:<br>block name:     | 1666<br>town allotment 14, block 95   |
| 3   | region:                      | Raleigh-West town, Waitara District   |
|     | authorising act:             | NZ Settlements Act 1863 & NZ Settlement                                       |
|     | authorising act.             | Amendment and Continuance Act 1865  |
|     | grantee/s:                   | Amiria Maraina  |
|     | acres granted:               | 0:1:0   |
|     | date:                        | 16 September 1867 (effective) and 25 June                                     |
|     |                              | 1872  |
|     | native plan no:              | 0101  |
| `.  | index no:                    | 2101  |
| 1   | remarks:                     | situated on corner of Parris and Domett<br>Sts                                |
|     |                              |   |
|     |                              |   |
| 135 |                              | Crown grant register Taranaki T 10 p 94                                       |
|     | grant no:                    | 1680  |
|     | block name:                  | town allotment 12, block 101  |
|     | region:                      | Raleigh-West town, Waitara District<br>New Zealand Settlements Act 1863 & New |
|     | authorising act:             | Zealand Settlement Amendment and  |
|     |                              | Continuance Act 1865  |
|     | grantee/s:                   | Tipene Warirki  |
|     | acres granted:               |   |
|     | date:                        | 16 September 1867 (effective) and 25 June                                     |
|     |                              | 1872 (issued)   |
|     | native plan no:<br>index no: | 2115  |
| )   | remarks:                     | situated on corner of Brookes Terrace and                                     |
|     | TOHILTID .                   | Cracroft St   |
|     |                              |   |
|     |                              |   |

dosli ref: 136 Crown grant register Taranaki T 10 p 79 grant no: 1665 block name: town allotment 13, block 95 Raleigh-West town, Waitara District region: authorising act: New Zealand Settlements Act 1863 & New Zealand Settlement Amendment and Continuance Act 1865 grantee/s: Riria acres granted: 0:1:016 September 1867 (effective) and 25 June date: 1872 (issued) native plan no: index no: 2100 remarks: situated on Parris St Crown grant register Taranaki T 10 p 97 137 dosli ref: grant no: 1683 block name: town allotment 6, block 44 Raleigh-West town, Waitara District region: New Zealand Settlements Act 1863 & New authorising act: Zealand Settlement Amendment and Continuance Act 1865 grantee/s: Hemi Pataka 0:1:0 acres granted: 16 September 1867 (effective) and 25 June date: 1872 (issued) native plan no: index no: 2118 remarks: situated on West Quay Crown grant register Taranaki T 10 p 110 138 dosli ref: grant no: 1696 block name: town allotment 1, block 55 region: Raleigh-West town, Waitara District New Zealand Settlements Act 1863 & New authorising act: Zealand Settlement Amendment and Continuance Act 1865 grantee/s: Rewiri acres granted: 0:1:016 September 1867 (effective) and 25 June date: 1872 (issued) native plan no: index no: 2043 situated on corner of Pratt and Domett Sts remarks: 139 dosli ref: Crown grant register Taranaki T 10 p 123 grant no: 1709 town allotment 9, block 64 block name: region: Raleigh-West town, Waitara District authorising act: New Zealand Settlements Act 1863 & New Zealand Settlement Amendment and Continuance Act 1865 grantee/s: Hita Mana

acres granted: 0:1:0 16 September 1867 (effective) and 25 June date: 1872 (issued) native plan no: 2056 index no: remarks: situated on Grey St 140 dosli ref: Crown grant register Taranaki T 10 p 124 grant no: 1710 block name: town allotment 10, block 64 Raleigh-West town, Waitara District region: authorising act: New Zealand Settlements Act 1863 & New Zealand Settlement Amendment and Continuance Act 1865 Makareta grantee/s: acres granted: 0:1:0 16 September 1867 (effective) and 25 June date: ه. غرور، 1872 (issued) native plan no: 2057 index no: situated on Domett St remarks: Crown grant register Taranaki T 10 p 119 141 dosli ref: grant no: 1705 block name: town allotment 11, block 58 Raleigh-West town, Waitara District region: New Zealand Settlements Act 1863 & New authorising act: Zealand Settlement Amendment and Continuance Act 1865 grantee/s: Rawinia te Mere acres granted: 0:1:0 16 September 1867 (effective) and 25 June date: 1872 (issued) native plan no: index no: 2052 situated on corner of Mould and Cameron remarks: Sts 142 Crown grant register Taranaki T 10 p 121 dosli ref: grant no: 1707 block name: town allotment 7, block 64 Raleigh-West town, Waitara District region: New Zealand Settlements Act 1863 & New authorising act: Zealand Settlement Amendment and Continuance Act 1865 Heni Tuniwa grantee/s: acres granted: 0:1:016 September 1867 (effective) and 25 June date: 1872 (issued) native plan no: 2054 index no: remarks: situated on Grey St

143 Crown grant register Taranaki T 10 p 82 dosli ref: grant no: 1668 block name: town allotment 7, block 100 region: Raleigh-West town, Waitara District New Zealand Settlements Act 1863 & New authorising act: Zealand Settlement Amendment and Continuance Act 1865 Parinihi Tukoko grantee/s: acres granted: 0:1:0 16 September 1867 (effective) and 25 June date: 1872 (issued) native plan no: 2103 index no: remarks: situated on Strange St 144 dosli ref: Crown grant register Taranaki T 10 p 122 1708 grant no: block name: town allotment 8, block 64 Raleigh-West town, Waitara District region: authorising act: New Zealand Settlements Act 1863 & New Zealand Settlement Amendment and Continuance Act 1865 grantee/s: Kihirini acres granted: 0:1:0 date: 16 September 1867 (effective) and 25 June 1872 (issued) native plan no: index no: 2055 remarks: situated on Domett St 145 Crown grant register Taranaki T 10 p 93 dosli ref: grant no: 1679 block name: town allotment 11, block 101 Raleigh-West town, Waitara District region: New Zealand Settlements Act 1863 & New authorising act: Zealand Settlement Amendment and Continuance Act 1865 grantee/s: Peti Tarihera acres granted: 0:1:016 September 1867 (effective) and 25 June date: 1872 (issued) native plan no: index no: 2114 situated on Brookes Terrace remarks: 146 Crown grant register Taranaki T 10 p 92 dosli ref: grant no: 1678 block name: town allotment 10, block 101 region: Raleigh-West town, Waitara District authorising act: New Zealand Settlements Act 1863 & New Zealand Settlement Amendment and Continuance Act 1865 grantee/s: Tarihera

0:1:0 acres granted: 16 September 1867 (effective) and 25 June date: 1872 (issued) native plan no: index no: 2113 situated on Brookes Terrace remarks: Crown grant register Taranaki T 10 p 89 147 dosli ref: grant no: 1675 block name: town allotment 7, block 101 Raleigh-West town, Waitara District region: New Zealand Settlements Act 1863 & New authorising act: Zealand Settlement Amendment and Continuance Act 1865 grantee/s: Hinerua 0:1:0acres granted: 16 September 1867 (effective) and 25 June date: 1872 (issued) native plan no: index no: 2110 remarks: situated on Blake St Crown grant register Taranaki T 10 p 227 148 dosli ref: 1813 grant no: town allotment 5, block 32 block name: region: Raleigh-West town, Waitara District New Zealand Settlements Act 1863 & New authorising act: Zealand Settlement Amendment and Continuance Act 1865 grantee/s: Rakera acres granted: 0:1:2 date: 16 September 1867 (effective) and 24 July 1872 (issued) native plan no: index no: 2186 remarks: situated on Broadway 149 dosli ref: Crown grant register Taranaki T 10 p 108 grant no: 1694 block name: town allotment 1, block 52 Raleigh-West town, Waitara District region: authorising act: New Zealand Settlements Act 1863 & New Zealand Settlement Amendment and Continuance Act 1865 Te Ura grantee/s: acres granted: 0:1:2 16 September 1867 (effective) and 25 June date: 1872 (issued) native plan no: index no: 2041 remarks: situated on corner of Pratt St and Broadway

| 150 | <pre>dosli ref:<br/>grant no:<br/>block name:<br/>region:<br/>authorising act:<br/>grantee/s:<br/>acres granted:<br/>date:<br/>native plan no:<br/>index no:<br/>remarks:</pre> | Crown grant register Taranaki T 10 p 219<br>1805<br>town allotment 4, block 6<br>Raleigh-West town, Waitara District<br>New Zealand Settlements Act 1863 & New<br>Zealand Settlement Amendment and<br>Continuance Act 1865<br>Mere Harawira<br>0:1:0<br>16 September 1867 (effective) and 24 July<br>1872 (issued)<br>2178<br>situated on Cracroft St |
|-----|---|---|
|     | dosli ref:<br>grant no:<br>block name:<br>region:<br>authorising act:   | Crown grant register Taranaki T 10 p 220<br>1806<br>town allotment 5, block 6<br>Raleigh-West town, Waitara District<br>New Zealand Settlements Act 1863 & New<br>Zealand Settlement Amendment and<br>Continuance Act 1865  |
| 9   | <pre>grantee/s:<br/>acres granted:<br/>date:<br/>native plan no:<br/>index no:<br/>remarks:</pre>   | Matiaha Kapu<br>0:1:0<br>16 September 1867 (effective) and 24 July<br>1872 (issued)<br>2179<br>situated on Blake St   |
| 152 | <pre>dosli ref:<br/>grant no:<br/>block name:<br/>region:<br/>authorising act:<br/>grantee/s:<br/>acres granted:<br/>date:<br/>native plan no:<br/>index no:<br/>remarks:</pre> | Crown grant register Taranaki T 10 p 83<br>1669<br>town allotment 1, block 101<br>Raleigh-West town, Waitara District<br>NZ Settlements Act 1863 & NZ Settlement<br>Amendment and Continuance Act 1865<br>Roka Hoera<br>0:1:0<br>16 September 1867 (effective) and 25 June<br>1872 (issued)<br>2104<br>situated on corner of Parris and Blake Sts     |
| 153 | <pre>dosli ref:<br/>grant no:<br/>block name:<br/>region:<br/>authorising act:<br/>grantee/s:<br/>acres granted:</pre>  | Crown grant register Taranaki T 10 p 161<br>1747<br>town allotment 6, block 95<br>Raleigh-West town, Waitara District<br>New Zealand Settlements Act 1863 & New<br>Zealand Settlement Amendment and<br>Continuance Act 1865<br>Huhana<br>0:1:0  |

16 September 1867 (effective) and 25 June date: 1872 (issued) native plan no: 2094 index no: situated on Domett St remarks: 154 dosli ref: Crown grant register Taranakai T 10 p 156 grant no: 1742 block name: town allotment 1, block 95 region: Raleigh-West town, Waitara District New Zealand Settlements Act 1863 & New authorising act: Zealand Settlement Amendment and Continuance Act 1865 grantee/s: Wi te Arei acres granted: 0:1:0date: 16 September 1867 (effective) and 25 June ) 1872 (issued) native plan no: index no: 2089 remarks: situated on corner on McLean and Grey Sts 155 Crown grant register Taranaki T 10 p 158 dosli ref: 1744 grant no: town allotment 3, block 95 block name: region: Raleigh-West town, Waitara District authorising act: New Zealand Settlements Act 1863 & New Zealand Settlement Amendment and Continuance Act 1865 Karepa te Whetu grantee/s: acres granted: 0:1:0 16 September 1867 (effective) and 25 June date: 1872 (issued) native plan no: index no: 2091 remarks: situated on Grey St. 156 Crown grant register Taranaki T 10 p 157 dosli ref: 1743 grant no: town allotment 2, block 95 block name: Raleigh-West town, Waitara District region: authorising act: New Zealand Settlements Act 1863 & New Zealand Settlement Amendment and Continuance Act 1865 grantee/s: Rakapa acres granted: 0:1:0 16 September 1867 (effective) and 25 June date: 1872 (issued) native plan no: index no: 2090 situated on corner of McLean and Domett remarks: Sts

|            |   | 20  |
|------------|---|---|
| <b>157</b> | <pre>dosli ref:<br/>grant no:<br/>block name:<br/>region:<br/>authorising act:<br/>grantee/s:<br/>acres granted:<br/>date:<br/>native plan no:<br/>index no:<br/>remarks:</pre> | Crown grant register Taranaki T 10 p 162<br>1748<br>town allotment 7, block 95<br>Raleigh-West town, Waitara District<br>New Zealand Settlements Act 1863 & New<br>Zealand Settlement Amendment and<br>Continuance Act 1865<br>Mere Teira<br>0:1:0<br>16 September 1867 (effective) and 25 June<br>1872 (issued)<br>2095<br>situated on Grey St |
|            | dosli ref:<br>grant no:<br>block name:<br>region:<br>authorising act:   | Crown grant register Taranaki T 10 p 159<br>1745<br>town allotment 4, block 95<br>Raleigh-West town, Waitara District<br>New Zealand Settlements Act 1863 & New<br>Zealand Settlement Amendment and<br>Continuance Act 1865   |
| 9          | <pre>grantee/s:<br/>acres granted:<br/>date:<br/>native plan no:<br/>index no:<br/>remarks:</pre>   | Katene<br>0:1:0<br>16 September 1867 (effective) and 25 June<br>1872 (issued)<br>2092<br>situated on Domett St  |
| <b>159</b> | dosli ref:<br>grant no:<br>block name:<br>region:<br>authorising act:   | Crown grant register Taranaki T 10 p 221<br>1807<br>town allotment 6, block 6<br>Raleigh-West town, Waitara District<br>New Zealand Settlements Act 1863 & New<br>Zealand Settlement Amendment and<br>Continuance Act 1865  |
|            | <pre>grantee/s:<br/>acres granted:<br/>date:<br/>native plan no:<br/>index no:<br/>remarks:</pre>   | Heni Tipene<br>0:1:0<br>16 September 1867 (effective) and 24 July<br>1872 (issued)<br>2180<br>situated on Cracroft St   |
| 160        | <pre>dosli ref:<br/>grant no:<br/>block name:<br/>region:<br/>authorising act:<br/>granteo(s:</pre>   | Crown grant register Taranaki T 10 p 232<br>1818<br>town allotment 11, block 61<br>Raleigh-West town, Waitara District<br>New Zealand Settlements Act 1863 & New<br>Zealand Settlement Amendment and<br>Continuance Act 1865<br>Teraipene   |
|            | grantee/s:  | terathene   |

0:1:0 acres granted: 16 September 1867 (effective) and 24 July date: 1872 (issued) native plan no: 2191 index no: remarks: situated on corner of Cracroft and Cameron Sts Crown grant register Taranaki T 10 p 233 161 dosli ref: grant no: 1819 block name: town allotment 8, block 90 Raleigh-West town, Waitara District region: New Zealand Settlements Act 1863 & New authorising act: Zealand Settlement Amendment and Continuance Act 1865 Hotene grantee/s: 0:1:4 acres granted: 16 September 1867 (effective) and 24 July date: يسار لمار 1872 (issued) native plan no: index no: 2192 remarks: situated on West Quay 162 dosli ref: Crown grant register Taranaki T 10 p 234 grant no: 1820 block name: town allotment 6, block 98 Raleigh-West town, Waitara District region: New Zealand Settlements Act 1863 & New authorising act: Zealand Settlement Amendment and Continuance Act 1865 grantee/s: Rai Wati 0:1:2 acres granted: date: 16 September 1867 (effective) and 24 July 1872 (issued) native plan no: index no: 2193 remarks: situated between Warre St and West Quay 163 Crown grant register Taranaki T 10 p 223 dosli ref: 1809 grant no: block name: town allotment 8, block 6 Raleigh-West town, Waitara District region: New Zealand Settlements Act 1863 & New authorising act: Zealand Settlement Amendment and Continuance Act 1865 grantee/s: Honehira acres granted: 0:1:0date: 16 September 1867 (effective) and 24 July 1872 (issued) native plan no: index no: 2182 situated on Cracroft St remarks:

164 Crown grant register Taranaki T 10 p 84 dosli ref: grant no: 1670 block name: town allotment 2, block 101 Raleigh-West town, Waitara District region: authorising act: New Zealand Settlements Act 1863 & New Zealand Settlement Amendment and Continuance Act 1865 grantee/s: Rahira 0:1:0 acres granted: 16 September 1867 (effective) and 25 June date: 1872 (issued) native plan no: index no: 2105 remarks: situated on corner of Parris and Cracroft Sts 165dosli ref: Crown grant register Taranaki T 10 p 88 grant no:-1674 block name: town allotment 6, block 101 Raleigh-West town, Waitara District region: New Zealand Settlements Act 1863 & New authorising act: Zealand Settlement Amendment and Continuance Act 1865 Te Retiu grantee/s: acres granted: 0:1:0 date: 16 September 1867 (effective) and 25 June 1872 (issued) native plan no: 2109 index no: remarks: situated on Cracroft St 166 Crown grant register Taranaki T 10 p 216 dosli ref: grant no: 1802 town allotment 1, block 6 block name: Raleigh-West town, Waitara District region: New Zealand Settlements Act 1863 & New authorising act: Zealand Settlement Amendment and Continuance Act 1865 Waari grantee/s: acres granted: 0:1:0 date: 16 September 1867 (effective) and 24 July 1872 (issued) native plan no: index no: 2175 remarks: situated on corner of Blake St and Battiscombe Terrace 167 dosli ref: Crown grant register Taranaki T 10 p 222 grant no: 1808 block name: town allotment 7, block 6 Raleigh-West town, Waitara District region: New Zealand Settlements Act 1863 & New authorising act: Zealand Settlement Amendment and

Continuance Act 1865 grantee/s: Pani Tipene acres granted: 0:1:0 16 September 1867 (effective) and 24 July date: 1872 (issued) native plan no: index no: 2181 remarks: situated on Blake St 168 Crown grant register Taranaki T 10 p 230 dosli ref: grant no: 1816 town allotment 2, block 52 block name: Raleigh-West town, Waitara District region: authorising act: New Zealand Settlements Act 1863 & New Zealand Settlement Amendment and Continuance Act 1865 grantee/s: Rupuha acres granted: 0:1:2 date: 16 September 1867 (effective) and 24 July 1872 (issued) native plan no: index no: 2189 remarks: situated on corner of Pratt and Domett Sts 169 dosli ref: Crown grant register Taranaki T 10 p 235 grant no: 1821 block name: town allotment 9, block 106 Raleigh-West town, Waitara District region: New Zealand Settlements Act 1863 & New authorising act: Zealand Settlement Amendment and Continuance Act 1865 Paneiri Tope grantee/s: acres granted: 0:1:0 date: 16 September 1867 (effective) and 24 July 1872 (issued) native plan no: index no: 2194 remarks: situated on corner of Domett and Brookes Terrace 170 dosli ref: Crown grant register Taranaki T 10 p 229 grant no: 1815 block name: town allotment 11 and 12, block 65 region: Raleigh-West town, Waitara District New Zealand Settlements Act 1863 & New authorising act: Zealand Settlement Amendment and Continuance Act 1865 Tamati Raru grantee/s: 0:2:0 (0:1:0 and 0:1:0 respectively) acres granted: 16 September 1867 (effective) and 24 July date: 1872 (issued) native plan no: 2188 index no:

()

remarks: situated on corners of Cameron St, Domett St and West Quay Crown grant register Taranaki T 10 p 231 171 dosli ref: grant no: 1817 block name: town allotment 6, block 52 region: Raleigh-West town, Waitara District New Zealand Settlements Act 1863 & New authorising act: Zealand Settlement Amendment and Continuance Act 1865 grantee/s: Ariwia Matiaha acres granted: 0:1:2 date: 16 September 1867 (effective) and 24 July 1872 (issued) native plan no: 2190 index no: remarks: situated on Browne St .... 172 dosli ref: Crown grant register Taranaki T 10 p 228 grant no: 1814 block name: town allotment 11, block 42 Raleigh-West town, Waitara District region: authorising act: New Zealand Settlements Act 1863 & New Zealand Settlement Amendment and Continuance Act 1865 grantee/s: Retimana acres granted: 0:1:0 16 September 1867 (effective) and 24 July date: 1872 (issued) native plan no: index no: 2187 remarks: situated on corner of Browne and Pratt Sts 173 dosli ref: Crown grant register Taranaki T 10 p 95 grant no: 1681 town allotment 1, block 2, town allotment block name: 2 and block 9 Raleigh-East town, Waitara-East District region: New Zealand Settlements Act 1863 & New authorising act: Zealand Settlement Amendment and Continuance Act 1865 grantee/s: Watene Tapu acres granted: 0:1:0 and 0:1:0 16 September 1867 (effective) and 25 June date: 1872 (issued) native plan no: index no: 2116 remarks: situated on the corner of Waihi Rd and Leslie St situated on the corner of Atkinson and Mouatt St

WAITARA-EAST DISTRICT

5.

174 dosli ref: Crown grant register Taranaki T 13 p 17 grant no: 2353 block name: rural allotment 62 Waitara-East District region: New Zealand Settlements Act 1863 & New authorising act: Zealand Settlement Amendment and Continuance Act 1865 grantee/s: Teira Manuaka, Neta Teira, Pipi Teira, Mere Teira, Karo Temira, Parete and Mere Tarra? acres granted: 113:3:4, excepting and reserving the Karaka Rd of the clear width of 100 links through the same - 3:3:4 acres (60:0:0, 5:0:0, 10:0:0, 5:0:0, 5:0:0, 10:0:0, 5:0:0 and 10:0:0 acres to each grantee respectively) date: 12 April 1877 native plan no: index no: 2743 remarks: situated on Waitara River dosli ref: Crown grants register 7 T p 214 grant no: 1050 block name: rural allotment 57 region: Waitara-East District authorising act: New Zealand Settlements Act 1863 & New Zealand Settlement Amendment and Continuance Act 1865 grantee/s: Rai Hopkinson (of New Plymouth) acres granted: 5:0:3 4 November 1870 date: native plan no: index no: 1437 remarks: 176 dosli ref: Crown grant register Taranaki T 13 p 15 grant no: 2351 block name: rural allotment 49 Waitara-East District region: New Zealand Settlements Act 1863 & New authorising act: Zealand Settlement Amendment and Continuance Act 1865 Rewiri Kaiuri, Apenere Kaiuri, Rakapa grantee/s: Kaiuri and More Whatu (of Waitara, Taranaki) 60:0:0 (40:0:0, 5:0:0, 5:0:0 and 10:0:0) acres granted: date: 12 April 1877 native plan no: 2740 index no:

|         |   | . 04  |
|---------|---|---|
|         | remarks:  | situated on Karaka Rd   |
| 177     | dosli ref:<br>grant no:<br>block name:<br>region:<br>authorising act:             | Crown grant register Taranaki T 13 p 16<br>2352<br>rural allotment 50 and 51<br>Waitara-East District<br>New Zealand Settlements Act 1863 & New<br>Zealand Settlement Amendment and<br>Continuance Act 1865 |
|         | grantee/s:  | Hoera te Ngahura, Roka Hoera, Apiae Wera,<br>Te Retiu Tamiaka, Peti Puhi, Maraea Katene<br>and Wi Tamihana Katene (of Waitara,<br>Taranaki)   |
|         | acres granted:  | 22:2:23 and 37:3:21 (20:0:0, 10:0:0,<br>5:0:0, 5:0:0, 10:0:0, 5:0:0 and 5:0:0<br>acres to each grantee respectively)  |
| ()<br>- | date:<br>native plan no:<br>index no:<br>remarks:                                 | 12 April 1877<br>2741<br>situated on Ngatimaru Rd   |
|         |   | situated on Ngatimaru ku  |
| 178     | dosli ref:<br>grant no:   | Crown grant register Taranaki T 13 p 23<br>2359   |
| 3       | block name:<br>region:<br>authorising act:  | rural allotment 74<br>Waitara-East District<br>New Zealand Settlements Act 1863 & New<br>Zealand Settlement Amendment and<br>Continuance Act 1865   |
|         | grantee/s:  | Piripi Tana, Raniera Piripi, Mata<br>Whareaupaki and Wi Wikitoa (of Waitara,<br>Taranaki)   |
|         | acres granted:  | 35:3:0 (20:0:0, 5:0:0, 5:0:0 and 5:0:0 acres to each grantee respectively)  |
| 0       | date:<br>native plan no:<br>index no:<br>remarks:                                 | 12 April 1877<br>2749<br>situated on Karaka Rd  |
|         |   |   |
| 179     | dosli ref:<br>grant no:<br>block name:<br>region:<br>authorising act:             | Crown grants register 7 T p 211<br>1047<br>rural allotment 54<br>Waitara-East District<br>New Zealand Settlements Act 1863 & New<br>Zealand Settlement Amendment and<br>Continuance Act 1865                |
|         | grantee/s:<br>acres granted:<br>date:<br>native plan no:<br>index no:<br>remarks: | Mere Rangikakaia, (of Waitara)<br>5:0:3<br>4 November 1870<br>1434  |
|         | L'UNILL'ND .  |   |

180 Crown grant register Taranaki T 13 p 18 dosli ref: grant no: 2354 block name: rural allotment 63 Waitara-East District region: New Zealand Settlements Act 1863 & New authorising act: Zealand Settlement Amendment and Continuance Act 1865 grantee/s: Te Retimana Taikehu, Hariata Retimana, Makareta Retimana, Rawinia te Huia and Matiaha te Miti (of Waitara, Taranaki) 96:0:3 (60:0:0, 10:0:0, 5:0:0, 10:0:0 and acres granted: 10:0:0 acres to each grantee respectively) date: 12 April 1877 native plan no: 2744 index no: situated on Ngatimaru Rd remarks: 181 dosli ref: Crown grant register Taranaki T 8 p 67 1153 grant no: rural allotment 48 block name: region: Waitara-East District authorising act: New Zealand Settlements Act 1863 & New Zealand Settlement Amendment and Continuance Act 1865 grantee/s: Hotene Pukekaikaia, Katene Hotene, Karo Hotene, Huhana Hotene and Kara Amotu acres granted: 91:2:3, excepting and reserving a portion of the Manukorihi Rd and a road of the clear width of 100 links through the same - 2:2:14 acres (60:0:0, 5:0:0, 10:0:0, 5:0:0 and 5:0:0 acres to each grantee resectively) date: 22 October 1866 (effective) and 18 May 1871 (issued) native plan no: index no: 1430 situated between Karaka Rd and Waitara remarks: River 182 dosli ref: Crown grant register Taranaki T 13 p 177 grant no: 2550 block name: rural allotment 61 Waitara-East District region: New Zealand Settlements Act 1863 & New authorising act: Zealand Settlement Amendment and Continuance Act 1865 grantee/s: William Jenningham Piri Kawau, Riwai te Ahu and Ruihi Matena (of Waitara, Taranaki) acres granted: 25:0:33 (15:0:0, 5:0:0 and 5:0:0 acres to each grantee respectively) date: 16 May 1877 native plan no: index no: 2742

183 Crown grant register Taranaki T 13 p 25 dosli ref: grant no: 2361 block name: rural allotment 78 Waitara-East District region: New Zealand Settlements Act 1863 & New authorising act: Zealand Settlement Amendment and Continuance Act 1865 grantee/s: Wi te Ahoaho, Wi Piti te Rawhi, Ani Piti and Ruruhira (of Waitara, Taranaki) acres granted: 14:0:12 (5:0:0, 5:0:0, 2:0:0 and 2:0:0 acres to each grantee respectively) 12 April 1877 date: native plan no: 2751 index no: remarks: situated on Ngatimaru Rd 184 dosli ref: Crown grants register 7 T p 212 grant no: 1048 block name: rural allotment 55 Waitara-East District region: New Zealand Settlements Act 1863 & New authorising act: Zealand Settlement Amendment and Continuance Act 1865 grantee/s: Patumakariri (of Waitara) acres granted: 5:0:3 date: 4 November 1870 native plan no: 1435 index no: remarks: 185 dosli ref: Crown grant register Taranaki T 13 p 7 grant no: 2343 rural allotment 42 block name: region: Waitara-East District New Zealand Settlements Act 1863 & New authorising act: Zealand Settlement Amendment and Continuance Act 1865 grantee/s: Teira Manuka (of Waitara, Taranaki) acres granted: 20:0:0 date: 12 April 1877 native plan no: index no: 2732 remarks: situated on Waipapa River 186 dosli ref: Crown grant register Taranaki T 13 p 20 grant no: 2356 rural allotment 67 block name: region: Waitara-East District New Zealand Settlements Act 1863 & New authorising act:

Zealand Settlement Amendment and

66

situated on Ngatimaru Rd

remarks:

Continuance Act 1865 grantee/s: Rona Mingarapa, Maraina Kuratopi, Ramari Rona, Hematina Rona, Watarore, Makareta te Awhinga and Makareto Hinewhona 66:1:17 (6:0:0, 10:0:0, 5:0:0, 5:0:0, 10:0:0, 10:0:0, 10:0:0 and 20:0:0 acres to each acres granted: grantee respectively) 12 April 1877 date: native plan no: index no: 2746 remarks: situated on Ngatimaru Rd Crown grant register Taranaki T 13 p 14 187 dosli ref: 2350 grant no: block name: rural allotment 46 region: Waitara-East District New Zealand Settlements Act 1863 & New authorising act: Zealand Settlement Amendment and Continuance Act 1865 grantee/s: We te Arei, Karipa, Ani Karipa, Rakapa Poi, Himiona te Oke and Riti Porikapa (of Waitara, Taranaki) 33:0:32 (5:0:0, 5:0:0, 5:0:0, 10:0:0, 2:0:0 and 5:0:0 acres to each grantee acres granted: respectively) 12 April 1877 date: native plan no: index no: 2739 remarks: situated on corner of Waipapa and Karaka Rds 188 Crown grant register Taranaki T 13 p 6 dosli ref: grant no: 2342 block name: rural allotment 37 Waitara-East District region: New Zealand Settlements Act 1863 & New authorising act: Zealand Settlement Amendment and Continuance Act 1865 Hemi Pataka (of Waitara, Taranaki) grantee/s: 16:2:6, excepting and reserving the Waihi acres granted: Rd of the clear width of 100 links through the same - 1:0:16 date: 12 April 1877 native plan no: index no: 2731 remarks: situated on Waihi Rd 189 dosli ref: Crown grant register Taranaki T 13 p 22 grant no: 2358 rural allotment 73 block name: Waitara-East District region: New Zealand Settlements Act 1863 & New authorising act: Zealand Settlement Amendment and

Continuance Act 1865 Tipene Warihi, Heni Tipene Warihi, Wiera grantee/s: Warihi and Hori Taroa (of Waitara, Taranaki) 25:0:24 (10:0:0, 5:0:0, 5:0:0 and 5:0:0 acres granted: acres to each grantee respectively) 12 April 1877 date: native plan no: 2748 index no: remarks: situated on Karaka Rd Crown grant register Taranaki T 13 p 19 190 dosli ref: grant no: 2355 block name: rural allotment 64 Waitara-East District region: New Zealand Settlements Act 1863 & New authorising act: Zealand Settlement Amendment and Continuance Act 1865 Mary Brown, Charles Brown and Sarah Brown grantee/s: (half castes of Waitara, Taranaki) 15:0:3 (5:0:0, 5:0:0 and 5:0:0 acres to acres granted: each grantee respectively) 12 April 1877 date: native plan no: index no: 2745 situated on Ngatimaru Rd remarks: 191 dosli ref: Crown grant register Taranaki T 13 p 21 grant no: 2357 rural allotment 69 block name: region: Waitara-East District New Zealand Settlements Act 1863 & New authorising act: Zealand Settlement Amendment and Continuance Act 1865 Paranihi Tukoko, Hoana Mamae, Wi Ari, Tarihira te Piki and Peti Tarihira (of grantee/s: Waitara, Taranaki) 55:3:39 (25:0:0, 10:0:0, 5:0:0, 10:0:0 and acres granted: 5:0:0 acres to each grantee respectively) date: 12 April 1877 native plan no: index no: 2747 remarks: situated on Karaka Rd 192 Crown grant register Taranaki T 8 p 66 dosli ref: grant no: 1152 block name: rural allotment 45 Waitara-East District region: New Zealand Settlements Act 1863 & New authorising act: Zealand Settlement Amendment and Continuance Act 1865 Te Herewini and Kara Hinewhona (of grantee/s: Waitara, Taranaki)

17:3:2 (7:0:0 and 10:0:0 acres to each acres granted: grantee respectively) 22 October 1866 (effective) and 18 May date: 1871 (issued) native plan no: 1429 index no: remarks: situated on Waipapa Rd 193 dosli ref: Crown grant register Taranaki T 8 p 59 1145 grant no: block name: rural allotment 65 Waitara-East District region: authorising act: New Zealand Settlements Act 1863 & New Zealand Settlement Amendment and Continuance Act 1865 Raimapaha Wati, Newton Wati and Tari Wati grantee/s: (of Dunedin, Otago) acres granted: 20:0:0 (10:0:0, 5:0:0 and 5:0:0 acres to each grantee respectively) date: 22 October 1866 (effective) and 18 May 1871 (issued) native plan no: index no: 1422 remarks: situated on corner of Ngatimaru and unnamed roads dosli ref: Crown grant register Taranaki T 13 p 13 2349 grant no: block name: rural allotment 43 Waitara-East District region: authorising act: New Zealand Settlements Act 1863 & New Zealand Settlement Amendment and Continuance Act 1865 Te Rangihaemata, Pirihera Tipene, Warihi grantee/s: Tipene, Romi Tipene and Mata Rangiwakawaia acres granted: 35:2:8 (10:0:0, 10:0:0, 5:0:0, 5:0:0 and 5:0:0 acres to each grantee respectively) date: 22 October 1866 (effective) and 12 April 1877 (issued) native plan no: index no: 2738 remarks: situated on corner of Waipapa and Ngatimaru Rds Crown grants register 7 T p 215 195 dosli ref: grant no: 1051 block name: rural allotment 58 Waitara-East District region: authorising act: New Zealand Settlements Act 1863 & New Zealand Settlement Amendment and Continuance Act 1865 Maraea Chadwick (of Tikorangi) grantee/s: acres granted: 5:0:3

date: 4 November 1870 native plan no: index no: 1438 remarks: Crown grant register Taranaki T 13 p 11 196 dosli ref: grant no: 2347 rural allotment 36 block name: Waitara-East District region: New Zealand Settlements Act 1863 & New authorising act: Zealand Settlement Amendment and Continuance Act 1865 grantee/s: Epiha Tupoki and Kataraina Tupoki (of Waitara, Taranaki) 17:0:0, excepting and reserving the Waihi acres granted: Rd of the clear width of 100 links through the same - 0:3:13 acre (10:0:0 and 5:0:0 acres to each grantee respectively) 12 April 1877 date: native plan no: index no: 2736 remarks: 197 dosli ref: Crown grant register Taranaki T 13 p 10 grant no: 2346 block name: rural allotment 35 Waitara-East District region: New Zealand Settlements Act 1863 & New authorising act: Zealand Settlement Amendment and Continuance Act 1865 grantee/s: Hita Mana and Reta Roka (of Waitara, Taranaki) acres granted: 16:3:2, excepting and reserving the Waihi Rd of the clear width of 100 links through the same - 0:2:27 acres (5:0:0 and 10:0:0 acres to each grantee respectively) 12 April 1877 date: native plan no: index no: 2735 remarks: dosli ref: 198 Crown grant register Taranaki T 8 p 61 1147 grant no: block name: rural allotment 68 region: Waitara-East District authorising act: New Zealand Settlements Act 1863 & New Zealand Settlement Amendment and Continuance Act 1865 Pene Te Puhi, Makareta Pene, Ngana Pene, grantee/s: Metapere Pene and Mere Hare (of Waitara, Taranaki) 31:1:9 (10:0:0, 5:0:0, 5:0:0, 5:0:0 and acres granted: 5:0:0 acres to each grantee respectively)

|     |   | 71   |
|-----|---|--|
|     | date:<br>native plan no:<br>index no:<br>remarks:   | 22 October 1866 (effective) and 18 May<br>1871 (issued)<br>1424<br>situated on Ngatimaru Rd  |
| 199 | <pre>dosli ref: grant no: block name: region: authorising act: grantee/s:</pre>                     | Crown grant register Taranaki T 13 p 9<br>2345<br>rural allotment 34<br>Waitara-East District<br>New Zealand Settlements Act 1863 & New<br>Zealand Settlement Amendment and<br>Continuance Act 1865<br>Ihaia Kirikumara, Hariata, Hematini and   |
| -   | <pre>acres granted:<br/>date:<br/>native plan no:<br/>index no:<br/>remarks:</pre>                  | Retimana Anaru (of Waitara, Taranaki)<br>103:0:13, excepting and reserving the<br>Waihi Rd of the clear width of 100 links<br>through the same - 3:0:13 acres (75:0:0,<br>10:0:0, 10:0:0 and 5:0:0 acres to each<br>grantee respectively)<br>22 October 1866 (effective) and 12 April<br>1877 (issued)<br>2734 |
| 200 | <pre>dosli ref:<br/>grant no:<br/>block name:<br/>region:<br/>authorising act:</pre>                | situated on Puketapu Rd<br>Crown grants register 7 T p 213<br>1049<br>rural allotment 56<br>Waitara-East District<br>New Zealand Settlements Act 1863 & New<br>Zealand Settlement Amendment and<br>Continuance Act 1865  |
| 0   | <pre>grantee/s:<br/>acres granted:<br/>date:<br/>native plan no:<br/>index no:<br/>remarks:</pre>   | Epiha te Hoko (of Waitara)<br>5:0:3<br>4 November 1870<br>1436   |
| 201 | <pre>dosli ref:<br/>grant no:<br/>block name:<br/>region:<br/>authorising act:<br/>grantee/s:</pre> | Crown grant register Taranaki T 8 p 65<br>1151<br>rural allotment 44<br>Waitara-East District<br>New Zealand Settlements Act 1863 & New<br>Zealand Settlement Amendment and<br>Continuance Act 1865<br>Harewira and Mere Pohe (of Waitara,   |
|     | acres granted:<br>date:   | Taranaki)<br>15:3:17 (5:0:0 and 10:0:0 acres to each<br>grantee respectively)<br>22 October 1866 (effective) and 18 May<br>1871 (issued)   |

native plan no: index no: 1428 remarks: situated on corner of Waipapa and Ngatimaru Rds 202 dosli ref: Crown grants register T 7 p 216 grant no: 1052 block name: rural allotment 59 region: Waitara-East District New Zealand Settlements Act 1863 & New authorising act: Zealand Settlement Amendment and Continuance Act 1865 grantee/s: Kara Mikia (of Waitara) acres granted: 5:1:13 4 November 1870 date: native plan no: index no: 1439 remarks: \_ situated on Ngatimaru Rd 203 dosli ref: Crown grant register Taranaki T 13 p 24 grant no: 2360 block name: rural allotment 77. Waitara-East District region: authorising act: New Zealand Settlements Act 1863 & New Zealand Settlement Amendment and Continuance Act 1865 grantee/s: Wi Kingi te Kaponga, Wi Piti te Kaponga, Emera Rihiana, Watene Taungatara, Hemi Watene and Rihiana Tawhanga (of Waitara, Taranaki) 30:0:0 (5:0:0, 5:0:0, 5:0:0, 5:0:0, 5:0:0 acres granted: and 5:0:0 acres to each grantee respectively) date: 12 April 1877 native plan no: index no: 2750 remarks: situated on Ngatimaru Rd 204 dosli ref: Crown grant register Taranaki T 17 p 226 grant no: 3599 block name: sections 71 and 72 Waitara-East District region: West Coast Settlement (North Island) Act authorising act: 1880 and West Coast Settlement Reserves Act 1881 grantee/s: Hotene, Paora, Hahopa, Ngahau, Ngaupaka Hakopa, Ngahoro and Hera te Kura, as tenants in common 34:3:25 acres granted: date: 20 November 1883 native plan no: 4019 index no: remarks: inalienable by sale or by lease for a

longer period than 21 years, or by mortgage, except with the consent of the Governor being previously obtained م بد د ا 205 dosli ref: Crown grant register T 7 p 217 grant no: 1053 block name: rural allotment 60 Waitara-East District region: New Zealand Settlements Act 1863 & New authorising act: Zealand Settlement Amendment and Continuance Act 1865 grantee/s: Rawiri Rauponga (of Waitara) acres granted: 10:0:13 date: 4 November 1870 native plan no: 1440 index no: remarks: situated on Ngatimaru Rd 206 Crown grants register 7 T p 208 dosli ref: 1044 grant no: block name: rural allotment 47 region: Waitara-East District New Zealand Settlements Act 1863 & New authorising act: Zealand Settlement Amendment and Continuance Act 1865 grantee/s: Mata Rua Ahuroa and Rai Waka (of Waitara) 5:2:5 acres granted: 4 November 1870 date: native plan no: 1431 index no: situated on corner of Manukorihi and remarks: Karaka roads 207 dosli ref: Crown grant register Taranaki T 8 p 64 grant no: 1150 block name: rural allotment 76 Waitara-East District region: New Zealand Settlements Act 1863 & New authorising act: Zealand Settlement Amendment and Continuance Act 1865 grantee/s: Pita Hongihongi, Horima Peopeo, Roihi Peopeo, Renata Kauereia, Pita Maka, Wi Ruka and Peti Rangikaumatua (of Waitara, Taranaki) acres granted: 32:0:0 (5:0:0, 5:0:0, 2:0:0, 5:0:0, 5:0:0, 5:0:0 amd 5:0:0 acres to each grantee respectively) date: 22 October 1866 (effective) and 18 May 1871 (issued) native plan no: index no: 1427 remarks: situated on Ngatimaru Rd

208 Crown grants register 7 T p 209 dosli ref: grant no: 1045 rural allotment 52 block name: region: Waitara-East District New Zealand Settlements Act 1863 & New authorising act: Zealand Settlement Amendment and Continuance Act 1865 Hemi Pataka (of Waitara) grantee/s: acres granted: 50:0:0 4 November 1870 date: native plan no: 1432 index no: remarks: situated on Waipapa river 209 Crown grant register Taranaki T 8 p 62 dosli ref: grant no: 1148 block name: rural allotment 70 Waitara-East District region: -New Zealand Settlements Act 1863 & New authorising act: Zealand Settlement Amendment and Continuance Act 1865 Tamati Tiraurau, Kataraina Hinerua and grantee/s: Karena te Wharangi (of Waitara, Taranaki) 100:0:32, excepting and reserving a road acres granted: of the clear width of 50 links through the same - 0:0:32 acre (75:0:0, 20:0:0 and 5:0:0 acres to each grantee respectively) 22 October 1866 (effective) and 18 May date: 1871 (issued) native plan no: index no: 1425 situated on Karaka Rd remarks: 210 dosli ref: Crown grant register Taranaki T 13 p 12 grant no: 2348 rural allotment 41 block name: Waitara-East District region: New Zealand Settlements Act 1863 & New authorising act: Zealand Settlement Amendment and Continuance Act 1865 grantee/s: Ropoama te One, Neta Ropoama, Ruta Wetiriki, Ropoama Patukakariki, Tamati Raru, Te Ura Kawa, Rupuha, Ropoama Poua and Rawiri Kepa 112:0:0 (20:0:0, 10:0:0, 5:0:0, 20:0:0, acres granted: 10:0:0, 7:0:0, 10:0:0, 10:0:0 and 20:0:0 acres to each grantee respectively) 22 October 1866 (effective) and 12 April date: 1877 (issued) native plan no: index no: 2737 remarks: situated on Waipapa and Puketapu Rds

211 dosli ref: Crown grant register Taranaki T 8 p 63 grant no: 1149 block name: rural allotment 75 Waitara-East District region: authorising act: New Zealand Settlements Act 1863 & New Zealand Settlement Amendment and Continuance Act 1865 Hone Pumipi, Pera Pumipi, Pumipi, Hera Pumipi, Hori Pumipi and Haimona Tapapawai grantee/s: (of Waitara, Taranaki) acres granted: 26:1:13 (10:0:0, 2:0:0, 5:0:0, 5:0:0, 2:0:0 and 2:0:0 acres to each grantee respectively) date: 22 October 1866 (effective) and 18 May 1871 (issued) native plan no: index no: 1426 remarks: situated on Ngatimaru Rd 212 Crown grant register Taranaki T 8 p 60 dosli ref: 1146 grant no: block name: rural allotment 66 region: Waitara-East District New Zealand Settlements Act 1863 & New authorising act: Zealand Settlement Amendment and Continuance Act 1865 grantee/s: Parinihi Tiwhona and Kihirini (of Waitara, Taranaki) 15:0:0 (10:0:0 and 5:0:0 acres to each acres granted: grantee respectively) date: 22 October 1866 (effective) and 18 May 1871 (issued) native plan no: index no: 1423 remarks: 213 dosli ref: Crown grant register Taranaki T 13 p 8 grant no: 2344 block name: rural allotment 79 Waitara-East District region: authorising act: New Zealand Settlements Act 1863 & New Zealand Settlement Amendment and Continuance Act 1865 grantee/s: Paranihi (of Waitara, Taranaki) acres granted: 5:0:30 12 April 1877 date: native plan no: index no: 2733 remarks: situated on Ngatimaru Rd dosli ref: Crown grants register 7 T p 210 grant no: 1046 rural allotment 53 block name:

| region:          | Waitara-East District                      |
|------------------|--|
| authorising act: | New Zealand Settlements Act 1863 & New     |
| ·                | Zealand Settlement Amendment and           |
|                  | Continuance Act 1865                       |
| grantee/s:       | Heremaia Paora and Hone Paora (of Waitara) |
| acres granted:   | 6:2:30                                     |
| date:            | 4 November 1870                            |
| native plan no:  |  |
| index no:        | 1433                                       |
| remarks:         | situated on Waipapa river                  |
|                  |  |

 $\bigcirc$ 

**.** 

Ĩ)

#### WAITARA-WEST DISTRICT

<u>6.</u>

215 dosli ref: Crown grant register Taranaki T 11 p 61 grant no: 1897 block name: rural allotment 128 (Puketapu block) Waitara-West District region: New Zealand Settlements Act 1863 & New authorising act: Zealand Settlement Amendment and Continuance Act 1865 grantee/s: Ihaia Taiwhanga, Heta Ihaia, Panapa, Heta Heke, Wi Maihe and Ihaka te Kauri acres granted: 35:0:0 (5:0:0, 5:0:0, 5:0:0, 7:2:0, 5:0:0 and 7:2:0 to each grantee respectively) as tenants in common and not as joint tenants 10 July 1866 (effective) and 24 August date: 1872 (issued) native plan no: index no: 2272 situated on Richmond Rd remarks: 216 Crown grant register Taranaki T 11 p 60 dosli ref: grant no: 1896 block name: rural allotment 127 (Puketapu block) region: Waitara-West District New Zealand Settlements Act 1863 & New authorising act: Zealand Settlement Amendment and Continuance Act 1865 Matina Hekiera, Rora and Ruihi Matena grantee/s: acres granted: 70:0:0 (25:0:0, 20:0:0 and 25:0:0 acres to each grantee respectively) as tenants in common and not as joint tenants 10 July 1866 (effective) and 24 August date: 1872 (issued) native plan no: index no: 2271 remarks: situated on corner of Waitara and Devon and Mamaku Rds 217 Crown grant register Taranaki T 11 p 14 dosli ref: grant no: 1850 block name: rural allotment 88 (Puketapu block) Waitara-West District region: New Zealand Settlements Act 1863 & New authorising act: Zealand Settlement Amendment and Continuance Act 1865 Watene Pokaitara grantee/s: 12:0:32 acres granted: 10 July 1866 (effective) and 15 August date: 1872 (issued) native plan no: index no: 2225 remarks: situated on corner of Roadway and Corbett Rd

dosli ref: Crown grant register Taranaki T 11 p 9 grant no: 1845 block name: rural allotment 76 (Puketapu block) Waitara-West District region: New Zealand Settlements Act 1863 & New authorising act: Zealand Settlement Amendment and Continuance Act 1865 grantee/s: Karipa and Pereniki Waiterangi 70:0:0 (50:0:0 and 20:0:0 acres to each acres granted: grantee respectively) as tenants in common and not as joint tenants 10 July 1866 (effective) and 15 August date: 1872 (issued) native plan no: index no: 2220 remarks: situated on Te Arei Rd and Mangateranoho Stream 219 dosli ref: Crown grant register Taranaki T 11 p 10 grant no: 1846 block name: rural allotment 79 (Puketapu block) region: Waitara-West District New Zealand Settlements Act 1863 & New authorising act: Zealand Settlement Amendment and Continuance Act 1865 Epiha te Hoko and Miriama te Hoko grantee/s: acres granted: 60:0:0 (50:0:0 and 10:0:0 acres to each grantee respectively) as tenants in common and not as joint tenants 10 July 1866 (effective) and 15 August date: 1872 (issued) native plan no: index no: 2221 remarks: situated on Te Arei Rd 220 dosli ref: Crown grant register Taranaki T 11 p 33 grant no: 1869 block name: rural allotment 78 (Puketapu block) Waitara-West District region: New Zealand Settlements Act 1863 & New authorising act: Zealand Settlement Amendment and Continuance Act 1865 grantee/s: Henere Taraika, Paea Kaweka and Mata Hurakuao 100:0:0 (50:0:0, 25:0:0 and 25:0:0 acres acres granted: to each grantee respectively) as tenants in common and not as joint tenants date: 10 July 1866 (issued) and 24 August 1872 (issued) native plan no: 2244 index no: remarks: situated on corner of Ninia and Corbett

|  |                              | Rds   |
|--|------------------------------|---|
|  |                              | · · · · · · · · · · · · · · · ·   |
| 221                                    | dosli ref:                   | Crown grant register Taranaki T 11 p 68                                   |
|  | grant no:                    | 1904  |
|  | block name:                  | rural allotment 73 (Puketapu block)                                       |
|  | region:                      | Waitara-West District   |
|  | authorising act:             | New Zealand Settlements Act 1863 & New                                    |
|  |                              | Zealand Settlement Amendment and  |
|  |                              | Continuance Act 1865  |
|  | grantee/s:                   | Ihaka Raniera, Oriwia, Raiha Riwi, Watene                                 |
|  |                              | Puku, Raiha Taukinu, Piripi and Raniera                                   |
|  | acres granted:               | 56:3:8 (21:3:8, 5:0:0, 5:0:0, 10:0:0,                                     |
|  |                              | 5:0:0, 5:0:0 and 5:0:0 acres to each                                      |
|  |                              | grantee respectively) as tenants in common                                |
|  | data                         | and not as joint tenants  |
| $-\bigcirc$                            | date:                        | 10 July 1866 (effective) and 8 August 1872 (issued)                       |
| Sec. C                                 | native plan no:              | (ISSUED)  |
| -                                      | index no:                    | 2279  |
|  | remarks:                     | situated on Devon and Te Arei Rds   |
|  |                              | · · ·   |
| 222                                    | dosli ref:                   | Crown grant register Taranaki T 11 p 51                                   |
| <i>444</i>                             | grant no:                    | 1887  |
|  | block name:                  | rural allotment 117 (Puketapu block)                                      |
| ~~~~~~~~~~~~~~~~~~~~~~~~~~~~~~~~~~~~~~ | region:                      | Waitara-West District   |
|  | authorising act:             | New Zealand Settlements Act 1863 & New                                    |
| - aller                                | -                            | Zealand Settlement Amendment and  |
|  |                              | Continuance Act 1865  |
|  | grantee/s:                   | Karo Tahana, Mere Tahana and Ani Tahana                                   |
|  | acres granted:               | 35:3:28 (12:0:0, 12:0:0 and 11:3:28 to                                    |
|  |                              | each grantee respectively) as tenants in                                  |
|  | date:                        | common and not as joint tenants<br>10 July 1866 (effective) and 24 August |
|  | uate.                        | 1872 (issued)   |
| (                                      | native plan no:              | 1072 (105404)   |
|  | index no:                    | 2262  |
|  | remarks:                     | situated on Kairau Rd   |
|  |                              |   |
| 223                                    | dosli ref:                   | Crown grant register Taranaki T 11 p 55                                   |
| 225                                    | grant no:                    | 1891  |
|  | block name:                  | rural allotment 122 (Puketapu block)                                      |
|  | region:                      | Waitara-West District   |
|  | authorising act:             | New Zealand Settlements Act 1863 & New                                    |
|  | ,                            | Zealand Settlement Amendment and  |
|  |                              | Continuance Act 1865  |
|  | grantee/s:                   | Ihaka Numana, Te Numana, Meriana and Emiri                                |
|  | acres granted:               | 95:0:0 (50:0:0, 10:0:0, 25:0:0 and 10:0:0                                 |
|  |                              | acres to each grantee respectively) as                                    |
|  | • .                          | tenants in common and not as joint tenants                                |
|  | date:                        | 10 July 1866 (effective) and 24 August                                    |
|  | notive plan and              | 1872 (issued)   |
|  | native plan no:<br>index no: | 2266  |
|  | THUCA HO!                    | 2200  |

|     |  | 00   |
|-----|--|--|
| )   | remarks:   | situated between Waiongona River and<br>Kairau Rd  |
| 224 | grant no:<br>block name:<br>region:<br>authorising act:                              | Crown grant register Taranaki T 11 p 43<br>1879<br>rural allotment 109, rural allotment 109<br>(Puketapu block)<br>Waitara-West District<br>New Zealand Settlements Act 1863 & New<br>Zealand Settlement Amendment and<br>Continuance Act 1865 |
|     | grantee/s:<br>acres granted:<br>date:  | Meretai<br>37:2:0<br>10 July 1866 (effective) and 24 August<br>1872 (issued)   |
| -   | native plan no:<br>index no:<br>remarks:   | 2254<br>situated on corner of Richmond and Te Arei<br>Rds<br>  |
| 225 | dosli ref:<br>grant no:<br>block name:<br>region:<br>authorising act:                | Crown grant register Taranaki T 11 p 62<br>1898<br>rural allotment 129 (Puketapu block)<br>Waitara-West District<br>New Zealand Settlements Act 1863 & New   |
| 3   | grantee/s:<br>acres granted:   | Zealand Settlement Amendment and<br>Continuance Act 1865<br>Tahana, Ria Pane and Ani Paratene<br>206:0:0 (106:0:0, 50:0:0 and 50:0:0 acres<br>to each grantee respectively) as tenants<br>in common and not as joint tenants                   |
| 0   | date:<br>native plan no:<br>index no:<br>remarks:                                    | 10 July 1866 (effective) and 24 August<br>1872 (issued)<br>2273<br>situated on Kairau Rd, Richmond Rd and<br>Waitara Rd  |
| 226 | <pre>dosli ref:<br/>grant no:<br/>block name:<br/>region:<br/>authorising act:</pre> | Crown grant register Taranaki T 11 p 34<br>1870<br>rural allotment 81 (Puketapu block)<br>Waitara-West District<br>New Zealand Settlements Act 1863 & New<br>Zealand Settlement Amendment and<br>Continuance Act 1865                          |
|     | grantee/s:<br>acres granted:   | Tipene Unuku, Raniera Karena, Wiremu<br>Karena, Terina Pehimana, Hokipera Pehimana<br>and Henere Karena<br>35:3:16 (10:3:16, 5:0:0. 5:0:0. 5:0:0.<br>5:0:0 amd 5:0:0 acres to each grantee   |
|     | date:  | respectively) as tenants in common and not<br>as joint tenants<br>10 July 1866 (effective) and 24 August   |

1872 (issued) native plan no: index no: 2245 situated on Corbett and Ninia Rds remarks: 227 dosli ref: Crown grant register Taranaki T 11 p 50 grant no: 1886 rural allotment 116 (Puketapu block) block name: Waitara-West District region: authorising act: New Zealand Settlements Act 1863 & New Zealand Settlement Amendment and Continuance Act 1865 grantee/s: Paratene, Rawiri, Mere Awikau, Hematini and Ani Tukino 35:0:0 (5:0:0, 10:0:0, 5:0:0, 5:0:0 and 10:0:0 to each grantee respectively) as acres granted: tenants in common and not as joint tenants 10 July 1866 (effective) and 24 August date: and the 1872 (issued) native plan no: index no: 2261 situated on Kairau Rd remarks: 228 dosli ref: Crown grant register Taranaki T 11 p 35 grant no: 1871 block name: rural allotment 82 (Puketapu block) Waitara-West District region: authorising act: New Zealand Settlements Act 1863 & New Zealand Settlement Amendment and Continuance Act 1865 grantee/s: Pehimana, Pirihira, Roka Ngarahu and Mere Hurupoki 75:1:30 (25:1:30, 5:0:0, 25:0:0 and 20:0:0 acres granted: acres to each grantee respectively) as tenants in common and not as joint tenants 10 July 1866 (effective) and 24 August date: 1872 (issued) native plan no: index no: 2246 remarks: situated on Ninia Rd dosli ref: 229 Crown grant register Taranaki T 11 p 75 grant no: 1911 block name: rural allotment 51 and part suburban allotment 1 (Puketapu block) Waitara-West District region: New Zealand Settlements Act 1863 & New authorising act: Zealand Settlement Amendment and Continuance Act 1865 grantee/s: Ngata, Peti, Heni and Waihe acres granted: 362:0:0 and 99:0:0 (411:0:0, 10:0:0, 10:0:0 and 30:0:0 acres to each grantee respectively) as tenants in common and not

|            |  | -   |
|------------|--|---|
| )          | date:<br>native plan no:<br>index no:<br>remarks:  | as joint tenants<br>10 July 1866 (effective) and 16 November<br>1872 (issued)<br>2286<br>situated on Brown Rd, Belt Rd and<br>Waiongona River   |
| 230        | <pre>dosli ref: grant no: block name: region: authorising act:</pre>   | Crown grant register Taranaki T 11 p 59<br>1895<br>rural allotment 126 (Puketapu block)<br>Waitara-West District<br>New Zealand Settlements Act 1863 & New<br>Zealand Settlement Amendment and<br>Continuance Act 1865  |
| $\bigcirc$ | <pre>grantee/s:<br/>acres granted:<br/>date:<br/>native plan no:<br/>index no:<br/>remarks:</pre>                                | Koroneho and Unaiki<br>50:0:0 (30:0:0 and 20:0:0 acres to each<br>grantee respectively) as tenants in common<br>and not as joint tenants<br>10 July 1866 (effective) and 24 August<br>1872 (issued)<br>2270<br>situated on corner of Richmond and Devon<br>Rds  |
| 231        | <pre>dosli ref:<br/>grant no:<br/>block name:<br/>region:<br/>authorising act:<br/>grantee/s:<br/>acres granted:<br/>date:</pre> | Crown grant register Taranaki T 11 p 64<br>1900<br>rural allotment 58 (Puketapu block)<br>Waitara-West District<br>New Zealand Settlements Act 1863 & New<br>Zealand Settlement Amendment and<br>Continuance Act 1865<br>Te Numana<br>90:1:0, excepting and reserving as a road<br>of the clear width of 100 links through<br>the said allotment - 0:3:25 acres<br>10 July 1866 (effective) and 8 October |
|            | native plan no:<br>index no:<br>remarks:   | 1872 (issued)<br>2275<br>situated between Mahoetahi Rd, Devon Rd<br>and Waiongona River   |
| 232        | <pre>dosli ref:<br/>grant no:<br/>block name:<br/>region:<br/>authorising act:<br/>grantee/s:</pre>                              | Crown grant register Taranaki T 11 p 69<br>1905<br>rural allotment 86 (Puketapu block)<br>Waitara-West District<br>New Zealand Settlements Act 1863 & New<br>Zealand Settlement Amendment and<br>Continuance Act 1865<br>Raniora, Karena, Meri Karena and Timoti<br>Kaiapa  |
|            |  |   |

acres granted: 95:0:0 (50:0:0, 25:0:0, 10:0:0 and 10:0:0 acres to each grantee respectively) as tenants in common and not as joint tenants date: 10 July 1866 (effective) and 8 October 1872 (issued) native plan no: index no: 2280 situated on Corbett Rd and Mangaoraka remarks: River 233 dosli ref: Crown grant register Taranaki T 11 p 57 grant no: 1893 block name: rural allotment 124 (Puketapu block) Waitara-West District region: New Zealand Settlements Act 1863 & New authorising act: Zealand Settlement Amendment and Continuance Act 1865 Horopapera, Hakopa and Ani Patene grantee/s: acres granted: 31:0:0 (11:0:0, 10:0:0 and 10:0:0 acres to each grantee respectively) as tenants in common and not as joint tenants date: 10 July 1866 (effective) and 24 August 1872 (issued) native plan no: 2268 index no: remarks: situated between Kairau and Richmond Rds 234 Crown grant register Taranaki T 11 p 58 dosli ref: grant no: 1894 block name: rural allotment 125 (Puketapu block) Waitara-West District region: New Zealand Settlements Act 1863 & New authorising act: Zealand Settlement Amendment and Continuance Act 1865 grantee/s: Ihaka Turoro and Arina 126:0:0 (100:0:0 and 26:0:0 acres to each acres granted: grantee respectively) as tenants in common and not as joint tenants 10 July 1866 (effective) and 24 August date: 1872 (issued) native plan no: index no: 2269 remarks: situated on Devon Rd, Richmond Rd, Kairau Rd and Waiongona River 235 dosli ref: Crown grant register Taranaki T 11 p 56 grant no: 1892 block name: rural allotment 123 (Puketapu block) Waitara-West District region: New Zealand Settlements Act 1863 & New authorising act: Zealand Settlement Amendment and Continuance Act 1865 grantee/s: Hare Reweti, Wi Parana, Mere Hare Reweti,

|            | •  |  |
|------------|--|--|
|            | acres granted:<br>date:<br>native plan no:                           | Kara Kuramaitera and Rora te Puiha<br>35:0:0 (10:0:0, 5:0:0, 5:0:0, 10:0:0 and<br>5:0:0 acres to each grantee respectively)<br>as tenants in common and not as joint<br>tenants<br>10 July 1866 (effective) and 24 August<br>1872 (issued) |
|            | index no:<br>remarks:  | 2267<br>situated on corner of Richmond and Kairau<br>Rds<br>   |
| 236        | dosli ref:<br>grant no:  | Crown grant register Taranaki T 11 p 65<br>1901  |
| $\bigcirc$ | <pre>block name: region: authorising act: grantee/s:</pre>           | rural allotment 62 (Puketapu block)<br>Waitara-West District<br>New Zealand Settlements Act 1863 & New<br>Zealand Settlement Amendment and<br>Continuance Act 1865<br>Nikorima, Huria, Matuarei, Raihe Mirika                              |
|            | acres granted:   | and Hine<br>30:0:16, excepting and reserving a road of<br>the clear width of 100 links through the<br>said allotment - 0:2:0 acre (10:0:16,<br>5:0:0, 5:0:0, 5:0:0 and 5:0:0   |
|            | date:  | 10 July 1866 (effective) and 8 October<br>1872 (issued)  |
|            | <pre>native plan no:<br/>index no:<br/>remarks:</pre>                | 2276<br>situated on Devon Rd   |
| 237        | dosli ref:<br>grant no:<br>block name:                               | Crown grant register Taranaki T 11 p 70<br>1906<br>rural allotment 55 (Puketapu block)   |
|            | <pre>region:<br/>authorising act:<br/>grantee/s:</pre>               | Waitara-West District<br>New Zealand Settlements Act 1863 & New<br>Zealand Settlement Amendment and<br>Continuance Act 1865<br>Riti Porikapa   |
|            | acres granted:<br>date:  | 2:0:6<br>10 July 1866 (effective) and 8 October<br>1872 (issued)   |
|            | native plan no:<br>index no:<br>remarks:                             | 2281<br>situated between Devon, Waitara and Mamaku<br>Rds  |
| 238        | <pre>dosli ref: grant no: block name: region: authorising act:</pre> | Crown grant register Taranaki T 11 p 74<br>1910<br>rural allotment 130 (Puketapu block)<br>Waitara-West District<br>New Zealand Settlements Act 1863 & New<br>Zealand Settlement Amendment and   |
|            |  |  |

Continuance Act 1865 Natanahira Niumatua grantee/s: acres granted: 25:1:14 10 July 1866 (effective) and 8 October date: 1872 (issued) native plan no: index no: 2285 remarks: situated on Kairau Rd 239 dosli ref: Crown grant register Taranaki T 11 p 7 grant no: 1843 block name: rural allotment 74 (Puketapu block) Waitara-West District region: authorising act: New Zealand Settlements Act 1863 & New Zealand Settlement Amendment and Continuance Act 1865 Patumakariwi, Peti Huia and Miri Hoera grantee/s: 50:2:12 (15:2:12, 25:0:0 and 10:0:0 acres acres granted: to each grantee respectively) as tenants in common and not as joint tenants date: 10 July 1866 (effective) and 15 August 1872 (issued) native plan no: index no: 2218 remarks: situated on corner of Devon and Te Arei Rds 240 dosli ref: Crown grant register Taranaki T 11 p 8 grant no: 1844 block name: rural allotment 75 (Puketapu block) Waitara-West District region: New Zealand Settlements Act 1863 & New authorising act: Zealand Settlement Amendment and Continuance Act 1865 grantee/s: Roera Toheroa acres granted: 50:0:0 date: 10 July 1866 (effective) and 15 August 1872 (issued) native plan no: index no: 2219 remarks: situated on Devon Rd and Mangateranoho Stream 241 dosli ref: Crown grant register Taranaki T 11 p 32 grant no: 1868 block name: rural allotment 77 (Puketapu block) region: Waitara-West District New Zealand Settlements Act 1863 & New authorising act: Zealand Settlement Amendment and Continuance Act 1865 grantee/s: Matiu te Huia, Pipi, Mirika Waiti, Rawinia Matiu, Parata, Pumipi, Rawinia, Iharaira te Tuki and Hemi Parata

|             |   | 86   |
|-------------|---|--|
|             | acres granted:<br>date:<br>native plan no:                            | 78:0:0 (20:0:0, 5:0:0, 11:0:0, 5:0:0,<br>5:0:0, 5:0:0, 5:0:0, 11:0:0 and 11:0:0<br>acres to each grantee respectively) as<br>tenants in common and not as joint tenants<br>10 July 1866 (effective) and 24 August<br>1872 (issued) |
|             | index no:<br>remarks:   | 2243<br>situated on Te Arei Rd   |
| 242         | dosli ref:<br>grant no:<br>block name:<br>region:                     | Crown grant register Taranaki T 10 p 248<br>1834<br>rural allotment 54 (Puketapu block)<br>Waitara-West District   |
| Ċ           | authorising act:<br>grantee/s:<br>acres granted:                      | New Zealand Settlements Act 1863 & New<br>Zealand Settlement Amendment and<br>Continuance Act 1865<br>Rai Wati<br>100:0:0  |
| •           | date:<br>native plan no:<br>index no:<br>remarks:                     | 10 July 1866 (effective) and 15 August<br>1872 (issued)<br>2209<br>situated on corner of Belt and Devon Rds  |
| <b>2</b> 43 | dosli ref:<br>grant no:   | Crown grant register Taranaki T 11 p 20<br>1856  |
|             | block name:<br>region:<br>authorising act:                            | rural allotment 96 (Puketapu block)<br>Waitara-West District<br>New Zealand Settlements Act 1863 & New<br>Zealand Settlement Amendment and<br>Continuance Act 1865   |
| ( )         | grantee/s:<br>acres granted:  | Wiremu Ropiha, Hera Waikauri, Peti Akeake<br>and Karo Rirena<br>26:0:0 (11:0:0, 5:0:0, 5:0:0 amd 5:0:0   |
|             | date:   | acres to each grantee respectively) as<br>tenants in common and not as joint tenants<br>10 July 1866 (effective) and 15 August<br>1872 (issued)  |
|             | <pre>native plan no:<br/>index no:<br/>remarks:</pre>                 | 2231<br>situated on Mangaoraka Stream  |
| 244         | dosli ref:<br>grant no:<br>block name:<br>region:<br>authorising act: | Crown grant register Taranaki T 11 p 29<br>1865<br>rural allotment 67 (Puketapu block)<br>Waitara-West District<br>New Zealand Settlements Act 1863 & New  |
|             | grantee/s:<br>acres granted:  | Zealand Settlement Amendment and<br>Continuance Act 1865<br>Rimene Ngawaka and Te Warihi<br>52:0:0 (42:0:0 and 10:0:0 acres to each<br>grantee respectively) as tenants in common  |

| )                 | date:  | and not as joint tenants<br>10 July 1866 (effective) and 24 August<br>1872 (issued) |
|-------------------|--|---|
| ·                 | native plan no:  | · · · ·   |
|                   | index no:  | 2240  |
|                   | remarks:   | situated on Roadway   |
|                   | ·  |   |
| 245               | dosli ref:   | Crown grant register Taranaki T 11 p 24   |
| - 13              | grant no:  | 1860  |
|                   | block name:  | rural allotment 105 (Puketapu block)  |
|                   | region:  | Waitara-West District   |
|                   | authorising act:   | New Zealand Settlements Act 1863 &New   |
|                   | duction is in a construction of the constructi | Zealand Settlement Amendment and  |
|                   |  | Continuance Act 1865  |
|                   | grantoo /g.  | Nuitone   |
|                   | grantee/s:   |   |
| $\bigcirc$        | acres granted:   | 97:0:0  |
| ·~ ·              | date:  | 10 July 1866 (effective) and 15 August<br>1872 (issued)                             |
| -                 | native plan no:  | 1072 (Issued)   |
|                   | index no:  | 2235  |
|                   | remarks:   |   |
|                   | remarks:   | situated between Lepper Rd and Waiongona<br>River                                   |
|                   |  | RIVEL   |
|                   | ·  |   |
| 246               | dosli ref:   | Crown grant register Taranaki T 11 p 23   |
|                   | grant no:  | 1859  |
| 1479 B            | block name:  | rural allotment 104 (Puketapu block)  |
| مخفيله            | region:  | Waitara-West District   |
|                   | authorising act:   | New Zealand Settlements Act 1863 & New  |
|                   | · -  | Zealand Settlement Amendment and  |
|                   |  | Continuance Act 1865  |
|                   | grantee/s:   | Hemi Nuitone  |
|                   | acres granted:   | 50:0:0  |
|                   | date:  | 10 July 1866 (effective) and 15 August  |
|                   |  | 1872 (issued)   |
| $\langle \rangle$ | native plan no:  |   |
|                   | index no:  | 2234  |
|                   | remarks:   | situated between Lepper Rd and Waiongona  |
|                   |  | River   |
|                   | ·  |   |
| 217               | dosli ref:   | Crown grant register Taranaki T 10 p 247  |
| 241               |  |   |
|                   | grant no:  | 1833  |
|                   | block name:  | rural allotment 53 (Puketapu block)   |
|                   | region:  | Waitara-West District   |
|                   | authorising act:   | New Zealand Settlements Act 1863 & New  |
|                   |  | Zealand Settlement Amendment and  |
| ,                 |  | Continuance Act 1865  |
|                   | grantee/s:   | Wiremu Hurewai, Miriana Kuramarotini,   |
|                   |  | Ripora, Te Peke   |
|                   | acres granted:   | 70:0:0 (50:0:0, 10:0:0, 5:0:0 and 5:0:0   |
|                   |  | acres to each grantee respectively) - not   |
|                   |  | as joint tenants  |
|                   | date:  | 10 July 1866 (effective) and 15 August  |
|                   |  | 1872 (issued)   |
|                   |  |   |

native plan no: index no: 2208 situated on Mahoetahi Rd remarks: Crown grant register Taranaki T 11 p 31 248 dosli ref: grant no: 1867 block name: rural allotment 69 (Puketapu block) Waitara-West District region: authorising act: New Zealand Settlements Act 1863 & New Zealand Settlement Amendment and Continuance Act 1865 grantee/s: Pairama acres granted: 15:1:27 date: 10 July 1866 (effective) and 24 August 1872 (issued) native plan no: index no: 2242 remarks; situated on corner of Brown and Devon Rds Crown grant register Taranaki T 11 p 21 249 dosli ref: grant no: 1857 rural allotment 102 (Puketapu block) block name: region: Waitara-West District authorising act: New Zealand Settlements Act 1863 & New Zealand Settlement Amendment and Continuance Act 1865 grantee/s: Te Retiu, Kepa Tipene, Te Retiu Tamaiti, Henere Te Hori, Hoani, Henere Kuao and Riria Kuao 152:0:0 (105:0:0, 5:0:0, 5:0:0, 22:0:0, acres granted: 5:0:0. 5:0:0 and 5:0:0 acres to each grantee respectively) as tenants in common and not as joint tenants 10 July 1866 (effective) and 15 August date: 1872 (issued) native plan no: index no: 2232 remarks: situated on Lepper Rd, Te Arei Rd and Waiongona River 250 dosli ref: Crown grant register Taranaki T 11 p 16 grant no: 1852 block name: rural allotment 90 (Puketapu block) Waitara-West District region: authorising act: New Zealand Settlements Act 1863 & New Zealand Settlement Amendment and Continuance Act 1865 grantee/s: Haeana acres granted: 10:0:0 10 July 1866 (effective) and 15 August date: 1872 (issued) native plan no: index no: 2227

remarks:

situated on Roadway

251 dosli ref: Crown grant register Taranaki T 11 p 22 grant no: 1858 block name: rural allotment 103 (Puketapu block) Waitara-West District region: New Zealand Settlements Act 1863 & New authorising act: Zealand Settlement Amendment and Continuance Act 1865 grantee/s: Paiura, Mata Ahuroa and Raimapaha 81:0:0 (50:0:0, 15:2:0 and 15:2:0 acres to acres granted: each grantee respectively) as tenants in common and not as joint tenants date: 10 July 1866 (effective) and 15 August 1872 (issued) native plan no: index no: 2233 remarks: situated on Lepper Rd, Te Arei Rd and Waiongona River Crown grant register Taranaki T 10 p 249 252 dosli ref: grant no: 1835 rural allotment 56 (Puketapu block) block name: Waitara-West District region: New Zealand Settlements Act 1863 & New authorising act: Zealand Settlement Amendment and Continuance Act 1865 grantee/s: Hami te Raro acres granted: 50:0:0 10 July 1866 (effective) and 15 August date: 1872 (issued) native plan no: index no: 2210 situated on Devon Rd remarks: 253 Crown grant register Taranaki T 11 p 17 dosli ref: grant no: 1853 block name: rural allotment 91 (Puketapu block) Waitara-West District region: New Zealand Settlements Act 1863 & New authorising act: Zealand Settlement Amendment and Continuance Act 1865 grantee/s: Tamati Waka acres granted: 8:1:0 date: 10 July 1866 (effective) and 15 August 1872 (issued) native plan no: 2228 index no: remarks: situated on Mangaoraka River 254 dosli ref:

grant no:

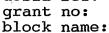
Crown grant register Taranaki T 11 p 2 1838

block name: rural allotment 59 (Puketapu block) region: Waitara-West District New Zealand Settlements Act 1863 & New authorising act: Zealand Settlement Amendment and Continuance Act 1865 Ihaka te Awaroa, Hema Riwi, Mere Ngawai 70:0:0 (50:0:0, 10:0:0 and 10:0:0 acres to qrantee/s: acres granted: each grantee respectively) as tenants in common and not as joint tenants 10 July 1866 (effective) and 15 August date: 1872 (issued) native plan no: index no: 2213 remarks: situated on corner of Devon and Mahoetahi Rds 255 dosli ref: Crown grant register Taranaki T 11 p 28 grant no: 1864 rural allotment 66 (Puketapu block) block name: region: Waitara-West District New Zealand Settlements Act 1863 & New authorising act: Zealand Settlement Amendment and Continuance Act 1865 Taituha and Karipa grantee/s: 152:0:0 (102:0:0 and 50:0:0 acres to each acres granted: grantee respectively) as tenants in common and not as joint tenants date: 10 July 1866 (effective) and 24 August 1872 (issued) native plan no: index no: 2239 situated on Brown Rd remarks: 256 dosli ref: Crown grant register Taranaki T 11 p 30 grant no: 1866 rural allotment 68 (Puketapu block) block name: Waitara-West District region: New Zealand Settlements Act 1863 & New authorising act: Zealand Settlement Amendment and Continuance Act 1865 Matiria, Watene Pokaitara and Ropiha grantee/s: Haungenge 126:2:0 (25:0:0, 91:2:0 and 10:0:0 acres acres granted: to each grantee respectively) as tenants in common and not as joint tenants 10 July 1866 (effective) and 24 August date: 1872 (issued) native plan no: index no: 2241 remarks: situated on corner of Devon and Brown Rds Crown grant register Taranaki T 11 p 26 257 dosli ref: grant no: 1862

block name: rural allotment 92 (Puketapu block) region: Waitara-West District authorising act: New Zealand Settlements Act 1863 & New Zealand Settlement Amendment and Continuance Act 1865 grantee/s: Pairama and Rutera 60:0:0 (35:0:0 and 25:0:0 acres to each acres granted: grantee respectively) as tenants in common and not as joint tenants date: 10 July 1866 (effective) and 15 August 1872 (issued) native plan no: 2237 index no: remarks: situated on Roadway and Corbett Rd and Mangaoraka River 258 dosli ref: Crown grant register Taranaki T 11 p 3 grant no: 1839 block name: rural allotment 60 (Puketapu block) Waitara-West District region: New Zealand Settlements Act 1863 & New authorising act: Zealand Settlement Amendment and Continuance Act 1865 grantee/s: Hone Kitara and Te Hemara 30:0:0 (15:0:0 and 15:0:0 acres acres granted: respectively) as tenants in common and not as joint tenants date: 10 July 1866 (effective) and 15 August 1872 (issued) native plan no: index no: 2214 remarks: situated on Devon Rd 259 dosli ref: Crown grant register Taranaki T 11 p 27 grant no: 1863 block name: rural allotment 65 (Puketapu block) Waitara-West District region: authorising act: New Zealand Settlements Act 1863 & New Zealand Settlement Amendment and Continuance Act 1865 grantee/s: Pairama Paihu, Katarina, Makareta Patururi and Pene Ngara acres granted: 154:1:0 excepting and reserving a right of road of the full width of 100 links through the same allotment - 4:1:0 acres (84:1:0, 25:0:0, 25:0:0 and 20:0:0 acres to each grantee respectively) as tenants in common and not as joint tenants date: 10 July 1866 (effective) and 24 August 1872 (issued) native plan no: index no: 2238 remarks: situated on Brown Rd

260 dosli ref: Crown grant register Taranaki T 11 p 1 grant no: 1837 block name: rural allotment 57 (Puketapu block) Waitara-West District region: authorising act: New Zealand Settlements Act 1863 & New Zealand Settlement Amendment and Continuance Act 1865 grantee/s: Ihaka te Poki, Hana Hiroa, Poihipi, Riti Porikapa 68:0:0 (20:0:0, 10:0:0, 20:0:0 and 18:0:0 acres granted: acres to each grantee respectively) as tenants in common and not as joint tenants date: 10 July 1866 (effective) and 15 August 1872 (issued) native plan no: index no: 2212 situated on Devon Rd and Waiongona River remarks: 261 dosli ref: Crown grant register Taranaki T 11 p 5 1841 grant no: rural allotment 71 (Puketapu block) block name: Waitara-West District region: New Zealand Settlements Act 1863 & New authorising act: Zealand Settlement Amendment and Continuance Act 1865 Henere Matena and Rai Apukena grantee/s: 100:0:0 (90:0:0 and 10:0:0 acres to each acres granted: grantee respectively) as tenants in common and not as joint tenants date: 10 July 1866 (effective) and 15 August 1872 (issued) native plan no: index no: 2216 remarks: situated between Brown St and Mangaoraka River 262 Crown grant register Taranaki T 11 p 4 dosli ref: grant no: 1840 block name: rural allotment 61 (Puketapu block) region: Waitara-West District New Zealand Settlements Act 1863 & New authorising act: Zealand Settlement Amendment and Continuance Act 1865 Wiremu Hoeta, Mere Hoeta, Pinarepe and Ema grantee/s: acres granted: 175:0:0 (100:0:0, 25:0:0, 25:0:0 and 25:0:0 acres to each grantee respectively) asd tenants in common and not as joint tenants date: 10 July 1866 (effective) and 15 August 1872 (issued) native plan no: index no: 2215 remarks: situated on Brown St, Mahoetahi Rd and Mangaoraka River

dosli ref: Crown grant register Taranaki T 11 p 15 grant no: 1851 block name: rural allotment 89 (Puketapu block) region: Waitara-West District authorising act: New Zealand Settlements Act 1863 & New Zealand Settlement Amendment and Continuance Act 1865 grantee/s: Patumakariri acres granted: 10:0:0 date: 10 July 1866 (effective) and 15 August 1872 (issued) native plan no: 2226 index no: remarks: situated on Roadway 264 Crown grant register Taranaki T 11 p 6 dosli ref: 1842 grant no: rural allotment 72 (Puketapu block) block name: Waitara-West District region: New Zealand Settlements Act 1863 & New authorising act: Zealand Settlement Amendment and Continuance Act 1865 Te Waka grantee/s: 11:3:0 acres granted: 10 July 1866 (effective) and 15 August date: 1872 (issued) native plan no: index no: 2217 remarks: situated between Devon Rd and Mangaoraka River and Mangateranoho Stream 265 Crown grant register Taranaki T 11 p 12 dosli ref: 1848 grant no: rural allotment 83 (Puketapu block) block name: Waitara-West District region: New Zealand Settlements Act 1863 & New authorising act: Zealand Settlement Amendment and Continuance Act 1865 grantee/s: Pairama Paihu and Pene Ngara acres granted: 36:1:25 (18:1:25 and 18:0:0 acres to each grantee respectively) as tenants in common and not as joint tenants date: 10 July 1866 (effective) and 15 August 1872 (issued) native plan no: 2223 index no: remarks: situated on Ninia Rd dosli ref: Crown grant register Taranaki T 11 p 45



1881 rural allotment 111 (Puketapu block)

Waitara-West District region: New Zealand Settlements Act 1863 & New authorising act: Zealand Settlement Amendment and Continuance Act 1865 Hori Paraone grantee/s: 49:1:20 acres granted: date: 10 July 1866 (effective) and 24 August 1872 (issued) native plan no: index no: 2256 remarks: situated on Richmond Rd 267 Crown grant register Taranaki T 11 p 48 dosli ref: grant no: 1884 block name: rural allotment 114 (Puketapu block) region: Waitara-West District New Zealand Settlements Act 1863 & New authorising act: Zealand Settlement Amendment and Continuance Act 1865 grantee/s: Tapihana, Ruta Paruka, Nopera Mura, Hone Koroheke, Rihi Hinitieri, Ani Paki and Kara Tuterauihi 56:3:0 (21:3:0, 10:0:0, 5:0:0, 5:0:0, acres granted: 5:0:0, 5:0:0 and 5:0:0 to each grantee respectively) as tenants in common and not as joint tenants 10 July 1866 (effective) and 24 August date: 1872 (issued) native plan no: index no: 2259 remarks: situated on Te Arei Rd 268 dosli ref: Crown grant register Taranaki T 11 p 53 grant no: 1889 block name: rural allotment 119 (Puketapu block) region: Waitara-West District New Zealand Settlements Act 1863 & New authorising act: Zealand Settlement Amendment and Continuance Act 1865 grantee/s: Paratene, Kara Paratene and Watene Paratene acres granted: 30:1:0 (10:1:0, 10:0:0 and 10:0:0 acres to each grantee respectively) as tenants in common and not as joint tenants date: 10 July 1866 (effective) and 24 August 1872 (issued) native plan no: index no: 2264 remarks: situated on Te Arei Rd 69 dosli ref: Crown grant register Taranaki T 11 p 37 grant no: 1873

rural allotment 85 (Puketapu block)

block name:

Waitara-West District region: authorising act: New Zealand Settlements Act 1863 & New Zealand Settlement Amendment and Continuance Act 1865 grantee/s: Taituha, Heremaia and Roka Rawiri acres granted: 44:0:0 (9:0:0, 10:0:0 and 25:0:0 acres to each grantee respectively) as tenants in common and not as joint tenants date: 10 July 1866 (effective) and 24 August 1872 (issued) native plan no: 2248 index no: remarks: situated on Corbett Rd 270 dosli ref: Crown grant register Taranaki T 11 p 41 grant no: 1877 block name: rural allotment 107 (Puketapu block) Waitara-West District region: authorising act: New Zealand Settlements Act 1863 & New Zealand Settlement Amendment and Continuance Act 1865 grantee/s: Paora, Hera and Meretini acres granted: 23:0:0 date: 10 July 1866 (effective) and 24 August 1872 (issued) native plan no: index no: 2252 situated between Waiongona River and remarks: Richmond Rd 271 dosli ref: Crown grant register Taranaki T 11 p 54 grant no: 1890 block name: rural allotment 120 (Puketapu block) Waitara-West District region: authorising act: New Zealand Settlements Act 1863 & New Zealand Settlement Amendment and Continuance Act 1865 grantee/s: Pitanma acres granted: 45:0:0 date: 10 July 1866 (effective) and 24 August 1872 (issued) native plan no: 2265 index no: situated on corner of Richmond and Kairau remarks: Rds 272 dosli ref: Crown grant register Taranaki T 11 p 47 grant no: 1883 block name: rural allotment 113 (Puketapu block) Waitara-West District region: New Zealand Settlements Act 1863 & New authorising act: Zealand Settlement Amendment and Continuance Act 1865

grantee/s: Maraina Kuratopi acres granted: 27:3:0 date: 10 July 1866 (effective) and 24 August. 1872 (issued) native plan no: 2258 index no: remarks: situated between Te Arei and Kelly Rds 273 dosli ref: Crown grant register Taranaki T 11 p 49 grant no: 1885 block name: rural allotment 115 (Puketapu block) Waitara-West District region: New Zealand Settlements Act 1863 & New authorising act: Zealand Settlement Amendment and Continuance Act 1865 grantee/s: Raihania, Wikitoria, Rora, Mere Peke and Ema acres granted: 35:2:0 (10:2:0, 10:0:0, 5:0:0, 5:0:0 and 5:0:0 to each grantee respectively) as tenants in common and not as joint tenants 10 July 1866 (effective) and 24 August date: 1872 (issued) native plan no: index no: 2260 remarks: situated on Te Arei Rd dosli ref: Crown grant register Taranaki T 11 p 13 grant no: 1849 block name: rural allotment 87 (Puketapu block) Waitara-West District region: New Zealand Settlements Act 1863 & New authorising act: Zealand Settlement Amendment and Continuance Act 1865 grantee/s: Henere Matene acres granted: 14:2:32 10 July 1866 (effective) and 15 August date: 1872 (issued) native plan no: index no: 2224 situated on Corbett Rd remarks: 275 dosli ref: Crown grant register Taranaki T 11 p 209 grant no: 2045 block name: rural allotment 131 (Puketapu block) Waitara-West District region: authorising act: New Zealand Settlements Act 1863 & New Zealand Settlement Amendment and Continuance Act 1865 grantee/s: Nepetarima (Chief of the tribe of Pukerangiora) acres granted: 119:3:24, excepting and reserving the Kairau Rd and a road through the same of the clear width of 100 links in each

|                         | road - 4:3:24 acres  |
|-------------------------|--|
| date:                   | 4 December 1873 (effective) and 3 March                                  |
|                         | 1874   |
| native plan no:         |  |
| index no:               | 2436   |
| remarks:                | situated on Waitara Rd   |
|                         |  |
| dogli rof.              | Crown grant register Maranaki M 11 n 44                                  |
| dosli ref:<br>grant no: | Crown grant register Taranaki T 11 p 44<br>1880                          |
| block name:             | rural allotment 110 (Puketapu block)                                     |
| region:                 | Waitara-West District  |
| authorising act:        | New Zealand Settlements Act 1863 & New                                   |
|                         | Zealand Settlement Amendment and   |
|                         | Continuance Act 1865   |
| grantee/s:              | Mata Whareaupaki and Reiho Tamati  |
| acres granted:          | 65:0:0 (50:0:0 and 15:0:0 acres to each                                  |
|                         | grantee respectively) as tenants in common                               |
| state and a second      | and not as joint tenants   |
| date:                   | 10 July 1866 (effective) and 24 August                                   |
|                         | 1872 (issued)  |
| native plan no:         | 0055   |
| index no:               | 2255   |
| remarks:                | situated on corner of Te Arei and Richmond<br>Rds                        |
|                         | Kus  |
|                         |  |
| dosli ref:              | Crown grant register Taranaki T 11 p 52                                  |
| grant no:               | 1888   |
| block name:             | rural allotment 118 (Puketapu block)                                     |
| region:                 | Waitara-West District  |
| authorising act:        | New Zealand Settlements Act 1863 & New                                   |
|                         | Zealand Settlement Amendment and   |
|                         | Continuance Act 1865   |
| grantee/s:              | Hemi Poaka, Ramari Hemi and Meri Hemi                                    |
| acros grantod.          | Poaka $30.1.0$ (20.1.0 5.0.0 and 5.0.0 agree to                          |
| acres granted:          | 30:1:0 (20:1:0, 5:0:0 and 5:0:0 acres to                                 |
|                         | each grantee respectively) as tenants in common and not as joint tenants |
| date:                   | 10 July 1866 (effective) and 24 August                                   |
| uute.                   | 1872 (issued)  |
| native plan no:         | TOLS (TODUCA)  |
| index no:               | 2263   |
| remarks:                | situated on Te Arei Rd   |
|                         |  |
|                         |  |
| dosli ref:              | Crown grant register Taranaki T 11 p 38                                  |
| grant no:               | 1874   |
| block name:             | rural allotment 94 (Puketapu block)                                      |
| region:                 | Waitara-West District  |
| authorising act:        | New Zealand Settlements Act 1863 & New                                   |
|                         | Zealand Settlement Amendment and   |
| amont on /ar            | Continuance Act 1865   |
| grantee/s:              | Poharama te Whiti, Kataraina Poharama,                                   |
| acres granted.          | Makuarei, Wi Kawaho and Mata Makuarei                                    |
| acres granted:          | 30:2:13 (10:2:13, 5:0:0, 5:0:0, 5:0:0 and                                |
|                         |  |

(CAR)

5:0:0 acres to each grantee respectively) as tenants in common and not as joint tenants date: 10 July 1866 (effective) and 24 August 1866 (issued) native plan no: index no: 2249 remarks: situated on corner of Roadway and Lepper Rd 279 Crown grant register Taranaki T 11 p 46 dosli ref: grant no: 1882 block name: rural allotment 112 (Puketapu block) Waitara-West District region: New Zealand Settlements Act 1863 & New authorising act: Zealand Settlement Amendment and Continuance Act 1865 Mereana Paraone, Tari Paraone and Hera grantee/s: Paraone 30:0:0 (10:0:0, 10:0:0 and 10:0:0 acres to acres granted: each grantee respectively) as tenants in common and not as joint tenants 10 July 1866 (effective) and 24 August date: 1872 (issued) native plan no: indéx no: 2257 situated on Kelly Rd remarks: Crown grant register Taranaki T 10 p 250 280 dosli ref: grant no: 1836 block name: rural allotment 70 (Puketapu block) Waitara-West District region: New Zealand Settlements Act 1863 & New authorising act: Zealand Settlement Amendment and Continuance Act 1865 grantee/s: Haeana Ketu acres granted: 29:3:0 10 July 1866 (effective) and 15 August date: 1872 (issued) native plan no: index no: 2211 remarks: situated on Devon Rd and Mangateranoho Stream 281 Crown grant register Taranaki T 11 p 25 dosli ref: grant no: 1861 rural allotment 106 (Puketapu block) block name: Waitara-West District region: New Zealand Settlements Act 1863 & New authorising act: Zealand Settlement Amendment and Continuance Act 1865 Mohi Niumatua, Ruiha Hiniawa, Ropata grantee/s: Ngarongomate, Neha Rangikapuoho, Aperahama

|                      |  | 99  |
|----------------------|--|---|
|                      | acres granted:<br>date:                | Tohuroa, Ani Tana and Hare Purumera<br>75:0:0 (20:0:0, 10:0:0, 10:0:0, 5:0:0,<br>10:0:0, 10:0:0 and 10:0:0 acres to each<br>grantee respectively) as tenants in common<br>and not as joint tenants<br>10 July 1866 (effective) and 15 August<br>1872 (issued)   |
|                      | native plan no:                        | , , , , , , , , , , , , , , , , , , ,   |
|                      | index no:<br>remarks:                  | 2236<br>situated between Richmond Rd and Waiongona<br>River   |
|                      |  |   |
| 282                  | dosli ref:<br>grant no:<br>block name: | Crown grant register Taranaki T 11 p 39<br>1875<br>part rural allotment 97 (Puketapu block)   |
| $\bigcirc$           | texes .                                | and part rural allotment 97 (Puketapu<br>block)<br>Waitara-West District  |
| -                    | region: authorising act:               | New Zealand Settlements Act 1863 & New<br>Zealand Settlement Amendment and<br>Continuance Act 1865  |
|                      | grantee/s:                             | Wi Putu, Petuha, Wiremu Petuha, Mere<br>Ngawai and Ria Petuha   |
| <i>•</i>             | acres granted:                         | 21:0:0 and 34:0:0 (20:0:0, 10:0:0, 5:0:0,<br>10:0:0 and 10:0:0 to each grantee<br>respectively) as tenants in common and not  |
| 2                    | date:                                  | as joint tenants<br>10 July 1866 (effective) and 24 August<br>1872 (issued)   |
|                      | native plan no:<br>index no:           | 2250  |
|                      | remarks:                               | situated between Lepper Rd, Te Arei Rd and<br>Mangaoraka River  |
| ∕≥83                 | dosli ref:<br>grant no:                | Crown grant register Taranaki T 11 p 67<br>1903   |
| •                    | block name:<br>region:                 | rural allotment 63 (Puketapu block)<br>Waitara-West District  |
|                      | authorising act:                       | New Zealand Settlements Act 1863 & New Zealand Settlement Amendment and   |
|                      | grantee/s:                             | Continuance Act 1865<br>Haeana Ketu, Pirika Haumanea, Ropoama<br>Karawa, Enoka Terongomawhiti and Mata  |
|                      | acres granted:<br>date:                | Kuratuhi<br>136:0:16, excepting and reserving a road<br>of the clear width of 100 links through<br>the said allotment - 1:0:16 (15:0:0,<br>51:0:16, 20:0:0, 25:0:0 and 25:0:0 acres<br>to each grantee respectively) as tenants<br>in common and not as joint tenants<br>10 July 1866 (effective) and 8 October |
| , 21 <del>9</del> 94 | native plan no:<br>index no:           | 1872 (issued)<br>2278   |

| )          | remarks:  | situated on Devon Rd and Mangaoraka River   |
|------------|---|---|
| 284        | dosli ref:<br>grant no:<br>block name:<br>region:<br>authorising act:                               | Crown grant register Taranaki T 11 p 11<br>1847<br>rural allotment 80 (Puketapu block)<br>Waitara-West District<br>New Zealand Settlements Act 1863 & New<br>Zealand Settlement Amendment and<br>Continuance Act 1865   |
|            | grantee/s:<br>acres granted:<br>date:   | Perere Titori and Oruwia? Tipene<br>57:2:0 (25:0:0 and 32:2:0 acres to each<br>grantee respectively) as tenants in common<br>and not as joint tenants<br>10 July 1866 (effective) and 15 August   |
| <u> </u>   | native plan no:<br>index no:<br>remarks:  | 1872 (issued)<br>2222<br>situated on Ninia Rd and Mangateranoho<br>Stream   |
| 285        | dosli ref:<br>grant no:<br>block name:<br>region:   | Crown grant register Taranaki T 11 p 40<br>1876<br>rural allotment 99 (Puketapu block)<br>Waitara-West District   |
| 9          | authorising act:  | New Zealand Settlements Act 1863 & New<br>Zealand Settlement Amendment and<br>Continuance Act 1865<br>Deibare Deirers Miniama Mibi and  |
|            | grantee/s:<br>acres granted:  | Reihana, Reimana, Miriama, Mihi and<br>Raniera<br>165:0:0 (100:0:0, 25:0:0. 10:0:0. 5:0:0<br>amd 25:0:0 to each grantee respectively)<br>as tenants in common and not as joint<br>tenants   |
| $\bigcirc$ | date:   | 10 July 1866 (effective) and 24 August 1872 (issued)  |
|            | native plan no:<br>index no:<br>remarks:  | 2251<br>situated between Devon Rd, Lepper Rd and<br>Mangaoraka River  |
| 286        | <pre>dosli ref:<br/>grant no:<br/>block name:<br/>region:<br/>authorising act:<br/>grantee/s:</pre> | Crown grant register Taranaki T 11 p 66<br>1902<br>rural allotment 64 (Puketapu block)<br>Waitara-West District<br>New Zealand Settlements Act 1863 & New<br>Zealand Settlement Amendment and<br>Continuance Act 1865<br>Okahukare, Tamati Waka, Wiremu te Hapa and |
|            | acres granted:  | Raimuri<br>205:3:0, excepting and reserving the Brown<br>Rd of the clear width of 100 links through<br>the said allotment - 5:3:0 acres (25:0:0,<br>130:3:0, 25:0:0 and 25:0:0 acres to each  |

|            | date:<br>native plan no:  | grantee respectively) as tenants in common<br>and not as joint tenants<br>10 July 1866 (effective) and 8 October<br>1872 (issued)<br>2277   |
|------------|---|---|
|            | index no:<br>remarks:   | situated on Mangaoraka River  |
| 287        | dosli ref:<br>grant no:<br>block name:<br>region:<br>authorising act: | Crown grant register Taranaki T 11 p 36<br>1872<br>rural allotment 84 (Puketapu block)<br>Waitara-West District<br>New Zealand Settlements Act 1863 & New<br>Zealand Settlement Amendment and<br>Continuance Act 1865                 |
| $\bigcirc$ | grantee/s:<br>acres granted:  | Pereniki Waiterangi, Pereniki Karipa and<br>Oriwia Tipene<br>59:3:0 (30:0:0, 10:3:0 and 19:0:0 acres to<br>each grantee respectively) as tenants in<br>common and not as joint tenants  |
| • .        | date:<br>native plan no:<br>index no:<br>remarks:                     | 10 July 1866 (effective) and 24 August<br>1872 (issued)<br>2247<br>situated on Corbett Rd   |
|            |   | ·   |
| 288<br>*** | <pre>dosli ref: grant no: block name: region: authorising act:</pre>  | Crown grant register Taranaki T 11 p 18<br>1854<br>rural allotment 93 (Puketapu block)<br>Waitara-West District<br>New Zealand Settlements Act 1863 & New<br>Zealand Settlement Amendment and<br>Continuance Act 1865                 |
| $\bigcirc$ | grantee/s:<br>acres granted:  | Piripi Ngahuka, Miriama, Hariata, Poharama<br>Ngamatu, Hana Hori and Tare te Rutu<br>50:0:0 (20:0:0, 5:0:0, 5:0:0, 5:0:0, 5:0:0<br>and 10:0:0 acres to each grantee<br>respectively) as tenants in common and not<br>as joint tenants |
| •          | date:   | 10 July 1866 (effective) and 15 August 1872 (issued)  |
|            | <pre>native plan no:<br/>index no:<br/>remarks:</pre>                 | 2229<br>situated on Mangaoraka River<br>  |
| 289        | dosli ref:<br>grant no:<br>block name:                                | Crown grant register Taranaki T 11 p 19<br>1855<br>rural allotment 95 (Puketapu block)  |
|            | region:<br>authorising act:   | Waitara-West District<br>New Zealand Settlements Act 1863 & New<br>Zealand Settlement Amendment and<br>Continuance Act 1865   |
|            | grantee/s:  | Matena Tupoki, Matena Tamaiti, Makoarei,  |

101

## acres granted:

native plan no:

date:

290

index no:

remarks:

Ngapei and Mere Kuku 40:0:0 (10:0:0, 5:0:0, 5:0:0, 10:0:0 and 10:0:0 acres to each grantee respectively) as tenants in common and not as joint tenants 10 July 1866 (effective) and 15 August 1872 (issued)

2230

situated between Lepper Rd and Mangaoraka Stream

dosli ref: grant no: block name: region: authorising act:

grantee/s: acres granted:

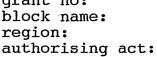
date:

native plan no: index no: remarks: Crown grant register Taranaki T 11 p 42 1878 rural allotment 108 (Puketapu block) Waitara-West District New Zealand Settlements Act 1863 & New Zealand Settlement Amendment and Continuance Act 1865 Hori Toki and Peina 15:0:0 (10:0:0 and 5:0:0 acres to each grantee respectively) as tenants in common and not as joint tenants 10 July 1866 (effective) and 24 August 1872 (issued)

#### 2253

situated between Richmond Rd and Waiongona River

CAPE SD <u>7.</u> 291 dosli ref: Crown grant register Taranaki T 17 p 247 grant no: 3620 block name: section 1, block 13 region: Cape SD authorising act: West Coast Settlement (North Island) Act 1880 and West Coast Settlement Reserves Act 1881 Erueti te Whiti grantee/s: acres granted: 25:0:0 21 December 1883 date: native plan no: 4041 index no: remarks: situated on Parihaka Rd inalienable by sale or by lease, gift, \_) mortgage, loan or exchange or in any other way whatever 292 dosli ref: Crown grant register Taranaki T 17 p 242 grant no: 3615 Ngatirangitumamao block block name: region: Cape SD West Coast Settlement (North Island) Act authorising act: 1880 and West Coast Settlement Reserves Act 1881 grantee/s: Eruiti te Whiti and others, as tenants in common - see register 2515:0:0, excepting 10:0:0 acres for road acres granted: 21 December 1883 date: native plan no: index no: 4036 situated on corner of Parihaka Rd and remarks: South Rd inalienable by sale, gift or mortgage or in any other way except as follows, that is to say (1) by exchange for other land of at least equal value, such lands taken in exchange being held in fee simple (2) by lease for any term not exceeding 21 years to take effect in possession and without taking any fine, premium or foregift or other benefit in the nature thereof, provided that no such exchange or lease shall be valid unless with the consent of the Governor 293 dosli ref: Crown grant register Taranaki T 17 p 223 grant no: 3596 section 29, block 12 block name:



Cape SD West Coast Settlement (North Island) Act 1880 and West Coast Settlement Reserves

# grantee/s:

index no:

remarks:

date:

acres granted:

native plan no:

. . . .

Act 1881 Te Pokaiheruiwi Ruaroa and Wharawharanui, as tenants in common 35:0:0 20 November 1883 4016 situated on Parihaka Rd

8. CAPE SD OAKURA DISTRICT

294 dosli ref: Crown grant register Taranaki T 16 p 28 grant no: 3151 block name: sub-allotment 17, section 1 Oakura District, Cape SD region: authorising act: New Zealand Settlements Act 1863 & New Zealand Settlement Amendment and Continuance Act 1865 Wi Tamihana te Neke grantee/s: acres granted: 5:0:2 date: 29 June 1866 (effective) and 1 September 1880 (issued) native plan no: ) 3504 index no: remarks: inalienable by sale or by lease for a longer period than 21 years, or by mortgage, except with the consent of the Governor being previously obtained 295 Crown grant register Taranaki T 16 p 22 dosli ref: grant no: 3145 block name: sub-allotment 3 and sub-allotment 4, section 1 region: Oakura District, Cape SD New Zealand Settlements Act 1863 & New authorising act: Zealand Settlement Amendment and Continuance Act 1865 grantee/s: Ropata Ngarongomate 5:0:0 and 1:3:0 acres granted: 29 June 1866 (effective) and 1 September date: 1880 (issued) native plan no: index no: 3498 remarks: situated on Whenuariki River inalienable by sale or by lease for a longer period than 21 years, or by mortgage, except with the consent of the Governor being previously obtained 296 dosli ref: Crown grant register Taranaki T 16 p 25 grant no: 3148 block name: sub-allotment 28, section 1 Oakura District, Cape SD region: New Zealand Settlements Act 1863 & New authorising act: Zealand Settlement Amendment and Continuance Act 1865 grantee/s: Paratene acres granted: 5:0:0 29 June 1866 (effective) and 1 September date: 1880 (issued)

|            |   | 100   |
|------------|---|---|
|            | native plan no:<br>index no:<br>remarks:  | 3501<br>situated on Whenuariki River<br>inalienable by sale or by lease for a<br>longer period than 21 years, or by<br>mortgage, except with the consent of the<br>Governor being previously obtained<br>restrictions removed see No 212 J 94-225 &<br>226  |
| 297        | <pre>dosli ref:<br/>grant no:<br/>block name:<br/>region:<br/>authorising act:<br/>grantee/s:<br/>acres granted:<br/>date:<br/>native plan no:<br/>index no:<br/>remarks:</pre> | Crown grant register Taranaki T 16 p 27<br>3150<br>sub-allotment 16, section 1<br>Oakura District, Cape SD<br>New Zealand Settlements Act 1863 & New<br>Zealand Settlement Amendment and<br>Continuance Act 1865<br>Oriwia Rua<br>5:0:4<br>29 June 1866 (effective) and 1 September<br>1880 (issued)<br>3503<br>inalienable by sale or by lease for a<br>longer period than 21 years, or by |
| ٩          |   | mortgage, except with the consent of the<br>Governor being previously obtained  |
| <b>298</b> | <pre>dosli ref:<br/>grant no:<br/>block name:<br/>region:<br/>authorising act:<br/>grantee/s:<br/>acres granted:<br/>date:<br/>native plan no:</pre>                            | Crown grant register Taranaki T 16 p 24<br>3147<br>sub-allotment 15, section 1<br>Oakura District, Cape SD<br>New Zealand Settlements Act 1863 & New<br>Zealand Settlement Amendment and<br>Continuance Act 1865<br>Peti Rangikaumatua<br>5:0:0<br>29 June 1866 (effective) and 1 September<br>1880 (issued)  |
|            | index no:<br>remarks:   | 3500<br>inalienable by sale or by lease for a<br>longer period than 21 years, or by<br>mortgage, except with the consent of the<br>Governor being previously obtained   |
| 299        | <pre>dosli ref: grant no: block name: region: authorising act:</pre>  | Crown grant register Taranaki T 16 p 26<br>3149<br>sub-allotment 9, section 1<br>Oakura District, Cape SD<br>New Zealand Settlements Act 1863 & New<br>Zealand Settlement Amendment and<br>Continuance Act 1865   |

|                 |   | 107   |
|-----------------|---|---|
|                 | <pre>grantee/s:<br/>acres granted:<br/>date:<br/>native plan no:<br/>index no:<br/>remarks:</pre>   | Wi Kamokamo<br>5:0:4<br>29 June 1866 (effective) and 1 September<br>1880 (issued)<br>3502<br>inalienable by sale or by lease for a<br>longer period than 21 years, or by<br>mortgage, except with the consent of the<br>Governor being previously obtained  |
| 300<br>()<br>() | <pre>dosli ref:<br/>grant no:<br/>block name:<br/>region:<br/>authorising act:<br/>grantee/s:<br/>acres granted:<br/>date:<br/>native plan no:<br/>index no:<br/>remarks:</pre> | Crown grant register Taranaki T 16 p 29<br>3152<br>sub-allotment 25, section 1<br>Oakura District, Cape SD<br>New Zealand Settlements Act 1863 & New<br>Zealand Settlement Amendment and<br>Continuance Act 1865<br>Hone<br>5:0:10<br>29 June 1866 (effective) and 1 September<br>1880 (issued)<br>3505<br>situated on Ahuahu Rd<br>inalienable by sale or by lease for a<br>longer period than 21 years, or by<br>mortgage, except with the consent of the<br>Governor being previously obtained |
| 301             | <pre>dosli ref:<br/>grant no:<br/>block name:<br/>region:<br/>authorising act:<br/>grantee/s:<br/>acres granted:<br/>date:<br/>native plan no:<br/>index no:<br/>remarks:</pre> | Crown grant register Taranaki T 16 p 33<br>3156<br>sub-allotment 24, section 1<br>Oakura District, Cape SD<br>New Zealand Settlements Act 1863 & New<br>Zealand Settlement Amendment and<br>Continuance Act 1865<br>Hoera Nikorima<br>5:0:0<br>29 June 1866 (effective) and 1 September<br>1880 (issued)<br>3509<br>inalienable by sale or by lease for a<br>longer period than 21 years, or by<br>mortgage, except with the consent of the<br>Governor being previously obtained                 |
| 302             | dosli ref:<br>grant no:<br>block name:<br>region:<br>authorising act:   | Crown grant register Taranaki T 16 p 39<br>3162<br>sub-allotment 19, section 1<br>Oakura District, Cape SD<br>New Zealand Settlements Act 1863 & New  |

Zealand Settlement Amendment and Continuance Act 1865 grantee/s: Himiona te Toko acres granted: 5:0:5 date: 29 June 1866 (effective) and 1 September 1880 (issued) native plan no: index no: 3515 remarks: situated on Ahuahu Rd inalienable by sale or by lease for a longer period than 21 years, or by mortgage, except with the consent of the Governor being previously obtained 303 dosli ref: Crown grant register Taranaki T 16 p 32 3155 grant no: block name: sub-allotment 7, section 1 Oakura District, Cape SD region: authorising act: New Zealand Settlements Act 1863 & New Zealand Settlement Amendment and Continuance Act 1865 grantee/s: Rawiri Motutere acres granted: 5:0:0 date: 29 June 1866 (effective) and 1 September 1880 (issued) native plan no: index no: 3508 situated between Weld Rd and Whenuariki remarks: River inalienable by sale or by lease for a longer period than 21 years, or by mortgage, except with the consent of the Governor being previously obtained 304 dosli ref: Crown grant register Taranaki T 16 p 30 grant no: 3153 sub-allotment 26, section 1 block name: Oakura District, Cape SD region: authorising act: New Zealand Settlements Act 1863 & New Zealand Settlement Amendment and Continuance Act 1865 grantee/s: Timoti acres granted: 5:0:6 date: 29 June 1866 (effective) and 1 September 1880 (issued) native plan no: index no: 3506 remarks: situated on Ahuahu Rd inalienable by sale or by lease for a longer period than 21 years, or by mortgage, except with the consent of the Governor being previously obtained



305 dosli ref: Crown grant register Taranaki T 16 p 31 grant no: 3154 block name: sub-allotment 29, section 1 Oakura District, Cape SD region: New Zealand Settlements Act 1863 & New authorising act: Zealand Settlement Amendment and Continuance Act 1865 grantee/s: Perereka acres granted: 5:0:6 date: 29 June 1866 (effective) and 1 September 1880 (issued) native plan no: index no: 3507 remarks: situated on Ahuahu Rd inalienable by sale or by lease for a longer period than 21 years, or by mortgage, except with the consent of the Governor being previously obtained 306 dosli ref: Crown grant register Taranaki T 16 p 23 grant no: 3146 block name: sub-allotment 8, section 1 Oakura District, Cape SD region: New Zealand Settlements Act 1863 & New authorising act: Zealand Settlement Amendment and Continuance Act 1865 grantee/s: Ngapei Ngatata acres granted: 5:0:0 date: 29 June 1866 (effective) and 1 September 1880 (issued) native plan no: index no: 3499 remarks: situated on Whenuariki River inalienable by sale or by lease for a longer period than 21 years, or by mortgage, except with the consent of the Governor being previously obtained 307 dosli ref: Crown grant register Taranaki T 16 p 21 grant no: 3144 block name: sub-allotment 27, section 1 Oakura District, Cape SD region: New Zealand Settlements Act 1863 & New authorising act: Zealand Settlement Amendment and Continuance Act 1865 grantee/s: Karena Wiremu 5:0:0 acres granted: date: 29 June 1866 (effective) and 1 September 1880 (issued) native plan no: index no: 3497 remarks: situated on Weld Rd and Whenuariki River inalienable by sale or by lease for a longer period than 21 years, or by

mortgage, except with the consent of the Governor being previously obtained restrictions removed see Order No 176 308 Crown grant register Taranaki T 16 p 38 dosli ref: grant no: 3161 block name: sub-allotment 18, section 1 Oakura District, Cape SD region: authorising act: New Zealand Settlements Act 1863 & New Zealand Settlement Amendment and Continuance Act 1865 Mirika grantee/s: 5:0:22 acres granted: 29 June 1866 (effective) and 1 September date: 1880 (issued) native plan no: index no: 3514 situated on Ahuahu Rd remarks: inalienable by sale or by lease for a longer period than 21 years, or by mortgage, except with the consent of the Governor being previously obtained 309 dosli ref: Crown grant register Taranaki T 16 p 36 grant no: 3159 block name: sub-allotment 11, section 1 Oakura District, Cape SD region: authorising act: New Zealand Settlements Act 1863 & New Zealand Settlement Amendment and Continuance Act 1865 Hare Purumera grantee/s: 5:0:5 acres granted: date: 29 June 1866 (effective) and 1 September 1880 (issued) native plan no: index no: 3512 situated on Ahuahu Rd remarks: inalienable by sale or by lease for a longer period than 21 years, or by mortgage, except with the consent of the Governor being previously obtained 310 Crown grant register Taranaki T 16 p 16 dosli ref: grant no: 3139 block name: sub-allotment 20, section 1 Oakura District, Cape SD region: New Zealand Settlements Act 1863 & New authorising act: Zealand Settlement Amendment and Continuance Act 1865 grantee/s: Tipene Kokoti 5:0:0 acres granted: date: 29 June 1866 (effective) and 1 September 1880 (issued)

| inalienable by sale or by lease for<br>longer period than 21 years, or by<br>mortgage, except with the consent of<br>Governor being previously obtained   |        |
|---|--------|
| 311 dosli ref:<br>grant no:<br>block name:<br>region:<br>authorising act:<br>Crown grant register Taranaki T 16<br>3158<br>sub-allotment 5, section 1<br>Oakura District, Cape SD<br>New Zealand Settlements Act 1863 &<br>Zealand Settlement Amendment and<br>Continuance Act 1865 | -      |
| grantee/s:<br>acres granted:<br>date:<br>Hori Pipi<br>5:0:0<br>29 June 1866 (effective) and 1 Sept<br>1880 (issued)   | ember  |
| native plan no:<br>index no: 3511<br>remarks: situated next to coast reserve<br>inalienable by sale or by lease for<br>longer period than 21 years, or by<br>mortgage, except with the consent of<br>Governor being previously obtained   |        |
| )   |        |
| <pre>312 dosli ref:<br/>grant no:<br/>block name:<br/>authorising act:</pre> Crown grant register Taranaki T 16<br>3157<br>sub-allotment 10, section 1<br>Oakura District, Cape SD<br>New Zealand Settlements Act 1863 &<br>Zealand Settlement Amendment and                        | -      |
| Continuance Act 1865<br>grantee/s: Keita<br>acres granted: 5:0:6<br>date: 29 June 1866 (effective) and 1 Sept<br>1880 (issued)  | ember  |
| native plan no:<br>index no: 3510<br>remarks: Situated on Ahuahu Rd<br>inalienable by sale or by lease for<br>longer period than 21 years, or by<br>mortgage, except with the consent of<br>Governor being previously obtained<br>restrictions removed see No 218, J                | of the |
| 313dosli ref:<br>grant no:Crown grant register T 16 p 15<br>3138block name:<br>region:<br>authorising act:Sub-allotment 13, section 1<br>Oakura District, Cape SD<br>New Zealand Settlements Act 1863 &<br>Zealand Settlement Amendment and   | New    |

S.

#### Continuance Act 1865 grantee/s: Komene Tupuki acres granted: 6:0:0 date: 29 June 1866 (effective) and 1 September 1880 (issued) native plan no: index no: 3491 remarks: situated between Timaru River and Weld Rd inalienable by sale or by lease for a longer period than 21 years, or by mortgage, except with the consent of the Governor being previously obtained 314 dosli ref: Crown grant register Taranaki T 16 p 19 grant no: 3142 block name: sub-allotment 14, section 1 Oakura District, Cape SD region: .... authorising act: New Zealand Settlements Act 1863 & New Zealand Settlement Amendment and Continuance Act 1865 grantee/s: Patu Makariri acres granted: 5:0:0 29 June 1866 (effective) and 1 September date: 1880 (issued) native plan no: index no: 3495 remarks: situated on Whenuariki River and Weld Rd inalienable by sale or by lease for a longer period than 21 years, or by mortgage, except with the consent of the Governor being previously obtained 315 Crown grant register T 16 p 14 dosli ref: grant no: 3137 block name: sub-allotment 6, section 1 Oakura District, Cape SD region: New Zealand Settlements Act 1863 & New authorising act: Zealand Settlement Amendment and Continuance Act 1865 grantee/s: Porikapa 6:0:0 acres granted: date: 29 June 1866 (effective) and 1 September 1880 (issued) native plan no: index no: 3490 remarks: situated between Weld Rd and Timaru River inalienable by sale or by lease for a longer period than 21 years, or by mortgage, except with the consent of the Governor being previously obtained restrictions removed see No 223, J 94-406

316 dosli ref:

Crown grant register Taranaki T 16 p 20

)

3143 grant no: block name: sub-allotment 23, section 1 Oakura District, Cape SD region: authorising act: New Zealand Settlements Act 1863 & New Zealand Settlement Amendment and Continuance Act 1865 grantee/s: Mere Kapa acres granted: 5:0:0 date: 29 June 1866 (effective) and 1 September 1880 (issued) native plan no: 3496 index no: situated on Weld Rd remarks: inalienable by sale or by lease for a longer period than 21 years, or by mortgage, except with the consent of the Governor being previously obtained restrictions removed see No 213, J 94-225 & 226 Crown grant register Taranaki T 16 p 37 ' 317 dosli ref: grant no: 3160 block name: sub-allotment 12, section 1 Oakura District, Cape SD region: authorising act: New Zealand Settlements Act 1863 & New Zealand Settlement Amendment and Continuance Act 1865 Huria Tauaki grantee/s: 5:0:14 acres granted: 29 June 1866 (effective) and 1 September date: 1866 (issued) native plan no: index no: 3513 remarks: situated on Ahuahu Rd inalienable by sale or by lease for a longer period than 21 years, or by mortgage, except with the consent of the Governor being previously obtained 318 Crown grant register Taranaki T 17 p 137 dosli ref: grant no: 3510 block name: section 34 region: Oakura District, Cape SD New Zealand Settlements Act 1863 and New authorising act: Zealand Settlement Amendment and Continuance Act 1865 grantee/s: Ropata Ngarongomate acres granted: 101:0:0 16 February 1883 (issued) 29 June 1866 date: (effective) native plan no: index no: 3859 situated on Croydon Rd, Plymouth Rd and remarks: Tapuae Stream

inalienable by sale or by lease for a longer period than 21 years, or by mortgage, except with the consent of the Governor being previously obtained

Crown grant register Taranaki T 16 p17

New Zealand Settlements Act 1863 & New

29 June 1866 (effective) and 1 September

inalienable by sale or by lease for a longer period than 21 years, or by

Governor being previously obtained

mortgage, except with the consent of the

319 dosli ref: grant no: block name: region: authorising act:

> grantee/s: acres granted: date:

native plan no: index no: remarks:

dosli ref: grant no: block name: region: authorising act:

grantee/s: acres granted: date:

native plan no: index no: remarks: Crown grant register Taranaki T 16 p 18 3141 sub-allotment 22, section 1 Oakura District, Cape SD New Zealand Settlements Act 1863 & New Zealand Settlement Amendment and Continuance Act 1865 Pia Nopera 5:0:0 29 June 1866 (effective) and 1 September 1880 (issued)

#### 3494

3140

5:0:0

3493

situated on Weld Rd and Timaru River inalienable by sale or by lease for a longer period than 21 years, or by mortgage, except with the consent of the Governor being previously obtained restrictions removed see No 217, J 94-291

sub-allotment 21, section 1 Oakura District, Cape SD

Continuance Act 1865

situated on Timaru River

Amiria Komata

1880 (issued)

Zealand Settlement Amendment and



# <u>CARLYLE SD</u> <u>PATEA DISTRICT</u>

321 Crown grant register Taranaki T 16 p 149 osli ref: 3273 grant no: part section 567 block name: Patea District, Carlyle SD region: New Zealand Settlements Act 1863 & New authorising act: Zealand Settlement Amendment and Continuance Act 1865 grantee/s: Hori Kuatuna 120:0:0 acres granted: date: 12 December 1866 (effective) and 1 March 1881 (issued) native plan no: index no: 3627 situated on Patea River remarks: inalienable by sale or by lease for a longer period than 21 years, or by mortgage, except with the consent of the Governor being previously obtained 322 dosli ref: Crown grant register Taranaki T 16 p 146 grant no: 3270 block name: part section 566 Patea District, Carlyle SD region: authorising act: New Zealand Settlements Act 1863 & New Zealand Settlement Amendment and Continuance Act 1865 Ihaia te Hokoiti grantee/s: acres granted: 120:0:0 date: 12 December 1866 (effective) and 1 March 1881 (issued) native plan no: 3624 index no: remarks: inalienable by sale or by lease for a longer period than 21 years, or by mortgage, except with the consent of the Governor being previously obtained 323 dosli ref: Crown grant register Taranaki T 16 p 147 grant no: 3271 part section 566 block name: Patea District, Carlyle SD region: New Zealand Settlements Act 1863 & New authorising act: Zealand Settlement Amendment and Continuance Act 1865 grantee/s: Nakora te Manukariai 120:0:0 acres granted: date: 12 December 1866 (effective) and 1 March 1881 (issued) native plan no:

3625 index no: remarks: inalienable by sale or by lease for a longer period than 21 years, or by mortgage, except with the consent of the Governor being previously obtained 324 dosli ref: Crown grant register Taranaki T 16 p 144 3268 grant no: block name: section 568 Patea District, Carlyle SD region: authorising act: New Zealand Settlements Act, 1863 & New Zealand Settlement Amendment and Continuance Act 1865 Hori Ruatuna grantee/s: acres granted: 286:0:0, save and except a road 1 chain wide which intersects the area granted date: 12 December 1866 (effective) and 1 March 1881 (issued) native plan no: index no: 3622 remarks: situated on Patea River and next to Otoia Native Reserve inalienable by sale or by lease for a longer period than 21 years, or by mortgage, except with the consent of the Governor being previously obtained 325 dosli ref: Crown grant register Taranaki T 16 p 143 grant no: 3267 block name: section 569 Patea District, Carlyle SD region: New Zealand Settlements Act 1863 & New authorising act: Zealand Settlement Amendment and Continuance Act 1865 grantee/s: Riria Rerekaipuke acres granted: 285:0:0, save and except a public road 1 chain wide which intersects the area granted - 5:0:0 acres date: 12 December 1866 (effective) and 1 March 1881 (issued) native plan no: index no: 3621 remarks: situated next to Otoia Native Reserve inalienable by sale or by lease for a longer period than 21 years, or by mortgage, except with the consent of the Governor being previously obtained 326 dosli ref: Crown grant register Taranaki T 16 p 148 grant no: 3272 block name: part section 567 Patea District, Carlyle SD region: New Zealand Settlements Act 1863 & New authorising act:

Zealand Settlement Amendment and Continuance Act 1865 Riria Rerekaipuke 120:0:0 12 December 1866 (effective) and 1 March 1881 (issued)

grantee/s: acres granted: date:

native plan no: index no: remarks:

3626 situated on Patea River inalienable by sale or by lease for a longer period than 21 years, or by mortgage, except with the consent of the Governor being previously obtained

restrictions removed see No 227

10. HAWERA SD

327 dosli ref: Crown grant register Taranaki T 17 p 219 grant no: 3592 part of Whareroa reserve block name: Hawera SD region: West Coast Settlement (North Island) Act authorising act: 1880 grantee/s: Tama Ohungia and others, as tenants in common - see register acres granted: 4175:0:0, excepting 53:0:0 acres for road 17 October 1883 date: native plan no: 3953 index no: remarks: situated Tangahoe Stream and Tawhiti Stream inalienable by sale, gift or mortgage or in any other way except as follows, that is to say (1) by exchange for other land of at least equal value, such lands taken in exchange being held in fee simple (2) by lease for any term not exceeding 21 years to take effect in possession and without taking any fine, premium or foregift or other benefit in the nature thereof, provided that no such exchange or lease shall be valid unless with the consent of the Governor 328 dosli ref: Crown grant register Taranaki T 17 p 220 grant no: 3593 part of Whareroa reserve block name: Hawera SD region: authorising act: West Coast Settlement (North Island) Act 1880 grantee/s: Rongo Huraimanui and others, as tenants in common - see register 2065:0:0, excepting 18:0:0 acres for road acres granted: date: 17 September 1883 native plan no: 3954 index no: remarks: situated on Tangahoe Stream inalienable by sale, gift or mortgage or in any other way except as follows, that is to say (1) by exchange for other land of at least equal value, such lands taken in exchange being held in fee simple (2) by lease for any term not exceeding 21 years to take effect in possession and without taking any fine, premium or foregift or other benefit in the nature thereof, provided that no such exchange or lease shall be valid unless with the consent of the Governor

HAWERA SD <u>11.</u> PATEA DISTRICT

Crown grant register Taranaki T 17 p 218 329 dosli ref: grant no: 3591 block name: region: authorising act: 1880 grantee/s: acres granted:

date: native plan no: index no: remarks:

part of Whareroa reserve and section 588 Patea District, Hawera SD West Coast Settlement (North Island) Act

Natanahira Ngahina and others, as tenants in common - see register

4317:0:0, excepting 15:0:0 acres for road 17 October 1883

### 3952

situated on Tangahoe Stream and Tawhiti Stream

inalienable by sale, gift or mortgage or in any other way except as follows, that is to say (1) by exchange for other land of at least equal value, such lands taken in exchange being held in fee simple (2) by lease for any term not exceeding 21 years to take effect in possession and without taking any fine, premium or foregift or other benefit in the nature thereof, provided that no such exchange or lease shall be valid unless with the consent of the Governor

## 12. HUIROA SD

330 dosli ref: grant no: block name: region: authorising act:

grantee/s:

acres granted: date: native plan no: index no: remarks: Crown grant register Taranaki T 17 p 225 3598 section 1, block 5 Huiroa SD West Coast Settlement (North Island) Act 1880 and West Coast Settlement Reserves Act 1881 Awakere, Te Waero, Te Toki, Mereana Kawaiki, Wairahui, Whareaitu, Rangiwaiao, Korau and Kuratutetu 205:0:0, excepting 5:0:0 acres for road 20 November 1883

## 4018

situated on Manganui Stream with Tariki Rd running through

inalienable by sale, gift or mortgage or in any other way except as follows, that is to say (1) by exchange for other land of at least equal value, such lands taken in exchange being held in fee simple (2) by lease for any term not exceeding 21 years to take effect in possession and without taking any fine, premium or foregift or other benefit in the nature thereof, provided that no such exchange or lease shall be valid unless with the consent of the Governor

dosli ref: grant no: block name: region: authorising act:

grantee/s:

331

acres granted: date: native plan no: index no: remarks: 3597 section 12, block 6 Huiroa SD West Coast Settlement (North Island) Act 1880 and West Coast Settlement Reserves Act 1881 Awakere, Te Waero, Te Toki, Mereana Kawaiki, Wairahui, Whareaitu, Rangiwaiao, Korau and Kuratutetu 202:1:21, excepting 6:0:33 for road 20 November 1883 4017 situated on Apiti Rd with Suffolk Rd and Tariki Rd running through

Crown grant register Taranaki T 17 p 224

inalienable by sale, gift or mortgage or in any other way except as follows, that is to say (1) by exchange for other land of at least equal value, such lands taken in exchange being held in fee simple (2) by lease for any term not exceeding 21 years to take effect in possession and without taking any fine, premium or foregift or other benefit in the nature thereof, provided that no such exchange or lease shall be valid unless with the consent of the Governor 13. OPAKU\_SD PATEA DISTRICT

#### 332 dosli ref: Crown grant register Taranaki T 16 p 145 grant no: 3269 block name: section 572 Patea District, Opaku SD region: New Zealand Settlements Act 1863 & New authorising act: Zealand Settlement Amendment and Continuance Act 1865 grantee/s: Nikorima Taiaroa acres granted: 280:1:28 date: 12 December 1866 (effective) and 1 March 1881 (issued) native plan no: index no: 3623 remarks: situated next to Otoia Native Reserve inalienable by sale or by lease for a longer period than 21 years, or by mortgage, except with the consent of the Governor being previously obtained 333 dosli ref: Crown grant register Taranaki T 16 p 142 grant no: 2266 block name: section 570 Patea District, Opaku SD region: New Zealand Settlements Act 1863 & New authorising act: Zealand Settlement Amendment and Continuance Act 1865 Ihaia te Hokoiti grantee/s: 280:1:0 acres granted: 12 December 1866 (effective) and 1 March date: 1881 (issued) native plan no: index no: 3620 remarks: situated next to Otoia Native Reserve inalienable by sale or by lease for a longer period than 21 years, or by mortgage, except with the consent of the Governor being previously obtained 334 dosli ref: Crown grant register Taranaki T 16 p 141 grant no: 3265 block name: section 571 Patea District, Opaku SD region: New Zealand Settlements Act 1863 & New authorising act: Zealand Settlement Amendment and Continuance Act 1865 grantee/s: Nakora te Manukariai 280:0:0 acres granted: date: 12 December 1866 (effective) and 1 March 1881 (issued)

# native plan no: index no: remarks:

3619 inalienable by sale or by lease for a longer period than 21 years, or by mortgage, except with the consent of the Governor being previously obtained

# 14. OPUNAKE SD

335 dosli ref: Crown grant register Taranaki T 17 p 246 grant no: 3619 block name: section 78, block 1 Opunake SD region: authorising act: West Coast Settlement (North Island) Act 1880 and West Coast Settlement Reserves Act 1881 grantee/s: Takarakau, Taapu, Kamanuiarangi, Rerewha and Hemi Pua, as tenants in common acres granted: 175:0:0 date: 21 December 1883 native plan no: index no: 4040 situated on Pungaereere Stream and the sea remarks: coast inalienable by sale or by lease for a longer period than 21 years, or by mortgage, except with the consent of the Governor being previously obtained

15. PARITUTU SD HUIRANGI DISTRICT

336 dosli ref: Crown grant register Taranaki T 16 p 103 3227 grant no: section 157 block name: Huirangi District, Paritutu SD region: authorising act: New Zealand Settlements Act 1863 & New Zealand Settlement Amendment and Continuance Act 1865 grantee/s: Taukoi 21:0:0 acres granted: date: 6 March 1876 (effective) and 1 September 1880 (issued) native plan no: index no: 3580 remarks: situated on York Rd 337 dosli ref: Crown grant register Taranaki T 16 181 grant no: 3305 block name: section 87 region: Huirangi District, Paritutu SD authorising act: New Zealand Settlements Act 1863 & New Zealand Settlement Amendment and Continuance Act 1865 grantee/s: Nepetarima 16:3:0 acres granted: date: 1 July 1875 (effective) and 3 July 1881 (issued) native plan no: index no: 3660 remarks: situated on Black Rd

16. PARITUTU SD MANUTAHI TOWN-BELT

remarks:

).

338 dosli ref: Crown grant register Taranaki T 17 p 243 grant no: 3616 block name: sections 1, 2, 3 and 4 region: Manutahi town-belt, Paritutu SD authorising act: West Coast Settlement (North Island) Act 1880 grantee/s: Tamihana and Roera, as tenants in common acres granted: 22:3:12, excepting 1:0:12 acre for road date: 21 December 1883 (issued) and 1 January 1869 (effective) native plan no: index no: 4037 situated on corner of Waingona Stream and remarks: Barton St 339 dosli ref: Crown grant register Taranaki T 17 p 244 grant no: 3617 block name: section 5 Manutahi town-belt, Paritutu SD region: authorising act: West Coast Settlement (North Island) Act 1880 and West Coast Settlement Reserves Act 1881 grantee/s: Karepa Kerei Waero acres granted: 17:3:0 21 December 1883 date: native plan no: index no: 4038

situated on Mangarewa Stream

# 17. PARITUTU SD WAITARA-WEST DISTRICT

340 dosli ref: Crown grant series 102/20 grant no: 4240 block name: portion of section 121, block 3 and portion of section 121, block 3 Waitara-West District, Paritutu SD region: authorising act: New Zealand Settlements Act 1863 and New Zealand Settlement Amendment and Continuance Act 1865 grantee/s: Waiti, Tauhei Rimu, Ponui and Tamati Te Tuki acres granted: 14:2:0 and 29:0:0 date: 4 May 1900 (issued) 10 July 1866 (effective) native plan no: index no: 5509 situated on Waiongona Stream, Richmond Rd remarks: and Kairau Rd 341 dosli ref: Crown grant register Taranaki T 17 p 245 grant no: 3618 block name: section 98 region: Waitara-West District, Paritutu SD West Coast Settlement (North Island) Act. authorising act: 1880 and West Coast Settlement Reserves Act 1881 grantee/s: Wiremu Putu acres granted: 1:3:0 date: 21 December 1883 native plan no: index no: 4039 remarks: situated on corner of railway reserve and Lepper Rd

18. WAITARA SD HUIRANGI DISTRICT

dosli ref: 342 Crown grant register Taranaki T 16 p 57 grant no: block name: section 154 region: Huirangi District, Waitara SD New Zealand Settlements Act 1863 & New authorising act: Zealand Settlement Amendment and Continuance Act 1865 Matau O Whiti grantee/s: 16:3:0 acres granted: date: 29 June 1866 (effective) and 1 September 1880 (issued) native plan no: index no: 3533 remarks: situated on Thorpe Rd inalienable by sale or by lease for a longer period than 21 years, or by mortgage, except with the consent of the Governor being previously obtained 343 dosli ref: Crown grant register Taranaki T 16 p 58 grant no: block name: section 158 Huirangi District, Waitara SD region: authorising act: New Zealand Settlements Act 1863 & New Zealand Settlement Amendment and Continuance Act 1865 Paranihi Tiwhona grantee/s: 9:2:0 acres granted: date: 29 June 1866 (effective) and 1 September 1880 (issued) native plan no: index no: 3534 remarks: situated on York Rd, Roddy Rd and Clarke Rd inalienable by sale or by lease for a longer period than 21 years, or by mortgage, except with the consent of the Governor being previously obtained 344 dosli ref: Crown grant register Taranaki T 16 p 60 grant no: block name: section 174 Huirangi District, Waitara SD region: authorising act: New Zealand Settlements Act 1863 & New Zealand Settlement Amendment and Continuance Act 1865 grantee/s: Hami acres granted: 9:3:0 29 June 1866 (effective) and 1 September date:

| )   | native plan no:<br>index no:<br>remarks: | 1880 (issued)  |
|-----|--|--|
|     |  | 3136<br>situated on Clarke Rd<br>inalienable by sale or by lease for a<br>longer period than 21 years, or by<br>mortgage, except with the consent of the<br>Governor being previously obtained |
| 345 | dosli ref:<br>grant no:                  | Crown grant register Taranaki T 16 p 59  |
|     | block name:                              | section 159  |
|     | region:                                  | Huirangi District, Waitara SD  |
| •   | authorising act:                         | New Zealand Settlements Act 1863 & New<br>Zealand Settlement Amendment and<br>Continuance Act 1865   |
| _)  | grantee/s:                               | Himiona  |
|     | acres granted:                           | 14:0:0   |
|     | date:                                    | 29 June 1866 (effective) and 1 September 1880 (issued)   |
|     | native plan no:                          |  |
|     | index no:                                | 3135   |
|     | remarks:                                 | situated between York and Clarke Rds<br>inalienable by sale or by lease for a<br>longer period than 21 years, or by  |
| )   |  | mortgage, except with the consent of the Governor being previously obtained  |

()

 $\bigcirc$ 

WAITARA SD 19.

# TIKORANGI DISTRICT

346 dosli ref: Crown grant register Taranaki T 17 p 227 3600 grant no: section 38 block name: Tikorangi District, Waitara SD region: authorising act: West Coast Settlement (North Island) Act 1880 and West Coast Settlement Reserves Act 1881 grantee/s: Pita Hongihongi, Timoti Nikorima, Rameka, Pitama, Te Tuiti, Kereopa, Arapata and Paratene Nikorima, in trust for all people of the Ngatirahiri tribe 51:0:0 acres granted: 20 November 1883 date: . . . native plan no: index no: 4020 remarks: situated between Tikorangi Rd and Waiaua Stream inalienable by sale or by lease for a longer period than 21 years, or by mortgage, except with the consent of the Governor being previously obtained 347 dosli ref: Crown grant register Taranaki T 17 p 228 grant no: 3601 block name: section 76 Tikorangi District, Waitara SD region: authorising act: West Coast Settlement (North Island) Act 1880 and West Coast Settlement Reserves Act 1881 grantee/s: Hotene and others, as tenants in common see register 343:2:0, excepting 3:2:0 acres for road acres granted: 20 November 1883 date: native plan no: 4021 index no: remarks: situated on Waitara River and Bertrand Rd inalienable by sale or by lease for a longer period than 21 years, or by mortgage, except with the consent of the

Governor being previously obtained



20. WAITARA SD WAITARA-WEST DISTRICT

348 dosli ref: Crown grant register Taranaki T 16 p 246 grant no: 3370 block name: section 29 Waitara-West District, Waitara SD region: New Zealand Settlements Act 1863 & New authorising act: Zealand Settlement Amendment and Continuance Act 1865 Hori Kokako, Rakera, Hemi Kokako and grantee/s: Tiraha acres granted: 56:2:8, save and except Mamaku Rd 100 links which intersects the area hereby (30:0:0, 10:0:0, 10:0:0 and 4:0:0 acres to each grantee respectively) date: 6 March 1876 (effective) and 1 April 1882 (issued) native plan no: index no: 3726 remarks: situated on corner of Waitara Rd and Railway Reserve inalienable by sale or by lease for a longer period than 21 years, or by mortgage, except with the consent of the Governor being previously obtained 349 dosli ref: Crown grant register Taranaki T 16 p 241 grant no: 3365 section 31 block name: region: Waitara-West District, Waitara SD New Zealand Settlements Act 1863 & New authorising act: Zealand Settlement Amendment and Continuance Act 1865 grantee/s: Paranihi Tukoko, Apangere, Pirihira Karaka, Tini Kaiure and Kahoki Kauire acres granted: 55:2:0 6 March 1876 (effective) and 1 April 1882 date: (issued) native plan no: 3721 index no: remarks: situated on Mamaku Rd inalienable by sale or by lease for a longer period than 21 years, or by mortgage, except with the consent of the Governor being previously obtained

350

dosli ref: grant no: block name: region: Crown grant register Taranaki T 16 p 245 3369 section 40 Waitara-West District, Waitara SD

|            |  | 132   |
|------------|--|---|
|            | <pre>authorising act: grantee/s: acres granted: date:</pre>  | New Zealand Settlements Act 1863 & New<br>Zealand Settlement Amendment and<br>Continuance Act 1865<br>Te Moa, Hematini, Tarihira and Peti Tara<br>43:2:35, save and except Mamaku Rd 100<br>links wide which intersects the area<br>granted (14:3:0, 12:0:0, 8:0:0 and 8:0:0<br>acres to each grantee respectively)<br>6 March 1876 (effective) and 1 April 1882<br>(issued)  |
| $\bigcirc$ | <pre>native plan no:<br/>index no:<br/>remarks:</pre>  | 3725<br>situated on Waitara River<br>inalienable by sale or by lease for a<br>longer period than 21 years, or by<br>mortgage, except with the consent of the<br>Governor being previously obtained  |
| 351        | <pre>dosli ref: grant no: block name: region: authorising act:</pre>   | Crown grant register Taranaki T 17 p 24<br>3398<br>section 36<br>Waitara-West District, Waitara SD<br>New Zealand Settlements Act 1863 and New<br>Zealand Settlement Amendment and<br>Continuance Act 1865  |
|            | <pre>grantee/s: acres granted: date: native plan no: index no: remarks:</pre>  | Tiraha, Harawira Tiwi, Wharepuehu, Mere<br>Potu, Ramari and Ngamarua<br>26:1:2<br>27 July 1882<br>3755<br>situated on Waitara River and Mamaku Rd<br>inalienable by sale or by lease for a<br>longer period than 21 years, or by<br>mortgage, except with the consent of the<br>Governor being previously obtained  |
| 352        | <pre>dosli ref:<br/>grant no:<br/>block name:<br/>region:<br/>authorising act:<br/>grantee/s:<br/>acres granted:<br/>date:</pre> | Crown grant register Taranaki T 16 p 242<br>3366<br>section 41<br>Waitara-West District, Waitara SD<br>New Zealand Settlements Act 1863 & New<br>Zealand Settlement Amendment and<br>Continuance Act 1865<br>Rona, Maraina, Ramari, Hematini Rona,<br>Sarah Brown and Charles Brown<br>49:2:25, save and except Mamaku Rd 100<br>links wide which intersects the area<br>granted - 1:0:11 acre (8:2:14, 8:0:0,<br>8:0:0, 8:0:0, 8:0:0 and 8:0:0 acres to<br>each grantee respectively)<br>6 March 1876 (effective) and 1 April 1882 |
| -          | native plan no:  | (issued)  |

index no: 3722 remarks: situated on Waitara River inalienable by sale or by lease for a longer period than 21 years, or by mortgage, except with the consent of the Governor being previously obtained 353 dosli ref: Crown grant register Taranaki T 16 p 244 grant no: 3368 block name: section 30 Waitara-West District, Waitara SD region: New Zealand Settlements Act 1863 & New authorising act: Zealand Settlement Amendment and Continuance Act 1865 Rawiri Rauponga, Keita Ruataraho, Makareta Puhi, Mere Kehu, Metapere Puhi, Roihi grantee/s: Puhi, Haupane and Rangitake 75:3:0 (30:3:0, 10:0:0, 10:0:0, 5:0:0, acres granted: 5:0:0, 5:0:0, 5:0:0 and 5:0:0 acres to each grantee respectively) date: 6 March 1876 (effective) and 1 April 1882 (issued) native plan no: index no: 3724 remarks: situated on Mamaku Rd, Railway Reserve and Waitara Rd inalienable by sale or by lease for a longer period than 21 years, or by mortgage, except with the consent of the Governor being previously obtained 354 dosli ref: Crown grant register Taranaki T 16 p 240 3364 grant no: block name: section 33 region: Waitara-West District, Waitara SD New Zealand Settlements Act 1863 & New authorising act: Zealand Settlement Amendment and Continuance Act 1865 Teira Manuka, Neta Teira, Pipi Teira, Mere grantee/s: Teira, Karo Teira, Mira Teira and Parete Teira 90:0:37 (30:0:37, 10:0:0, 10:0:0, 10:0:0, acres granted: 10:0:0, 10:0:0 and 10:0:0 acres to each grantee respectively) 6 March 1876 (effective) and 1 April 1882 date: (issued) native plan no: index no: 3720 remarks: situated on Waitara Rd 355 dosli ref: Crown grant register Taranaki T 16 p 239

grant no: block name: 3363 section 34

Waitara-West District, Waitara SD region: New Zealand Settlements Act 1863 & New authorising act: Zealand Settlement Amendment and Continuance Act 1865 Ropoama Rupuha, Hita Mana, Ropoama grantee/s: Manuhiri, Rawiri Kepa, Kepa Rawiri and Mira Teira acres granted: 65:0:34 (20:0:34, 10:0:0, 10:0:0, 5:0:0, 5:0:0 and 15:0:0 acres to each grantee respectively) 6 March 1876 (effective) and 1 April 1882 date: (issued) native plan no: index no: 3719 remarks: inalienable by sale or by lease for a longer period than 21 years, or by mortgage, except with the consent of the Governor being previously obtained 356 dosli ref: Crown grant register Taranaki T 16 p 243 grant no: 3367 section 32 block name: Waitara-West District, Waitara SD region: authorising act: New Zealand Settlements Act 1863 & New Zealand Settlement Amendment and Continuance Act 1865 grantee/s: Honehira, Pani Koraka and Waari Tipene acres granted: 23:0:0 (11:0:0, 5:0:0, 7:0:0 acres to each grantee respectively) 6 March 1876 (effective) and 1 April 1882 date: (issued) native plan no: index no: 3723 remarks: situated between Waitara River and Mamaku Rd inalienable by sale or by lease for a longer period than 21 years, or by mortgage, except with the consent of the Governor being previously obtained 357 dosli ref: Crown grant register Taranaki T 16 p 237 grant no: 3361 block name: section 37 Waitara-West District, Waitara SD region: New Zealand Settlements Act 1863 & New authorising act: Zealand Settlement Amendment and Continuance Act 1865 grantee/s: Hoera, Roka, Apihae, Ihipera, Hariata and Eriwata 58:1:9 acres (18:1:9, 8:0:0, 8:0:0, 8:0:0, acres granted: 8:0:0 and 8:0:0 acres to each grantee respectively) 6 March 1876 (effective) and 1 April 1882 date: (issued)

native plan no: index no: 3717 remarks: situated on Waitara Rd inalienable by sale or by lease for a longer period than 21 years, or by mortgage, except with the consent of the Governor being previously obtained 358 dosli ref: Crown grant register Taranaki T 17 p 23 3397 grant no: block name: section 39 region: Waitara-West District, Waitara SD New Zealand Settlements Act 1863 and New authorising act: Zealand Settlement Amendment and Continuance Act 1865 Wi te Arei, Rakapa Pohe, Mata Ani and Ani grantee/s: Hotene 32:2:14 acres granted: date: 27 July 1882 native plan no: index no: 3754 remarks: situated on Waitara River and Mamaku Rd inalienable by sale or by lease for a longer period than 21 years, or by mortgage, except with the consent of the Governor being previously obtained 359 Crown grant register Taranaki T 16 p 236 dosli ref: grant no: 3360 block name: section 38 Waitara-West District, Waitara SD region: New Zealand Settlements Act 1863 & New authorising act: Zealand Settlement Amendment and Continuance Act 1865 grantee/s: Heriwini, Kararaina, Heni Tunewha, Wiera Tipene, Rawinia and Tapu 59:0:27 (19:0:27, 8:0:0, 8:0:0, 8:0:0, acres granted: 8:0:0 and 8:0:0 acres to each grantee respectively) 6 March 1876 (effective) and 1 April 1882 date: (issued) native plan no: index no: 3716 remarks: situated on Waitara Rd inalienable by sale or by lease for a longer period than 21 years, or by mortgage, except with the consent of the Governor being previously obtained restrictions removed from 27:0:27 acres, L 89-2920 360 dosli ref: Crown grant register Taranaki T 16 p 238

grant no: block name: region: authorising act:

grantee/s:

date:

index no:

remarks:

acres granted:

native plan no:

3362 section 35 Waitara-West District, Waitara SD New Zealand Settlements Act 1863 & New Zealand Settlement Amendment and Continuance Act 1865 Rako, Pokau, Waekanae, Muramura, Heni Tunewa, Wiera and Pepene 40:0:17 (5:0:0, 5:0:0, 5:0:0, 5:0:0, 10:0:17, 5:0:0 and 5:0:0 acres to each grantee respectively) 6 March 1876 (effective) and 1 April 1882 (issued) 3718

inalienable by sale or by lease for a longer period than 21 years, or by mortgage, except with the consent of the Governor being previously obtained

136



ĺ)

# 21. PARITUTU-WAITARA SDs WAITARA-WEST DISTRICT

361 dosli ref: grant no: block name: region:

authorising act:

grantee/s:

acres granted:

date:

native plan no: index no: remarks: 3359 part section 29 Waitara-West District, Paritutu-Waitara SDs

Crown grant register Taranaki T 16 p 235

New Zealand Settlements Act 1863 & New Zealand Settlement Amendment and Continuance Act 1865

Hemi Pataka, Mere Hikatu, Reta Pataka, Roka Pataka, Hariata Kurahakama, Hariata Kurahakama and Makareta Hetimana 78:0:29, save and except a road 100 links wide which intersects the area granted (32:0:0, 10:0:0, 10:0:0, 10:0:0, 5:0:0, 5:0:0 and 5:0:0 acres to each grantee respectively)

6 March 1876 (effective) and 1 April 1882 (issued)

## 3715

situated on Waitara River and Mamaku Rd inalienable by sale or by lease for a longer period than 21 years, or by mortgage, except with the consent of the Governor being previously obtained

#### 22. AHUAHU TOWN

362 dosli ref: Crown grant register Taranaki 16 p 95 grant no: 3219 section 28 block name: Ahuahu town region: authorising act: New Zealand Settlements Act 1863 & New Zealand Settlement Amendment and Continuance Act 1865 grantee/s: Karo te Rapu acres granted: 0:2:0 29 June 1866 (effective) and 1 September date: 1880 (issued) native plan no: index no: 3572 remarks: situated on Arden St inalienable by sale or by lease for a longer period than 21 years, or by mortgage, except with the consent of the Governor being previously obtained 363 dosli ref: Crown grant register Taranaki T 16 p 101 grant no: 3225 section 35 block name: Ahuahu town region: authorising act: New Zealand Settlements Act 1863 & New Zealand Settlement Amendment and Continuance Act 1865 Roha Tapiri grantee/s: acres granted: 0:2:0 date: 29 June 1866 (effective) and 1 September 1880 (issued0 native plan no: index no: 3578 situated on Arden St remarks: inalienable by sale or by lease for a longer period than 21 years, or by mortgage, except with the consent of the Governor being previously obtained 364 dosli ref: Crown grant register Taranaki T 16 p 89 grant no: 3213 block name: section 89 Ahuahu town region: authorising act: New Zealand Settlements Act 1863 & New Zealand Settlement Amendment and Continuance Act 1865 Hara Paoho grantee/s: acres granted: 0:2:0 29 June (effective) and 1 September 1880 date: (issued) native plan no:

| •   |   | 133   |
|-----|---|---|
|     | <pre>index no: remarks:</pre>   | 3566<br>situated on corner of South Rd and Ahuahu<br>St<br>inalienable by sale or by lease for a<br>longer period than 21 years, or by<br>mortgage, except with the consent of the<br>Governor being previously obtained  |
| 365 | <pre>dosli ref:<br/>grant no:<br/>block name:<br/>region:<br/>authorising act:</pre>              | Crown grant register Taranaki T 16 p 102<br>3226<br>section 38<br>Ahuahu town<br>New Zealand Settlements Act 1863 & New<br>Zealand Settlement Amendment and<br>Continuance Act 1865   |
| Ċ   | <pre>grantee/s:<br/>acres granted:<br/>date:<br/>native plan no:<br/>index no:<br/>remarks:</pre> | Metiria Anakoa<br>0:2:0<br>29 June 1866 (effective) and 1 September<br>1880 (issued)<br>3579<br>situated on McKinlay Rd<br>inalienable by sale or by lease for a<br>longer period than 21 years, or by<br>mortgage, except with the consent of the  |
| 9   |   | Governor being previously obtained  |
| 366 | dosli ref:<br>grant no:<br>block name:<br>region:<br>authorising act:                             | Crown grant register Taranaki T 16 p 99<br>3223<br>section 27<br>Ahuahu town<br>New Zealand Settlements Act 1863 & New<br>Zealand Settlement Amendment and  |
|     | <pre>grantee/s:<br/>acres granted:<br/>date:<br/>native plan no:<br/>index no:<br/>remarks:</pre> | Continuance Act 1865<br>Ruta Witingara<br>0:2:0<br>29 June 1866 (effective) and 1 September<br>1880 (issued)<br>3576<br>situated on Arden St<br>inalienable by sale or by lease for a<br>longer period than 21 years, or by<br>mortgage, except with the consent of the<br>Governor being previously obtained |
| 367 | dosli ref:<br>grant no:<br>block name:<br>region:<br>authorising act:                             | Crown grant register Taranaki T 16 p 98<br>3222<br>section 3, section 14<br>Ahuahu town<br>New Zealand Settlements Act 1863 & New<br>Zealand Settlement Amendment and<br>Continuance Act 1865   |

grantee/s: Tiaki te Wera acres granted: 0:2:0 and 0:2:029 June 1866 (effective) and 1 September date: 1880 (issued) native plan no: index no: 3575 remarks: situated on Ahuahu Rd situated on Thompson St inalienable by sale or by lease for a longer period than 21 years, or by mortgage, except with the consent of the Governor being previously obtained 368 dosli ref: Crown grant register Taranaki T 16 p 90 grant no: 3214 block name: sections 97 and 98 Ahuahu town region: New Zealand Settlements Act 1863 & New authorising act: Zealand Settlement Amendment and Continuance Act 1865 grantee/s: Maraea Tipuna acres granted: 1:0:0 date: 29 June 1866 (effective) and 1 September 1880 (issued) native plan no: index no: 3567 remarks: situated on corner of Arden St and South Rd inalienable by sale or by lease for a longer period than 21 years, or by mortgage, except with the consent of the Governor being previously obtained 369 dosli ref: Crown grant register Taranaki T 16 p 96 grant no: 3220 block name: section 34 Ahuahu town region: New Zealand Settlements Act 1863 & New authorising act: Zealand Settlement Amendment and Continuance Act 1865 Mata Moetakainga grantee/s: acres granted: 0:2:0 date: 29 June 1866 (effective) and 1 September 1880 (issued) native plan no: index no: 3573 remarks: situated on Arden St inalienable by sale or by lease for a longer period than 21 years, or by mortgage, except with the consent of the Governor being previously obtained 370 dosli ref: Crown grant register Taranaki T 16 p 91

3215 grant no: block name: section 6 Ahuahu town region: authorising act: New Zealand Settlements Act 1863 & New Zealand Settlement Amendment and Continuance Act 1865 grantee/s: Ropata Ngarongomate acres granted: 0:2:0 29 June 1866 (effective) and 1 September date: 1880 (issued) native plan no: index no: 3568 remarks: situated on corner of King and Ahuahu Sts inalienable by sale or by lease for a longer period than 21 years, or by mortgage, except with the consent of the Governor being previously obtained 371 Crown grant register Taranaki T 16 p 97 dosli ref: 3221 grant no: block name: sections 32 and 33 region: Ahuahu town New Zealand Settlements Act 1863 & New authorising act: Zealand Settlement Amendment and Continuance Act 1865 Keita grantee/s: acres granted: 1:0:0 29 June 1866 (effective) and 1 September date: 1880 (issued) native plan no: index no: 3574 situated on Arden St remarks: inalienable by sale or by lease for a longer period than 21 years, or by mortgage, except with the consent of the Governor being previously obtained Crown grant register Taranaki T 16 p 84 372 dosli ref: grant no: 3208 sections 39 and 40, Ahuahu town and block name: sections 85, 86, 87 and 88 Ahuahu town region: New Zealand Settlements Act 1863 & New authorising act: Zealand Settlement Amendment and Continuance Act 1865 Neha Manihera grantee/s: 1:0:0 and 2:0:0 acres granted: 29 June 1866 (effective) and 1 September date: 1880 (issued) native plan no: index no: 3561 remarks: situated on McKinlay Rd situated on corner of South Rd and Ahuahu St

inalienable by sale or by lease for a longer period than 21 years, or by mortgage, except with the consent of the Governor being previously obtained

Crown grant register Taranaki T 16 p 94

New Zealand Settlements Act 1863 & New

29 June 1866 (effective) and 1 September

situated on corner of Castle and Arden Sts

inalienable by sale or by lease for a longer period than 21 years, or by

Governor being previously obtained

mortgage, except with the consent of the

Crown grant register Taranaki T 16 p 93

Zealand Settlement Amendment and

373 dosli ref: grant no: block name: region: authorising act:

> grantee/s: acres granted: date:

native plan no: index no: remarks:

dosli ref: grant no: block name: region: authorising act:

grantee/s: acres granted: date:

native plan no: index no: remarks:

375

374

dosli ref: grant no: block name: region: authorising act:

grantee/s: acres granted: 3217 section 59 and 60 Ahuahu town New Zealand Settlements Act 1863 & New Zealand Settlement Amendment and Continuance Act 1865 Matiu Wharematangi 1:0:0 29 June 1866 (effective) and 1 September 1880 (issued0

3570 situated on corner of South Rd and Thompson St inalienable by sale or by lease for a longer period than 21 years, or by mortgage, except with the consent of the Governor being previously obtained

Crown grant register Taranaki T 16 p 88 3212 sections 80 and 81 Ahuahu town New Zealand Settlements Act 1863 & New Zealand Settlement Amendment and Continuance Act 1865 Arakira 1:0:0

sections 25 and 26

Continuance Act 1865

Ahuahu town

Ruhira Matakai


1880 (issued)

3218

1:0:0

|            |   | 143   |
|------------|---|---|
| )          | date:   | 29 June 1866 (effective) and 1 September<br>1880 (issued)   |
|            | <pre>native plan no:<br/>index no:<br/>remarks:</pre> | 3565<br>situated on Fryer Rd<br>inalienable by sale or by lease for a<br>longer period than 21 years, or by<br>mortgage, except with the consent of the<br>Governor being previously obtained |
| 376        | dosli ref:<br>grant no:<br>block name:                | Crown grant register Taranaki T 16 p 100<br>3224<br>section 92  |
|            | region:<br>authorising act:                           | Ahuahu town<br>New Zealand Settlements Act 1863 & New<br>Zealand Settlement Amendment and<br>Continuance Act 1865   |
|            | grantee/s:<br>acres granted:<br>date:                 | Waitere te Atu<br>0:2:0<br>29 June 1866 (effective) and 1 September<br>1880 (issued)  |
|            | native plan no:<br>index no:<br>remarks:              | 3577<br>situated on corner of South Rd and<br>Thompson St   |
|            |   | inalienable by sale or by lease for a<br>longer period than 21 years, or by<br>mortgage, except with the consent of the<br>Governor being previously obtained                                 |
| 377        | dosli ref:<br>grant no:<br>block name:                | Crown grant register Taranaki T 16 p 87<br>3211<br>sections 71 and 72   |
| $\bigcirc$ | region:<br>authorising act:                           | Ahuahu town<br>New Zealand Settlements Act 1863 & New<br>Zealand Settlement Amendment and<br>Continuance Act 1865   |
|            | grantee/s:<br>acres granted:<br>date:                 | Mereana Matuarei<br>1:0:0<br>29 June 1866 (effective) and 1 September<br>1880 (issued)  |
|            | native plan no:<br>index no:<br>remarks:              | 3564<br>situated on corner of South Rd and Arden<br>St  |
|            |   | inalienable by sale or by lease for a<br>longer period than 21 years, or by<br>mortgage, except with the consent of the<br>Governor being previously obtained                                 |
| 378        | dosli ref:<br>grant no:<br>block name:                | Crown grant register Taranaki T 16 p 86<br>3210<br>section 49   |

region: Ahuahu town authorising act: New Zealand Settlements Act 1863 & New Zealand Settlement Amendment and Continuance Act 1865 grantee/s: Wi Kamokamo acres granted: 0:2:0 date: 29 June 1866 (effective) and 1 September 1880 (issued) native plan no: index no: 3563 remarks: situated on corner of King and Ahuahu Sts inalienable by sale or by lease for a longer period than 21 years, or by mortgage, except with the consent of the Governor being previously obtained 379 dosli ref: Crown grant register Taranaki T 16 p 85 grant no: 3209 section 94 block name: region: Ahuahu town New Zealand Settlements Act 1863 & New authorising act: Zealand Settlement Amendment and Continuance Act 1865 Peti Ngehe grantee/s: 0:2:0 acres granted: 29 June 1866 (effective) and 1 September date: 1880 (issued) native plan no: index no: 3562 situated on South Rd remarks: inalienable by sale r by lease for a longer period than 21 years, or by mortgage, except with the consent of the Governor being previously obtained 380 Crown grant register Taranaki T 16 p 92 dosli ref: grant no: 3216 sections 83 and 84 block name: Ahuahu town region: New Zealand Settlements Act 1863 & New authorising act: Zealand Settlement Amendment and Continuance Act 1865 grantee/s: Hori Pipi acres granted: 1:0:0 29 June 1866 (effective) and 1 September date: 1880 (issued) native plan no: index no: 3569 remarks: situated on corner of South Rd and Fryer Rd inalienable by sale or by lease for a longer period than 21 years, or by mortgage, except with the consent of the Governor being previously obtained



23. KORU TOWN

381 dosli ref: Crown grant register Taranaki T 16 p 83 grant no: 3207 block name: sections 93, 97 and 101 region: Koru town New Zealand Settlements Act 1863 & New authorising act: Zealand Settlement Amendment and Continuance Act 1865 Hare Purumera grantee/s: 1:2:0 acres granted: date: 29 June 1866 (effective) and 1 September 1880 (issued) native plan no: 3560 index no: situated on corner of Lett St and Heath Rd remarks: inalienable by sale or by lease for a longer period than 21 years, or by mortgage, except with the consent of the Governor being previously obtained 382 dosli ref: Crown grant register Taranaki T 16 p 80 grant no: 3204 block name: sections 44, 48 and 52 Koru town region: authorising act: New Zealand Settlements Act 1863 & New Zealand Settlement Amendment and Continuance Act 1865 grantee/s: Hori Pipi 1:2:0 acres granted: 29 June 1866 (effective) and 1 September date: 1880 (issued) native plan no: index no: 3557 remarks: situated on White St inalienable by sale or by lease for a longer period than 21 years, or by mortgage, except with the consent of the Governor being previously obtained 383 dosli ref: Crown grant register Taranaki T 16 p 81 grant no: 3205 block name: sections 94, 98 and 102 region: Koru town authorising act: New Zealand Settlements Act 1863 & New Zealand Settlement Amendment and Continuance Act 1865 Himiona te Toko grantee/s: 1:2:0 acres granted: date: 29 June 1866 (effective) and 1 September 1880 (issued) native plan no: index no: 3558 remarks: situated on corner of Heath Rd and Koru St

inalienable by sale or by lease for a longer period than 21 years, or by mortgage, except with the consent of the Governor being previously obtained 384 dosli ref: Crown grant register Taranaki T 16 p 78 qrant no: 3202 block name: section 10, section 11, sections 32, 36 and 40 region: Koru town New Zealand Settlements Act 1863 & New authorising act: Zealand Settlement Amendment and Continuance Act 1865 grantee/s: Ropata Ngarongomate acres granted: 0:1:9, 0:3:3 and 1:2:0 date: 29 June 1866 (effective) and 1 September 1880 (issued) native plan no: index no: 3555 remarks: situated on Walsh St situated on White St inalienable by sale or by lease for a longer period than 21 years, or by mortgage, except with the consent of the Governor being previously obtained 385 dosli ref: Crown grant register Taranaki T 16 p 79 grant no: 3203 block name: sections 60, 64 and 68 Koru town region: authorising act: New Zealand Settlements Act 1863 & New Zealand Settlement Amendment and Continuance Act 1865 Wi Kamokamo grantee/s: 1:2:0 acres granted: 29 June 1866 (effective) and 1 September date: 1880 (issued) native plan no: index no: 3556 situated on corner of Moore St and Patten remarks: Rd inalienable by sale or by lease for a longer period than 21 years, or by mortgage, except with the consent of the Governor being previously obtained 386 dosli ref: Crown grant register Taranaki T 16 p 82 grant no: 3206 block name: sections 25 and 29 and section 80 region: Koru town authorising act: New Zealand Settlements Act 1863 & New Zealand Settlement Amendment and

Continuance Act 1865

grantee/s:
acres granted:
date:

native plan no: index no: remarks: Neha Manihera 1:0:0 and 0:2:0 29 June 1866 (effective) and 1 September 1880 (issued)

## 3559-

situated on Lett St situated on Patten Rd inalienable by sale or by lease for a longer period than 21 years, or by mortgage, except with the consent of the Governor being previously obtained

## 24. OAKURA TOWN

387 Crown grant register Taranaki T 16 p 63A dosli\_ref: grant no: 3186 block name: sections 88 and 90, Oakura town, sections 95 and 100 Oakura town region: New Zealand Settlements Act 1863 & New authorising act: Zealand Settlement Amendment and Continuance Act 1865 Ropata Ngarongomate grantee/s: acres granted: 1:0:0 and 1:0:6 date: 29 June 1866 (effective) and 1 September 1880 (issued) native plan no: index no: 3539 remarks: situated on Dixon St situated on corner of McKellar St and Mace Terrace inalienable by sale or by lease for a longer period than 21 years, or by mortgage, except with the consent of the Governor being previously obtained 388 Crown grant register Taranaki T 16 p 71 dosli ref: grant no: 3195 sections 11, 12, 13 and 14, Oakura town block name: and sections 26, 27 and 28 Oakura town region: New Zealand Settlements Act 1863 & New authorising act: Zealand Settlement Amendment and Continuance Act 1865 grantee/s: Tiaki te Wera 2:0:0 and 1:2:0 acres granted: date: 29 June 1866 (effective) and 1 September 1880 (issued) native plan no: index no: 3548 remarks: situated on Wairau Rd situated on Pitcairn Rd inalienable by sale or by lease for a longer period than 21 years, or by mortgage, except with the consent of the Governor being previously obtained 389 Crown grant register Taranaki T 16 p 63 dosli ref: grant no: 3187 block name: section 144, Oakura town and sections 175 and 177 Oakura town region: New Zealand Settlements Act 1863 & New authorising act: Zealand Settlement Amendment and Continuance Act 1865 grantee/s: Ropata Ngarongomate

|  |                         | 100   |
|--|-------------------------|---|
| )  | acres granted:<br>date: | 0:1:26 and 1:0:2<br>29 June 1866 (effective) and 1 September<br>1880 (issued) |
|  | native plan no:         |   |
|  | index no:               | 3540  |
|  | remarks:                | situated on corner of Mace Terrace and  |
|  |                         | South Rd  |
|  |                         | situated on South Rd  |
|  |                         |   |
| 390  | dosli ref:              | Grown grant register Maranaki M 16 n 64                                       |
| 390  | grant no:               | Crown grant register Taranaki T 16 p 64<br>3188                               |
|  | block name:             | sections 54, 55, 56 and 57, Oakura town,                                      |
|  | Dioon name              | sections 134 and 136, Oakura town and section 181                             |
|  | region:                 | Oakura town   |
| $\bigcirc$ .   | authorising act:        | New Zealand Settlements Act 1863 & New Zealand Settlement Amendment and       |
|  | , 2-<br>-               | Continuance Act 1865  |
|  | grantee/s:              | Wi Kamokamo   |
|  | acres granted:          | 2:0:0, 1:0:0 and 0:1:32   |
|  | date:                   | 29 June 1866 (effective) and 1 September 1880 (issued)                        |
|  | native plan no:         | 1000 (ISSued)   |
|  | index no:               | 3541  |
|  | remarks:                | situated between Pitcairn Rd and McFarlane                                    |
|  |                         | St  |
| 2  |                         | situated on corner of McKellar and Dixon<br>Sts                               |
|  |                         | situated on corner of South Rd, Hussey St<br>and Dixon St                     |
|  |                         | inalienable by sale or by lease for a   |
|  |                         | longer period than 21 years, or by  |
|  |                         | mortgage, except with the consent of the                                      |
|  |                         | Governor being previously obtained  |
| and the second sec |                         |   |
|  | ·                       | ······································  |
| 391  | dosli ref:              | Crown grant register Taranaki T 16 p 66                                       |
|  | grant no:               | 3190  |
|  | block name:             | sections 63, 64, 66, 68, 70, 71 and 73  |
|  | region:                 | Oakura town   |
|  | authorising act:        | New Zealand Settlements Act 1863 & New  |
|  |                         | Zealand Settlement Amendment and  |
|  |                         | Continuance Act 1865  |
|  | grantee/s:              | Himiona te Toko<br>3:2:8  |
|  | acres granted:<br>date: |   |
|  | uale:                   | 29 June 1866 (effective) and 1 September 1880 (issued)                        |
|  | native plan no:         | TOON (TEERCA)   |
|  | index no:               | 3543  |
|  | remarks:                | situated on Messenger Terrace, McFarlane                                      |
|  | - Child IND -           | St and Dixon St   |
|  |                         | inalienable by sale or by lease for a   |
|  |                         | longer period than 21 years, or by  |
|  |                         | mortgage, except with the consent of the                                      |
|  |                         | Governor being previously obtained  |
|  |                         |   |

150

392 dosli ref: Crown grant register Taranaki T 16 p 65 grant no: 3189 section 74, Oakura town, sections 116, block name: 118, 120, 121 and 123, Oakura town and section 178 Oakura town region: authorising act: New Zealand Settlements Act 1863 & New Zealand Settlement Amendment and Continuance Act 1865 grantee/s: Hori Pipi acres granted: 0:2:0, 2:2:5 and 0:1:8 date: 29 June 1866 (effective) and 1 September 1880 (issued) native plan no: index no: 3542 ( )remarks: situated on McFarlane St situated on McKellar St, Pitcairn Rd and 127 . . . . . . . . South Rd situated on Hussey St inalienable by sale or by lease for a longer period than 21 years, or by mortgage, except with the consent of the Governor being previously obtained 393 dosli ref: Crown grant register Taranaki T 16 p 69 grant no: 3193 block name: section 36, Oakura town, sections 34, 33, 32, 31, 30 and 29 Oakura town region: New Zealand Settlements Act 1863 & New authorising act: Zealand Settlement Amendment and Continuance Act 1865 grantee/s: Hone Purumera acres granted: 0:2:0 and 3:0:0 date: 29 June 1866 (effective) and 1 September 1880 (issued) native plan no: index no: 3546 remarks: situated on corner of Messenger Terrace and Pitcairn Rd inalienable by sale or by lease for a longer period than 21 years, or by mortgage, except with the consent of the Governor being previously obtained 394 Crown grant register Taranaki T 16 p 70 dosli ref: grant no: 3194 sections 1, 2, 3, 4, 5, 6 and 7 block name: region: Oakura town authorising act: New Zealand Settlements Act 1863 & New Zealand Settlement Amendment and

Continuance Act 1865

152 7 grantee/s: Oriwia Rua 3:2:0 acres granted: 29 June 1866 (effective) and 1 September date: 1880 (issued) native plan no: index no: 3547 remarks: situated on corner of Messenger Terrace and Wairau Rd inalienable by sale or by lease for a longer period than 21 years, or by mortgage, except with the consent of the . Governor being previously obtained 395 dosli ref: Crown grant register Taranaki T 16 p 72 3196 grant no: sections 86 and 87 block name: region: Oakura town authorising act: New Zealand Settlements Act 1863 & New Zealand Settlement Amendment and Continuance Act 1865 grantee/s: Huria Tuaki 0:3:35 acres granted: 29 June 1866 (effective) and 1 September date: 1880 (issued0 native plan no: index no: 3549 remarks: situated on corner of Messenger Terrace and Mace Terrace inalienable by sale or by lease for a longer period than 21 years, or by mortgage, except with the consent of the Governor being previously obtained 396 dosli ref: Crown grant register Taranaki T 17 p 138 grant no: 3511 block name: section 154 region: Oakura town New Zealand Settlements Act 1863 and New authorising act: Zealand Settlement Amendment and Continuance Act 1865 grantee/s: Wi Tamihana te Neke and Te Waitere te Atu acres granted: 3:2:0 date: 16 February 1883 (issued) 29 June 1866 (effective) native plan no: index no: 3861 remarks: situated on Donnelly St inalienable by sale or by lease for a longer period than 21 years, or by mortgage, except with the consent of the Governor being previously obtained

397 dosli ref:

Crown grant register Taranaki T 16 p 68

3192 grant no: sections 105 and 107, 113, 114, 115 block name: Oakura town region: New Zealand Settlements Act 1863 & New authorising act: Zealand Settlement Amendment and Continuance Act 1865 Neha Manihera grantee/s: acres granted: 0:3:31 and 1:2:3 29 June 1866 (effective) and 1 September date: 1880 (issued) native plan no: index no: 3545 remarks: situated on Pitcairn Rd situated on South Rd inalienable by sale or by lease for a longer period than 21 years, or by mortgage, except with the consent of the Governor being previously obtained 398 dosli ref: Crown grant register Taranaki T 16 p 76 grant no: 3200 section 150 and section 161 block name: Oakura town region: New Zealand Settlements Act 1863 & New authorising act: Zealand Settlement Amendment and Continuance Act 1865 Ruhia Matakai grantee/s: 0:2:0 and 0:2:0 acres granted: 29 June 1866 (effective) and 1 September date: 1880 (issued) native plan no: index no: 3553 situated on Wairau Rd remarks: situated on South Rd inalienable by sale or by lease for a ( )longer period than 21 years, or by mortgage, except with the consent of the Governor being previously obtained 399 dosli ref: Crown grant register Taranaki T 16 p 77 grant no: 3201 sections 21 and 22 block name: region: Oakura town New Zealand Settlements Act 1863 & New authorising act: Zealand Settlement Amendment and Continuance Act 1865 Matiu Wharematangi grantee/s: acres granted: 1:0:9 29 June 1866 (effective) and 1 September date: 1880 (issued) native plan no: index no: 3554 remarks: situated on McKellar St inalienable by sale or by lease for a

longer period than 21 years, or by mortgage, except with the consent of the Governor being previously obtained 400 dosli ref: Crown grant register Taranaki T 16 p 75 grant no: 3199 sections 157 and 159 block name: Oakura town reqion: authorising act: New Zealand Settlements Act 1863 & New Zealand Settlement Amendment and Continuance Act 1865 Waitere te Atu grantee/s: acres granted: 1:0:23 date: 29 June 1866 (effective) and 1 September 1880 (issued) native plan no: index no: 3552 remarks: situated on South Rd inalienable by sale or by lease for a longer period than 21 years, or by mortgage, except with the consent of the Governor being previously obtained 401 dosli ref: Crown grant register Taranaki T 16 p 67 grant no: 3191 block name: section 39, Oakura town and section 81 Oakura town region: authorising act: New Zealand Settlements Act 1863 & New Zealand Settlement Amendment and Continuance Act 1865 grantee/s: Heha Manihera acres granted: 0:2:0 and 0:1:27 29 June 1866 (effective) and 1 September date: 1880 (issued) native plan no: index no: 3544 remarks: situated on corner of Messenger Terrace and McFarlane St situated on corner of McKellar St and McFarlane St inalienable by sale or by lease for a longer period than 21 years, or by mortgage, except with the consent of the Governor being previously obtained 402 dosli ref: Crown grant register Taranaki T 16 p 73 grant no: 3197 sections 152 and 153 block name: Oakura town region: authorising act: New Zealand Settlements Act 1863 & New Zealand Settlement Amendment and Continuance Act 1865 grantee/s: Arakira

acres granted: date: 1:0:0 29 June 1866 (effective) and 1 September 1880 (issued)

native plan no: index no: remarks:

3550 situated on corner of Wairau Rd and Donnelly St inalienable by sale or by lease for a longer period than 21 years, or by mortgage, except with the consent of the Governor being previously obtained

Crown grant register Taranaki T 16 p 74

403 dosli ref: grant no: block name: region: authorising act:

> grantee/s: acres granted: date:

native plan no: index no: remarks: New Zealand Settlements Act 1863 & New Zealand Settlement Amendment and Continuance Act 1865 Mirika 1:0:0 29 June 1866 (effective) and 1 September 1880 (issued)

3551 situated on corner of South Rd and Wairau Rd

inalienable by sale or by lease for a longer period than 21 years, or by mortgage, except with the consent of the Governor being previously obtained

sections 145 and 146

3198

Oakura town

## 25. OKATO TOWN

authorising act:

dosli ref:

grant no:

region:

date:

block name:

grantee/s:

index no:

remarks:

acres granted:

native plan no:

404

Crown grant register Taranaki T 16 p 213 3337 sections 63 and 64 Okato town New Zealand Settlements Act 1863 & New Zealand Settlement Amendment and Continuance Act 1865 Tamati Tiraurau 2:0:0 1 April 1882

## 3693

situated on corner of South Rd and Carthew St

inalienable by sale or by lease for a longer period than 21 years, or by mortgage, except with the consent of the Governor being previously obtained

### 26. AHUAHU TOWN-BELT

405 dosli ref: Crown grant register Taranaki T 16 p 42 grant no: 3165 block name: section 16 Ahuahu town-belt region: authorising act: New Zealand Settlements Act 1863 & New Zealand Settlement Amendment and Continuance Act 1865 Hoera Nikorima grantee/s: 8:0:1 acres granted: 29 June 1866 (effective) and 1 September date: 1880 (issued) native plan no: 3518 index no: remarks: situated on Ahuahu Rd inalienable by sale or by lease for a longer period than 21 years, or by mortgage, except with the consent of the Governor being previously obtained 406 Crown grant register Taranki T 16 p 46 dosli ref: grant no: section 17 block name: Ahuahu town-belt region: authorising act: New Zealand Settlements Act 1863 & New Zealand Settlement Amendment and Continuance Act 1865 grantee/s: Hoani acres granted: 8:0:1 29 June 1866 (effective) and 1 September date: 1880 (issued) native plan no: index no: 3522 inalienable by sale or by lease for a remarks: longer period than 21 years, or by mortgage, except with the consent of the Governor being previously obtained restrictions removed L91-189 407 dosli ref: Crown grant register Taranaki T 16 p 43 grant no: 3166 section 19 block name: Ahuahu town-belt region: New Zealand Settlements Act 1863 & New authorising act: Zealand Settlement Amendment and Continuance Act 1865 Perereka grantee/s: 8:0:4 acres granted: date: 29 June 1866 (effective) and 1 September 1880 (issued) native plan no: index no: 3519 remarks: situated on South Rd

inalienable by sale or by lease for a longer period than 21 years, or by mortgage, except with the consent of the Governor being previously obtained

Crown grant register Taranaki T 16 p 56

section 12, Ahuahu town-belt and section

29 June 1866 (effective) and 1 September

inalienable by sale or by lease for a longer period than 21 years, or by

Governor being previously obtained restrictions removed see Order No 171

mortgage, except with the consent of the

Crown grant register Taranaki T 16 p 41

New Zealand Settlements Act 1863 & New

29 June 1866 (effective) and 1 September

Zealand Settlement Amendment and

New Zealand Settlements Act 1863 & New

Zealand Settlement Amendment and

408 dosli ref: grant no: block name:

> region: authorising act:

20

3532

3164

Komene

8:0:2

3517

section 1

Ahuahu town-belt

1880 (issued)

Continuance Act 1865

situated on Ahuahu Rd

Ahuahu town-belt

Rawiri Motutere

1880 (issued)

6:0:8 and 1:3:35

Continuance Act 1865

situated on South Rd

grantee/s: acres granted: date:

native plan no: index no: remarks:

9

dosli ref: grant no: block name: region: authorising act:

grantee/s: acres granted: date:

native plan no: index no: remarks:

410 dosli ref: grant no: block name: region: authorising act: Crown grant register Taranaki T 16 p 55 section 8

inalienable by sale or by lease for a longer period than 21 years, or by

Governor being previously obtained

mortgage, except with the consent of the

Ahuahu town-belt New Zealand Settlements Act 1863 & New Zealand Settlement Amendment and Continuance Act 1865 Wi Tamihana te Neke



grantee/s:

|                         |   | 159   |
|-------------------------|---|---|
|                         | acres granted:<br>date:<br>native plan no:<br>index no:<br>remarks:                               | <pre>8:0:3 29 June 1866 (effective) and 1 September 1880 (issued) 3531 situated on King St inalienable by sale or by lease for a longer period than 21 years, or by mortgage, except with the consent of the Governor being previously obtained</pre>                                     |
| 411                     | dosli ref:<br>grant no:<br>block name:<br>region:<br>authorising act:                             | Crown grant register Taranaki T 16 p 44<br>section 18<br>Ahuahu town-belt<br>New Zealand Settlements Act 1863 & New<br>Zealand Settlement Amendment and   |
| ·.                      | grantee/s:<br>acres granted:<br>date:<br>native plan no:  | Continuance Act 1865<br>Timoti<br>8:1:3<br>29 June 1866 (effective) and 1 September<br>1880 (issued)<br>3520  |
|                         | index no:<br>remarks:   | situated on South Rd<br>inalienable by sale or by lease for a<br>longer period than 21 years, or by<br>mortgage, except with the consent of the<br>Governor being previously obtained<br>restrictions removed L91-189   |
| <b>412</b>              | dosli ref:<br>grant no:<br>block name:<br>region:<br>authorising act:                             | Crown grant register Taranaki T 16 p 40<br>3163<br>section 14<br>Ahuahu town-belt<br>New Zealand Settlements Act 1863 & New<br>Zealand Settlement Amendment and<br>Continuance Act 1865   |
|                         | <pre>grantee/s:<br/>acres granted:<br/>date:<br/>native plan no:<br/>index no:<br/>remarks:</pre> | Heha<br>8:0:1<br>29 June 1866 (effective) and 1 September<br>1880 (issued)<br>3516<br>situated on South Rd and Ahuahu Rd<br>inalienable by sale or by lease for a<br>longer period than 21 years, or by<br>mortgage, except with the consent of the<br>Governor being previously obtained |
| <b>D</b> <sub>413</sub> | dosli ref:<br>grant no:<br>block name:  | Crown grant register Taranaki T 16 p 47<br>section 11   |

Ahuahu town-belt region: authorising act: New Zealand Settlements Act 1863 & New Zealand Settlement Amendment and Continuance Act 1865 grantee/s: Paratene 8:0:5 acres granted: date: 29 June 1866 (effective) and 1 September 1880 (issued) native plan no: index no: 3523 remarks: situated on corner of South Rd and Fryer Rd inalienable by sale or by lease for a longer period than 21 years, or by mortgage, except with the consent of the Governor being previously obtained 414 dosli ref: Crown grant register Taranaki T 16 p 52 grant no: block name: section 10 Ahuahu town-belt region: New Zealand Settlements Act 1863 & New authorising act: Zealand Settlement Amendment and Continuance Act 1865 grantee/s: Porikapa acres granted: 8:0:1 29 June 1866 (effective) and 1 September date: 1880 (issued) native plan no: index no: 3528 remarks: situated on corner of South Rd and McKinlay Rd inalienable by sale or by lease for a longer period than 21 years, or by mortgage, except with the consent of the Governor being previously obtained Crown grant register Taranaki T 16 p 45 415 dosli ref: grant no: block name: section 6 Ahuahu town-belt region: New Zealand Settlements Act 1863 & New authorising act: Zealand Settlement Amendment and Continuance Act 1865 Mere Pakeha grantee/s: acres granted: 8:0:5 date: 29 June 1866 (effective) and 1 September 1866 (issued) native plan no: index no: 3521 situated on Castle St remarks: inalienable by sale or by lease for a longer period than 21 years, or by mortgage, except with the consent of the

Governor being previously obtained restrictions removed see No 214 416 Crown grant register Taranaki T 16 p 50 dosli ref: grant no: block name: section 9, Ahuahu town-belt and section 13 region: Ahuahu town-belt authorising act: New Zealand Settlements Act 1863 & New Zealand Settlement Amendment and Continuance Act 1865 Peti Rangikaumatua grantee/s: acres granted: 4:1:3 and 3:3:32 29 June 1866 (effective) and 1 September date: 1880 (issued) native plan no: 3526 index no: remarks: situated on South Rd inalienable by sale or by lease for a longer period than 21 years, or by mortgage, except with the consent of the Governor being previously obtained 417 dosli ref: Crown grant register Taranaki T 16 p 54 grant no: block name: section 5 Ahuahu town-belt region: New Zealand Settlements Act 1863 & New authorising act: Zealand Settlement Amendment and Continuance Act 1865 Amiria Komata grantee/s: acres granted: 8:0:1 date: 29 June 1866 (effective) and 1 September 1880 (issued) native plan no: index no: 3530 situated on Castle St remarks: inalienable by sale or by lease for a longer period than 21 years, or by mortgage, except with the consent of the Governor being previously obtained 418 dosli ref: Crown grant register Taranaki T 16 p 51 grant no: section 4 block name: Ahuahu town-belt region: New Zealand Settlements Act 1863 & New authorising act: Zealand Settlement Amendment and Continuance Act 1865 Ropata Ngarongomate grantee/s: acres granted: 8:0:1 date: 29 June 1866 (effective) and 1 September 1880 (issued) native plan no:

index no: 3527 remarks: situated on Castle St inalienable by sale or by lease for a longer period than 21 years, or by mortgage, except with the consent of the Governor being previously obtained 419 dosli ref: Crown grant register Taranaki T 16 p 53 grant no: section 15 block name: Ahuahu town-belt region: New Zealand Settlements Act 1863 & New authorising act: Zealand Settlement Amendment and Continuance Act 1865 grantee/s: Tipene Kokoti acres granted: 8:1:1 29 June 1866 (effective) and 1 September date: 1880 (issued) native plan no: index no: 3529 remarks: situated on Ahuahu Rd inalienable by sale or by lease for a longer period than 21 years, or by mortgage, except with the consent of the Governor being previously obtained 420 Crown grant register Taranaki T 16 p 49 dosli ref: grant no: block name: section 7 Ahuahu town-belt region: authorising act: New Zealand Settlements Act 1863 & New Zealand Settlement Amendment and Continuance Act 1865 Pia grantee/s: 8:0:4 acres granted: date: 29 June 1866 (effective) and 1 September 1880 (issued) native plan no: index no: 3525 remarks: situated on King St inalienable by sale or by lease for a longer period than 21 years, or by mortgage, except with the consent of the Governor being previously obtained restrictions removed see Order No 178 421 dosli ref: Crown grant register Taranaki T 16 p 48 grant no: block name: section 2 Ahuahu town-belt region: authorising act: NZ Settlements Act 1863 & NZ Settlement Amendment and Continuance Act 1865 grantee/s: Karena Wiremu

acres granted: date: 8:0:10 29 June 1866 (effective) and 1 September 1880 (issued)

native plan no: index no: remarks:

3524

situated on Ahuahu Rd inalienable by sale or by lease for a longer period than 21 years, or by mortgage, except with the consent of the Governor being previously obtained restrictions removed see Order No 175

## 27. OAKURA TOWN-BELT

422 dosli ref: Crown grant register Taranaki T 16 p 185 grant no: 3309 block name: section 2 Oakura town-belt region: New Zealand Settlements Act 1863 & New authorising act: Zealand Settlement Amendment and Continuance Act 1865 grantee/s: Ropata Ngarongomate, Wi Kamokamo, Hori Pipi and Neha Manihera 8:0:0 (2:0:0, 2:0:0, 2:0:0 and 2:0:0 acres acres granted: to each grantee respectively) date: 29 June 1866 (effective) and 3 July 1881 (issued) native plan no: index no: 3665 remarks: situated on corner of Messenger Terrace and Wairau Rd inalienable by sale or by lease for a longer period than 21 years, or by mortgage, except with the consent of the Governor being previously obtained dosli ref: Crown grant register Taranaki T 16 p 183 423 3307 grant no: section 3 block name: region: Oakura town-belt New Zealand Settlements Act 1863 & New authorising act: Zealand Settlement Amendment and Continuance Act 1865 Oriwia Rua and Metiria grantee/s: 7:0:0 (5:0:0 and 2:0:0 to each grantee acres granted: respectively) date: 29 June 1866 (effective) and 3 July 1881 (issued) native plan no: index no: 3663 remarks: situated on Wairau Rd and South Rd inalienable by sale or by lease for a longer period than 21 years, or by mortgage, except with the consent of the Governor being previously obtained 424 dosli ref: Crown grant register Taranaki T 16 p 186 grant no: 3310 block name: section 7 Oakura town-belt region: New Zealand Settlements Act 1863 & New authorising act: Zealand Settlement Amendment and Continuance Act 1865 grantee/s: Himiona, Teina Rangituke, Mata Moetakainga, Tiaki Te Wera and Keita

|            | acres granted:<br>date:<br>native plan no:<br>index no:<br>remarks: | 20:0:0 (5:0:0, 3:0:0, 2:0:0, 5:0:0 and<br>5:0:0 acres to each grantee respectively)<br>29 June 1866 (effective) and 3 July 1881<br>(issued)<br>3666<br>situated on Oakura River and Donnelly St<br>inalienable by sale or by lease for a<br>longer period than 21 years, or by<br>mortgage, except with the consent of the<br>Governor being previously obtained |
|------------|---|--|
| 425        | dosli ref:<br>grant no:<br>block name:                              | Crown grant register Taranaki T 16 p 184<br>3308<br>section 23   |
| $\bigcirc$ | region:<br>authorising act:   | Oakura town-belt<br>New Zealand Settlements Act 1863 & New<br>Zealand Settlement Amendment and<br>Continuance Act 1865   |
|            | grantee/s:<br>acres granted:  | Mirika, Huria Tauaki and Arakira<br>14:0:38 (5:0:0, 4:2:38 and 4:2:0 to each   |
|            | -   | grantee respectively)  |
|            | date:   | 29 June 1866 (effective) and 3 July 1881 (issued)  |
| ~~~        | native plan no:<br>index no:  | 3664   |
|            | remarks:  | situated on Messenger Terrace<br>inalienable by sale or by lease for a<br>longer period than 21 years, or by<br>mortgage, except with the consent of the<br>Governor being previously obtained   |
| 426        | dosli ref:  | Crown grant register Taranaki T 16 p 187   |
| $\bigcirc$ | grant no:<br>block name:  | 3311<br>section 6  |
|            | region:<br>authorising act:   | Oakura town-belt<br>New Zealand Settlements Act 1863 & New<br>Zealand Settlement Amendment and<br>Continuance Act 1865   |
|            | grantee/s:  | Neta Teira, Mereana Matuarei, Maraea<br>Tipuna and Peti Ngehe  |
|            | acres granted:  | 14:0:0 (5:0:0, 3:0:0, 3:0:0 and 3:0:0<br>acres to each grantee respectively)   |
|            | date:   | 29 June 1866 (effective) and 3 July 1881<br>(issued)   |
|            | <pre>native plan no:<br/>index no:<br/>remarks:</pre>               | 3667<br>situated on corner of Wairau Rd and<br>Donnelly St   |
|            |   | inalienable by sale or by lease for a<br>longer period than 21 years, or by<br>mortgage, except with the consent of the<br>Governor being previously obtained  |

427 Crown grant register Taranaki T 16 p 188. dosli ref: grant no: 3312 block name: section 5 Oakura town-belt region: authorising act: New Zealand Settlements Act 1863 & New Zealand Settlement Amendment and Continuance Act 1865 Roka Tapiri, Ruhia Matakai, Kaaro, Ruta grantee/s: Witingara and Mere Repo 16:1:0 (5:1:0, 5:0:0, 2:0:0, 2:0:0 and acres granted: 2:0:0 acres to each grantee respectively) date: 29 June 1866 (effective) and 3 July 1881 (issued) native plan no: index no: 3662 situated on corner of Wairau Rd and South remarks: Rd and on un-named stream inalienable by sale or by lease for a longer period than 21 years, or by mortgage, except with the consent of the Governor being previously obtained 428 dosli ref: Crown grant register Taranaki T 16 p 62 grant no: 3185 block name: section 9 Oakura town-belt region: New Zealand Settlements Act 1863 & New authorising act: Zealand Settlement Amendment and Continuance Act 1865 grantee/s: Wi Kamokamo acres granted: 3:2:0 29 June 1866 (effective) and 1 September date: 1880 (issued) native plan no: index no: 3538 remarks: situated on South Rd, Hussey St and Oakura River 429 dosli ref: Crown grant register Taranaki T 16 p 61 grant no: block name: section 11 Oakura town-belt region: New Zealand Settlements Act 1863 & New authorising act: Zealand Settlement Amendment and Continuance Act 1865 grantee/s: Ropata Ngarongomate acres granted: 8:3:0 29 June 1866 (effective) and 1 September date: 1880 (issued) native plan no: index no: 3137 remarks: situated on Mace Terrace, Messenger Terrace, South Rd and Oakura River inalienable by sale or by lease for a

longer period than 21 years, or by mortgage, except with the consent of the Governor being previously obtained

Crown grant register Taranaki T 16 p 182

New Zealand Settlements Act 1863 & New

10:0:0 (5:0:0 and 5:0:0 acres to each

29 June 1866 (effective) and 3 July 1881

situated on corner of Wairau Rd and South

mortgage, except with the consent of the

inalienable by sale or by lease for a longer period than 21 years, or by

Governor being previously obtained

Zealand Settlement Amendment and

Hori Pipi and Neha Manihera

430 dosli ref: grant no: block name: region: authorising act:

> grantee/s: acres granted:

date:

native plan no: index no: remarks:

**9**431

dosli ref: grant no: block name: region: authorising act:

grantee/s: acres granted: date: native plan no: index no: remarks: Crown grant register Taranaki T 17 p 44 3418 section 5 and 6 Okato town-belt New Zealand Settlements Act 1863 and New Zealand Settlement Amendment and Continuance Act 1865 Porikapa 32:2:0 27 July 1882

## 3775

3306

section 4

(issued)

3661

Rd

Oakura town-belt

Continuance Act 1865

grantee respectively)

situated on Kaihihi Stream, South Rd and Carthew St inalienable by sale or by lease for a longer period than 21 years, or by mortgage, except with the consent of the Governor being previously obtained

OKATO TOWN-BELT 28. 432 dosli ref: Crown grant register Taranaki T 17 p 7 grant no: 3381 section 3 block name: Okato town-belt region: New Zealand Settlements Act 1863 & New authorising act: Zealand Settlement Amendment and Continuance Act 1865 grantee/s: Porikapa acres granted: 33:0:0 date: 20 May 1882 native plan no: index no: 3737 remarks: situated on Kaihihi River and Cumming St inalienable by sale or by lease for a longer period than 21 years, or by mortgage, except with the consent of the Governor being previously obtained 433 dosli ref: Crown grant register Taranaki T 17 p 8 3382 grant no: sections 7 and 8 block name: region: Okato town-belt NZ Settlements Act 1863 & NZ Settlement authorising act: Amendment and Continuance Act 1865 Tamati Tiraurau grantee/s: 43:3:27 acres granted: date: 20 May 1882 native plan no: index no: 3738 remarks: situated on Carthew St and South Rd inalienable by sale or by lease for a longer period than 21 years, or by mortgage, except with the consent of the Governor being previously obtained 434 dosli ref: Crown grant register Taranaki T 17 p 6 grant no: 3380 block name: section 4 Okato town-belt region: authorising act: NZ Settlements Act 1863 and NZ Settlement Amendment and Continuance Act 1865 grantee/s: Ihaia Kirikumera acres granted: 50:1:37 date: 20 May 1882 native plan no: index no: 3736 remarks: situated on Cumming St inalienable by sale or by lease for a longer period than 21 years, or by mortgage, except with the consent of the Governor being previously obtained



# restrictions removed see No 231

 $\bigcirc$ 

6<u>68</u>

 $\bigcirc$ 

## 4. <u>Analysis of Information</u>

A preliminary analysis of the information has been completed for the purposes of this report. However, for a more comprehensive analysis, further research is required.

The following aspects were investigated:

- a. In which regions were the Crown grants issued? How did these regions relate to the "sites eligible for colonisation" (proclaimed under the NZ Settlements Act 1863)?
- b. In which years were the Crown grants issued? How did this relate to "sites eligible for colonisation" (ie were Crown grants issued in each "site eligible for colonisation" in any one period)?
- c. How do the listing of Crown grants and the Fox/Bell Commission compare? Did each awardee on the schedule actually receive in the form of a Crown grant the acres he/she was awarded from the Compensation Court?

## 4.1 REGIONAL DISTRIBUTION OF CROWN GRANTS

The following is a list of the types of regions in which Crown grants were issued.

The "site eligible for colonisation" (proclaimed under section 3 of the NZ Settlements Act 1863) in which the regional description fell is also given. When the Compensation Court sat and heard claims it adjudicated in terms of the sites set apart for colonisation, that is, Oakura block, Waitara South block, Ngatiawa Coast block and Ngatiruanui Coast block.

|          | <u>Region (Appearing on Grant)</u>      | <u>"Site Eligible for Colonisation"</u> |
|----------|---|---|
| 1.<br>2. | Okato district<br>Patea district        | Oakura block<br>Ngatiruanui coast block |
| 3.       | Waitara district, Raleigh-<br>East town | Ngatiawa coast block                    |
| 4.       | Waitara district, Raleigh-<br>West town | Waitara South block                     |
| 5.       | Waitara-East district                   | Ngatiawa coast block                    |
| 6.       | Waitara-West district                   | Waitara South block                     |
| 7.       | Cape SD, Oakura district                | Oakura block                            |
| 8.       | Carlyle SD, Patea district              | Ngatiruanui coast block                 |
| 9.       | Opaku SD, Patea district                | Ngatiruanui coast block                 |
| 10.      | Paritutu SD, Huirangi<br>district       | Waitara South block                     |
| 11.      | Paritutu SD, Waitara-West               | Waitara South block                     |

| 12.        | district<br>Waitara SD, Waitara-West<br>district  | Waitara South block  |
|------------|---|--|
| 13.        | Paritutu-Waitara SDs,<br>Waitara-West district  | Waitara South block  |
| 15.<br>16. | Ahuahu town/town-belt<br>Koru town/town-belt<br>Oakura town/town-belt<br>Okato town/town-belt | Oakura block<br>Oakura block<br>Oakura block<br>Oakura block |

It appears from this list that Crown grants were issued to Compensation Court awardees in all four proclaimed sites eligible for colonisation.

 $\bigcirc$ 

 $\bigcirc$ 

# 4.2 CHRONOLOGICAL DISTRIBUTION OF CROWN GRANTS

|  | Region  | <u>Year/s Crown</u><br><u>Granted</u>                                | Confiscated Block  |
|--|---|--|--|
| 1.<br>2.<br>3.<br>4.<br>5.<br>6.<br>7. | Okato district<br>Cape SD, Oakura<br>Ahuahu town<br>Koru<br>Oakura town<br>Ahuahu town-belt<br>Oakura town-belt | 1872<br>1880<br>1880<br>1880<br>1880<br>1880<br>1880<br>1881<br>1882 | Oakura block<br>Oakura block<br>Oakura block<br>Oakura block<br>Oakura block<br>Oakura block<br>Oakura block<br>Oakura block<br>Oakura block |
| 8.<br>9.<br>10.                        | Okato town<br>Okato town-belt<br>Cape SD  | 1882<br>1882<br>1883   | Oakura block<br>Oakura block<br>Oakura block   |
| 11.<br>12.                             | Waitara district<br>Waitara-West<br>district  | 1872<br>1872   | Waitara South block<br>Waitara South block   |
| 13.<br>14.                             | Paritutu SD,<br>Huirangi district<br>Waitara SD,  | 1880<br>1881<br>1880   | Waitara South block<br>Waitara South block<br>Waitara South block  |
| 15.                                    | Huirangi district<br>Waitara SD,<br>Waitara-West  | 1882   | Waitara South block  |
| 16.                                    | district<br>Paritutu-Waitara<br>SDs, Waitara-West<br>district   | 1882   | Waitara South block  |
| 17.                                    | Paritutu SD,<br>Waitara-West<br>district  | 1900   | Waitara South block  |
| 18.                                    | Waitara-East<br>district  | 1870<br>1871   | Ngatiawa coast block<br>Ngatiawa coast block   |
| 19.                                    | Waitara district,<br>Raleigh-East town  | 1877<br>1872   | Ngatiawa coast block<br>Ngatiawa coast block   |
| 20.<br>21.                             | Carlyle SD,<br>Patea district<br>Opaku SD,<br>Patea district  | 1881<br>1881   | Ngatiruanui coast<br>block<br>Ngatiruanui coast  |

According to Appendix B No 5 of the Commission's report, no land had been allocated (as of 1880), except for those in

-----

Division V (Claim E in the Ngatiawa coast block - Titirangi to Waitara).<sup>3</sup> From the listing of Crown grants, this does not appear to be entirely true, as there is evidence of Crown grants issued in the Waitara South block in 1872 and Oakura block in 1872. However, the number of these grants is minimal and the majority issued before or as of 1880 were fact in the Waitara-East district region (Ngatiawa Coast block).

It appears that most Crown grants outside the Titirangi-Waitara Division were allocated after the Royal Commission of the Confiscated Lands Inquiry and Maori Prisoners Trials Act, 1879.

## 4.3 IMPLEMENTATION OF INDIVIDUAL CROWN GRANTS - COMPARISON BETWEEN Fox/Bell COMMISSION SCHEDULE AND LISTING OF CROWN GRANTS

A preliminary comparison was made between those awards that were intended to be implemented and those that actually were. This was achieved by using the awards of the Compensation Court, as outlined in the report of the Commission appointed under the Maori Prisoners Trials Act 1879,<sup>4</sup> and the collected Crown grants from the Crown grant registers (see pages \_\_\_\_\_ of this report).

For the purposes of this report, restricted comparisons were made between the intended awards as outlined in the Fox/Bell schedule and the listing of Crown grants. Except where otherwise stated, approximately <u>half</u> the scheduled awards in each division were searched to discover if a Crown grant was issued. For a more conclusive result, a comparison of <u>all</u> the awards may be required.

Comparisons were made in the following divisions:

- 1. Division I Pukearuhe: Waipingao to Titoki
- 2. Division II Titoki to Urenui
- 3. Division III Urenui to Rau o te Huia
- 4. Division V Titirangi to Waitara
- 5. Division VIII Stoney River to Waiweranui
- 6. Division IX Waiweranui to Te Hoe
- 7. Division X Te Hoe to Omuturangi
- 8. Division XI Omuturangi to Kaupokonui
- 9. Division XII Kaupokonui to Waitotara

Comparisons were not made in the following divisions:

- 1. Division IV Rau o te Huia to Titirangi
- 2. Division VI Waitara to Manganui
- 3. Division VII Omata to Stoney River

In these divisions, the awardees and their awarded acres were not given in the Fox/Bell schedule.

#### <u>Division I</u>

 $\left| \right\rangle$ 

This search showed that some Crown grants existed for some of the searched awards in Division I. However, matching the information of the intended grant with the actual grant proved problematic. In all grants found, the acres granted were substantially less than the intended acres. It is also doubtful whether some fell within Division I. Some were allocated in the Waitara-West district (Waitara South block),

<sup>4</sup> RDB Vol 30 pp 11784-11787

#### while Division I falls within the Ngatiawa Coast block.

#### Division II

This search showed that most Crown grants were not issued to the searched awards in Division II. The one that was found fell in the correct region but was a grant for substantially less number of acres.

#### Division III

This search showed that most Crown grants were not issued to the searched awards in Division III. In one grant, it is uncertain whether the grantee is the correct person; the grant showed one name only while the schedule showed two. In the other grant, the acres granted were substantially less than the intended acres and were allocated in the Waitara-West district (Waitara South block), while Division III falls within the Ngatiawa Coast block.

#### <u>Division V</u>

The first 25 awards of a total 251 (representing approximately 10%) were searched in Division V. Out of the 25, 5 grantees were not found. All grants were allocated in the correct region and all acres granted corresponded exactly to the intended awarded acres.

### Division VIII

This search showed slightly less than half the searched awards in Division VIII were Crown granted. The grants were for land in the Okato district/town/townbelt. These regions fall in the Oakura block, while Division VIII falls in the Ngatiruanui Coast block (northern portion). The granted acres varied when compared with the intended acres. Some grants were for considerably less than intended, while one grant was issued for twice the number of acres intended.

#### Division IX

This search showed that approximately half the searched awards in Division IX were awarded. All except one were allocated in the Okato district/town/townbelt (Oakura block), while Division IX falls in the Ngatiruanui Coast block (northern portion). One was even allocated in the Waitara-West district (Waitara South block). Some of the acres granted matched the acres intended, while some were considerably less. One awardee received substantially more than intended by the Compensation Court.

#### <u>Division X</u>

The first 10 awards of a total 94 (representing approximately 10&) were searched in Division X. All 10 awards were granted, although they were allocated in the Okato district, Ahuahu town, Oakura town-belt and Koru town regions (Oakura block), while Division X falls in the Ngatiruanui Coast block (northern portion). No grantee received anywhere near the intended acres.

Division XI

A small number of the searched awards in Division XI received Crown grants for land. However, their grants were for amounts of land substantially less than intended and were located in Ahuahu town (Oakura block) and Waitara-West district (Waitara South block), while Division XI lies within Ngatiruanui Coast block (northern portion).

#### Division XII

The first 15 awards of a total 120 (representing approximately 10%) were searched in Division XII. Of the 15 searched, only one was found. Although in the appropriate region, it was a grant for less acres than intended.

## 5. Issued Arising and Further Research Recommended

From the preliminary comparisons made, the issues appear to be whether:

- 1. A large number of grants were never issued to Maori as compensation for lands confiscated.
- 2. A larger number of grants were implemented in some regions more than others.
- 3. Very few grants were issued before 1880.
- 4. A large number of grants were issued around September 1881 - it appears that the three reports and inquiry of the Fox/Bell Commission precipitated the further issuance of grants. (The Fox/Bell Commission appointed under the Confiscated Lands Inquiry and Maori Prisoners' Trials Act 1879, reported in March, July and August 1880.)
- 5. Those awardees that did receive grants were returned less land than had been promised - in most instances there was a substantial loss in the amount of land granted to that promised.
- 6. It appears that not all who received grants were returned land in the intended region.

These aspects may require further investigation:

- 1. Why were a large number of grants never implemented?
- 2. Why was there such an obvious regional discrepancy in the implementation of the Crown grants?
- 3. In the areas where very few Crown grants were
  - implemented, was there no land available for the return of land?
    - If so, who was the land occupied by?

Had the available land been prioritised for

- settler/military settler use?
- 4. Why did most grantees receive considerably less land than intended?

Was there any compensation for them not receiving the full amount promised by the Compensation Court?

5. Why did some grantees receive land in areas not intended? How did their granted land correlate with their tribal rohe?

## 6. Sources Used and Research Methodology Adopted

The following sources were used to discover all the Crown grants that were issued under the New Zealand Settlements Act 1863 and the New Zealand Settlements Amendment Act 1865:

They were all found at DOSLI, Wellington (Heaphy House). They are the copies of the original registers that are held at Land and Deeds, New Plymouth.

- 1. Series 102/5 Taranaki Crown grants register 1867-1868
- 2. Series 102/6 Taranaki Crown grants register 1868-1868
- 3. Series 102/7 Taranaki Crown grants register 1868-1870
- 4. Series 102/8 Taranaki Crown grants register 1870-1871
- 5. Series 102/9 Taranaki Crown grants register 1871-1872
- 6. Series 102/10 Taranaki Crown grants register 1872-1872
- 7. Series 102/11 Taranaki Crown grants register 1872-1874
- Series 102/12 Taranaki Crown grants register 1874-1877
- 9. Series 102/13 Taranaki Crown grants register 1877-1877
- 10. Series 102/14 Taranaki Crown grants register 1878-1879
- 11. Taranaki 102/15 Taranaki Crown grants register 1879-1880
- 12. Series 102/16 Taranaki Crown grants register 1880-1882
- 13. Series 102/17 Taranaki Crown grants register 1882-1883
- 14. Series 102/18 Taranaki Crown grants register 1883-1884
- 15. Series 102/19 Taranaki Crown grants register 1884-1885

- 16. Series 102/20 Taranaki Crown grants 1863-1885
- 17. Series 114/1 Crown grants, schedule Taranaki 1863-1895
- 18. Series 229/9 West Coast grants 1880-1885

19. Series 403/1

Return to an order of the House of Representatives No 24 of 1875 showing the lands disposed of under the New Zealand Settlements Act 1863 and regulations issued thereunder, also the public reserves made of such lands and the objects for which such reserves were made to 30 June 1875

## 7. Bibliography

Primary Sources:

Unpublished:

DOSLI, Wellington (Heaphy House) Registers of Crown Grants

Published: Waitangi Tribunal Raupatu Document Bank Vol 30

Tribunal Reports:

Ford J, <u>A Report Commissioned by the Waitangi Tribunal on</u> the Decisions and Awards of the Compensation Court in Taranaki 1866-1874, July 1991  $\int \varepsilon$